Schedule 2 Mapping

SC2.1 Map index

Table SC2.1.1 (Map index) lists any zoning and overlay maps applicable to the planning scheme area.

Editor's note—mapping for the Strategic Framework is contained in Part 3 (Strategic framework).

Editor's note—mapping for the Local Government Infrastructure Plan is contained in **Schedule 3 (Local government infrastructure plan mapping and supporting material)**.

Table SC2.1.1 Map index

Map number	Map title	Gazettal date
Zone maps		
ZM-01	Zone Map	16 October 2015
ZM-02	Zone Map	16 October 2015
ZM-03	Zone Map	10 June 2016
ZM-04	Zone Map	16 October 2015
ZM-05	Zone Map	10 June 2016
ZM-06	Zone Map	10 June 2016
ZM-07	Zone Map	16 October 2015
ZM-08	Zone Map	10 June 2016
ZM-09	Zone Map	16 October 2015
ZM-10	Zone Map	16 October 2015
ZM-11	Zone Map	16 October 2015
ZM-12	Zone Map	16 October 2015
ZM-13	Zone Map	10 June 2016
ZM-14	Zone Map	16 October 2015
ZM-15	Zone Map	10 June 2016
ZM-16	Zone Map	16 October 2015
ZM-17	Zone Map	10 June 2016
ZM-18	Zone Map	10 June 2016
ZM-19	Zone Map	10 June 2016
ZM-20	Zone Map	10 June 2016
ZM-21	Zone Map	10 June 2016
ZM-22	Zone Map	10 June 2016
ZM-23	Zone Map	10 June 2016
ZM-24	Zone Map	16 October 2015
ZM-25	Zone Map	10 June 2016
ZM-26	Zone Map	10 June 2016
ZM-27	Zone Map	10 June 2016
ZM-28	Zone Map	16 October 2015
ZM-29	Zone Map	16 October 2015
ZM-30	Zone Map	16 October 2015
ZM-31	Zone Map	16 October 2015
ZM-32	Zone Map	16 October 2015
ZM-33	Zone Map	16 October 2015
Overlay maps		,
OM-ASS-02	Acid Sulfate Soils Overlay Map	16 October 2015
OM-ASS-03	Acid Sulfate Soils Overlay Map	16 October 2015
OM-ASS-05	Acid Sulfate Soils Overlay Map	16 October 2015
OM-ASS-06	Acid Sulfate Soils Overlay Map	16 October 2015
OM-ASS-08	Acid Sulfate Soils Overlay Map	16 October 2015
OM-ASS-09	Acid Sulfate Soils Overlay Map	16 October 2015
OM-ASS-10	Acid Sulfate Soils Overlay Map	16 October 2015
OM-ASS-11	Acid Sulfate Soils Overlay Map	16 October 2015
OM-ASS-12	Acid Sulfate Soils Overlay Map	16 October 2015
OM-ASS-13	Acid Sulfate Soils Overlay Map	16 October 2015
OM-ASS-14	Acid Sulfate Soils Overlay Map	16 October 2015
OM-ASS-15	Acid Sulfate Soils Overlay Map	16 October 2015
OM-ASS-16	Acid Sulfate Soils Overlay Map	16 October 2015
OM-ASS-17	Acid Sulfate Soils Overlay Map	16 October 2015

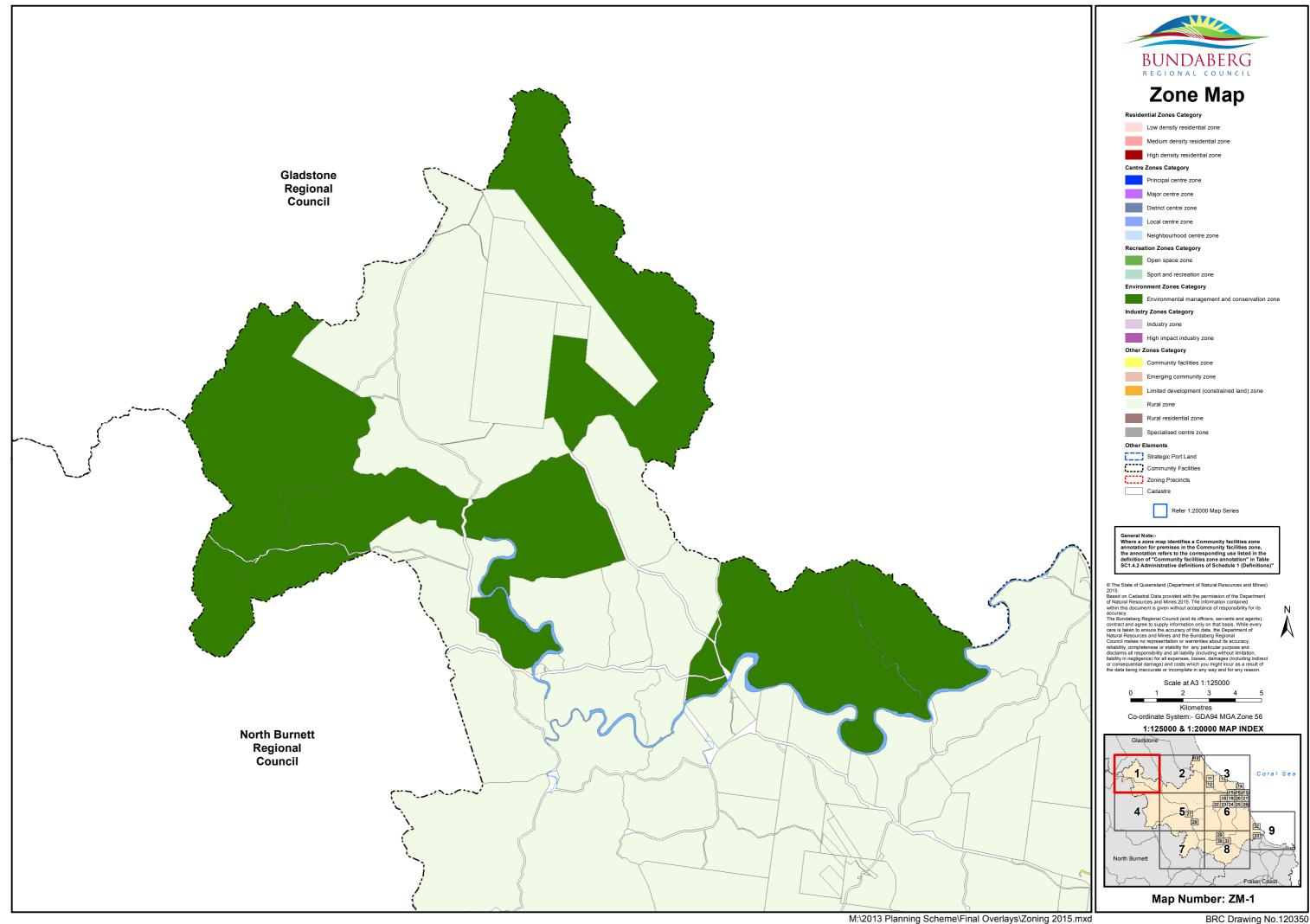
Map number	Map title	Gazettal date
OM-ASS-18	Acid Sulfate Soils Overlay Map	16 October 2015
OM-ASS-19	Acid Sulfate Soils Overlay Map	16 October 2015
OM-ASS-20	Acid Sulfate Soils Overlay Map	16 October 2015
OM-ASS-21	Acid Sulfate Soils Overlay Map	16 October 2015
OM-ASS-22	Acid Sulfate Soils Overlay Map	16 October 2015
OM-ASS-23	Acid Sulfate Soils Overlay Map	16 October 2015
OM-ASS-24	Acid Sulfate Soils Overlay Map	16 October 2015
OM-ASS-25	Acid Sulfate Soils Overlay Map	16 October 2015
OM-ASS-26	Acid Sulfate Soils Overlay Map	16 October 2015
OM-ASS-28	Acid Sulfate Soils Overlay Map	16 October 2015
OM-ASS-32	Acid Sulfate Soils Overlay Map	16 October 2015
OM-ASS-33	Acid Sulfate Soils Overlay Map	16 October 2015
OM-CP-02	Coastal Protection Overlay Map	16 October 2015
OM-CP-03	Coastal Protection Overlay Map	16 October 2015
OM-CP-06	Coastal Protection Overlay Map	16 October 2015
OM-CP-09	Coastal Protection Overlay Map	16 October 2015
OM-CP-10	Coastal Protection Overlay Map	16 October 2015
OM-CP-13	Coastal Protection Overlay Map	16 October 2015
OM-CP-14	Coastal Protection Overlay Map	16 October 2015
OM-CP-16	Coastal Protection Overlay Map	16 October 2015
OM-CP-17	Coastal Protection Overlay Map	16 October 2015
OM-CP-21	Coastal Protection Overlay Map	16 October 2015
OM-CP-26	Coastal Protection Overlay Map	16 October 2015
OM-CP-32	Coastal Protection Overlay Map	16 October 2015
OM-HNC-02	Heritage and Neighbourhood Character Overlay Map	16 October 2015
OM-HNC-03	Heritage and Neighbourhood Character Overlay Map	16 October 2015
OM-HNC-05	Heritage and Neighbourhood Character Overlay Map	16 October 2015
OM-HNC-06	Heritage and Neighbourhood Character Overlay Map	16 October 2015
OM-HNC-07	Heritage and Neighbourhood Character Overlay Map	16 October 2015
OM-HNC-08	Heritage and Neighbourhood Character Overlay Map	16 October 2015
OM-HNC-10	Heritage and Neighbourhood Character Overlay Map	16 October 2015
OM-HNC-12	Heritage and Neighbourhood Character Overlay Map	16 October 2015
OM-HNC-14	Heritage and Neighbourhood Character Overlay Map	16 October 2015
OM-HNC-16	Heritage and Neighbourhood Character Overlay Map	16 October 2015
OM-HNC-17	Heritage and Neighbourhood Character Overlay Map	16 October 2015
OM-HNC-19	Heritage and Neighbourhood Character Overlay Map	16 October 2015
OM-HNC-20	Heritage and Neighbourhood Character Overlay Map	16 October 2015
OM-HNC-21	Heritage and Neighbourhood Character Overlay Map	16 October 2015
OM-HNC-23	Heritage and Neighbourhood Character Overlay Map	16 October 2015
OM-HNC-24	Heritage and Neighbourhood Character Overlay Map	16 October 2015
OM-HNC-26	Heritage and Neighbourhood Character Overlay Map	16 October 2015
OM-HNC-27	Heritage and Neighbourhood Character Overlay Map	16 October 2015
OM-HNC-29	Heritage and Neighbourhood Character Overlay Map	16 October 2015
OM-HNC-30	Heritage and Neighbourhood Character Overlay Map	16 October 2015
OM-HNC-31	Heritage and Neighbourhood Character Overlay Map	16 October 2015
OM-I-02	Infrastructure Overlay Map	16 October 2015
OM-I-03	Infrastructure Overlay Map	16 October 2015
OM-I-04	Infrastructure Overlay Map	16 October 2015
OM-I-05	Infrastructure Overlay Map	16 October 2015
OM-I-06	Infrastructure Overlay Map	16 October 2015
OM-I-07	Infrastructure Overlay Map	16 October 2015
OM-I-08	Infrastructure Overlay Map	16 October 2015
OM-I-09	Infrastructure Overlay Map	16 October 2015
OM-I-11	Infrastructure Overlay Map	16 October 2015
OM-I-12	Infrastructure Overlay Map	16 October 2015
OM-I-13	Infrastructure Overlay Map	16 October 2015
OM-I-14	Infrastructure Overlay Map	16 October 2015
OM-I-15	Infrastructure Overlay Map	16 October 2015
OM-I-16	Infrastructure Overlay Map	16 October 2015
OM-I-17	Infrastructure Overlay Map	16 October 2015
OM-I-18	Infrastructure Overlay Map	16 October 2015
OM-I-19	Infrastructure Overlay Map	16 October 2015
-		*

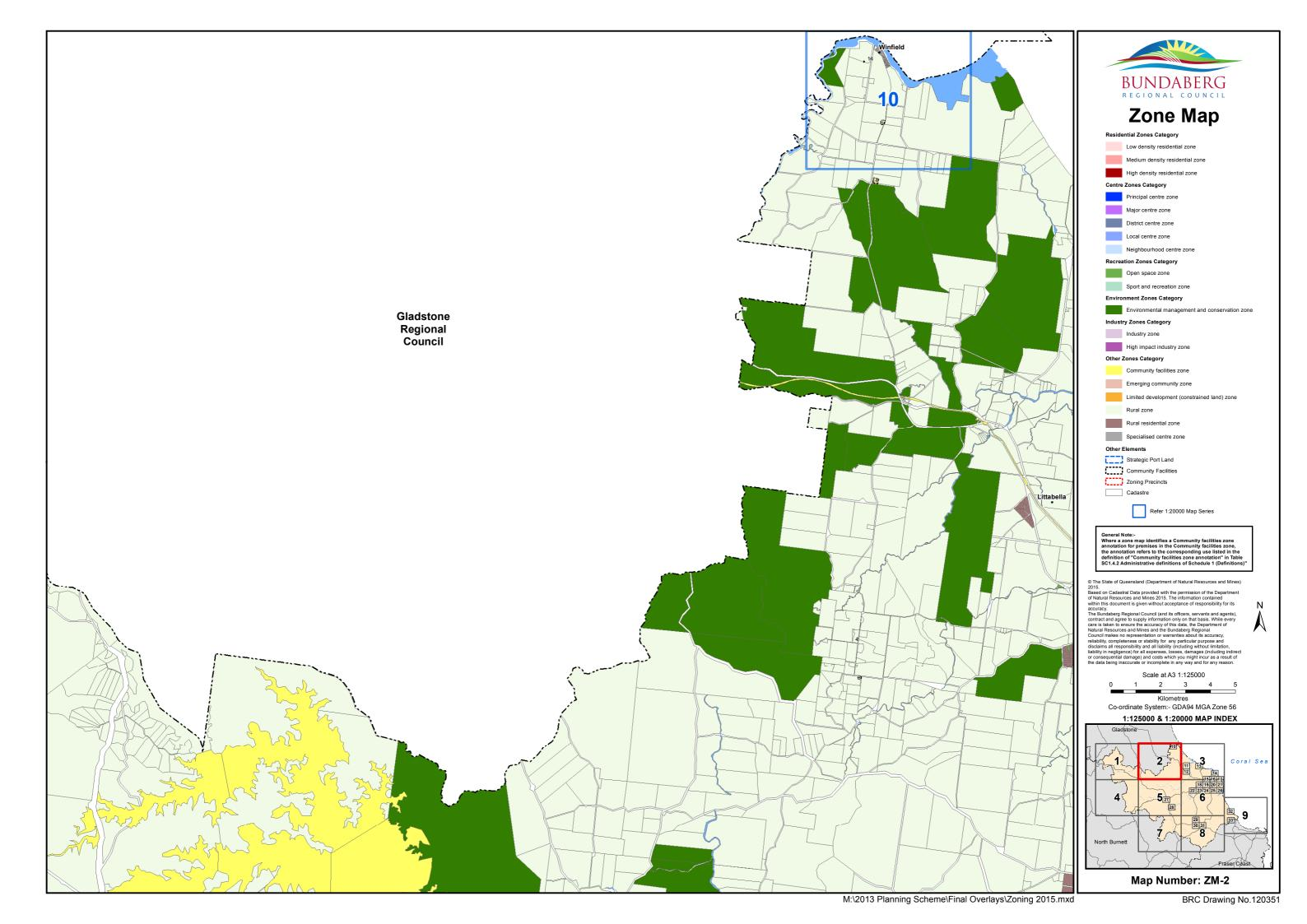
OM-I-20	Map number	Map title	Gazettal date
OMI-1-21		·	
OM-I-22	OM-I-21		
OMH-24 Infrastructure Overlay Map 16 October 2015 OMH-25 Infrastructure Overlay Map 16 October 2015 OMH-26 Infrastructure Overlay Map 16 October 2015 OMH-27 Infrastructure Overlay Map 16 October 2015 OMH-28 Infrastructure Overlay Map 16 October 2015 OMH-29 Infrastructure Overlay Map 16 October 2015 OMH-30 Infrastructure Overlay Map 16 October 2015 OMH-31 Infrastructure Overlay Map 16 October 2015 OMH-30 Infrastructure Overlay Map 16 October 2015 OM-SL-01 Steep Land (Slopes >15%) Overlay map 16 October 2015 OM-SL-01 Steep Land (Slopes >15%) Overlay map 16 October 2015 OM-SL-02 Steep Land (Slopes >15%) Overlay map 16 October 2015 OM-SL-03 Steep Land (Slopes >15%) Overlay map 16 October 2015 OM-SL-04 Steep Land (Slopes >15%) Overlay map 16 October 2015 OM-SL-05 Steep Land (Slopes >15%) Overlay map 16 October 2015 OM-SL-06 Steep Land (Slopes >15%) Overlay map 16 October 2015 OM-SL-07	OM-I-22	Infrastructure Overlay Map	16 October 2015
OM-H-25 Infrastructure Overlay Map 16 October 2015 OM-H-26 Infrastructure Overlay Map 16 October 2015 OM-H-27 Infrastructure Overlay Map 16 October 2015 OM-H-28 Infrastructure Overlay Map 16 October 2015 OM-H-29 Infrastructure Overlay Map 16 October 2015 OM-H-30 Infrastructure Overlay Map 16 October 2015 OM-H-31 Infrastructure Overlay Map 16 October 2015 OM-H-31 Infrastructure Overlay Map 16 October 2015 OM-SL-01 Steep Land (Slopes > 15%) Overlay map 16 October 2015 OM-SL-01 Steep Land (Slopes > 15%) Overlay map 16 October 2015 OM-SL-03 Steep Land (Slopes > 15%) Overlay map 16 October 2015 OM-SL-03 Steep Land (Slopes > 15%) Overlay map 16 October 2015 OM-SL-05 Steep Land (Slopes > 15%) Overlay map 16 October 2015 OM-SL-06 Steep Land (Slopes > 15%) Overlay map 16 October 2015 OM-SL-07 Steep Land (Slopes > 15%) Overlay map 16 October 2015 OM-SL-08 Steep Land (Slopes > 15%) Overlay map 16 October 2015	OM-I-23	Infrastructure Overlay Map	16 October 2015
OM-H-25 Infrastructure Overlay Map 16 October 2015 OM-H-26 Infrastructure Overlay Map 16 October 2015 OM-H-27 Infrastructure Overlay Map 16 October 2015 OM-H-28 Infrastructure Overlay Map 16 October 2015 OM-H-29 Infrastructure Overlay Map 16 October 2015 OM-H-30 Infrastructure Overlay Map 16 October 2015 OM-H-31 Infrastructure Overlay Map 16 October 2015 OM-H-31 Infrastructure Overlay Map 16 October 2015 OM-SL-01 Steep Land (Slopes > 15%) Overlay map 16 October 2015 OM-SL-01 Steep Land (Slopes > 15%) Overlay map 16 October 2015 OM-SL-03 Steep Land (Slopes > 15%) Overlay map 16 October 2015 OM-SL-03 Steep Land (Slopes > 15%) Overlay map 16 October 2015 OM-SL-05 Steep Land (Slopes > 15%) Overlay map 16 October 2015 OM-SL-06 Steep Land (Slopes > 15%) Overlay map 16 October 2015 OM-SL-07 Steep Land (Slopes > 15%) Overlay map 16 October 2015 OM-SL-08 Steep Land (Slopes > 15%) Overlay map 16 October 2015		Infrastructure Overlay Map	16 October 2015
OM-I-27 Infrastructure Overlay Map 16 October 2015 OM-I-28 Infrastructure Overlay Map 16 October 2015 OM-I-29 Infrastructure Overlay Map 16 October 2015 OM-I-30 Infrastructure Overlay Map 16 October 2015 OM-I-31 Infrastructure Overlay Map 16 October 2015 OM-I-33 Infrastructure Overlay Map 16 October 2015 OM-SL-01 Steep Land (Slopes >15%) Overlay map 16 October 2015 OM-SL-02 Steep Land (Slopes >15%) Overlay map 16 October 2015 OM-SL-03 Steep Land (Slopes >15%) Overlay map 16 October 2015 OM-SL-03 Steep Land (Slopes >15%) Overlay map 16 October 2015 OM-SL-05 Steep Land (Slopes >15%) Overlay map 16 October 2015 OM-SL-06 Steep Land (Slopes >15%) Overlay map 16 October 2015 OM-SL-07 Steep Land (Slopes >15%) Overlay map 16 October 2015 OM-SL-08 Steep Land (Slopes >15%) Overlay map 16 October 2015 OM-SL-10 Steep Land (Slopes >15%) Overlay map 16 October 2015 OM-SL-10 Steep Land (Slopes >15%) Overlay map 16 October 2015 <td></td> <td></td> <td>16 October 2015</td>			16 October 2015
OM-I-27 Infrastructure Overlay Map 16 October 2015 OM-I-28 Infrastructure Overlay Map 16 October 2015 OM-I-29 Infrastructure Overlay Map 16 October 2015 OM-I-30 Infrastructure Overlay Map 16 October 2015 OM-I-31 Infrastructure Overlay Map 16 October 2015 OM-I-33 Infrastructure Overlay Map 16 October 2015 OM-SL-01 Steep Land (Slopes >15%) Overlay map 16 October 2015 OM-SL-02 Steep Land (Slopes >15%) Overlay map 16 October 2015 OM-SL-03 Steep Land (Slopes >15%) Overlay map 16 October 2015 OM-SL-03 Steep Land (Slopes >15%) Overlay map 16 October 2015 OM-SL-05 Steep Land (Slopes >15%) Overlay map 16 October 2015 OM-SL-06 Steep Land (Slopes >15%) Overlay map 16 October 2015 OM-SL-07 Steep Land (Slopes >15%) Overlay map 16 October 2015 OM-SL-08 Steep Land (Slopes >15%) Overlay map 16 October 2015 OM-SL-101 Steep Land (Slopes >15%) Overlay map 16 October 2015 OM-SL-103 Steep Land (Slopes >15%) Overlay map 16 October 2015 </td <td>OM-I-26</td> <td></td> <td>16 October 2015</td>	OM-I-26		16 October 2015
OM-I-29 Infrastructure Overlay Map 16 October 2015 OM-I-30 Infrastructure Overlay Map 16 October 2015 OM-I-31 Infrastructure Overlay Map 16 October 2015 OM-I-33 Infrastructure Overlay Map 16 October 2015 OM-SL-01 Steep Land (Slopes >15%) Overlay map 16 October 2015 OM-SL-02 Steep Land (Slopes >15%) Overlay map 16 October 2015 OM-SL-03 Steep Land (Slopes >15%) Overlay map 16 October 2015 OM-SL-04 Steep Land (Slopes >15%) Overlay map 16 October 2015 OM-SL-05 Steep Land (Slopes >15%) Overlay map 16 October 2015 OM-SL-06 Steep Land (Slopes >15%) Overlay map 16 October 2015 OM-SL-07 Steep Land (Slopes >15%) Overlay map 16 October 2015 OM-SL-08 Steep Land (Slopes >15%) Overlay map 16 October 2015 OM-SL-09 Steep Land (Slopes >15%) Overlay map 16 October 2015 OM-SL-10 Steep Land (Slopes >15%) Overlay map 16 October 2015 OM-SL-11 Steep Land (Slopes >15%) Overlay map 16 October 2015 OM-SL-13 Steep Land (Slopes >15%) Overlay map 16 Octo	OM-I-27	Infrastructure Overlay Map	16 October 2015
OM-I-30 Infrastructure Overlay Map 16 October 2015 OM-I-31 Infrastructure Overlay Map 16 October 2015 OM-I-33 Infrastructure Overlay Map 16 October 2015 OM-SL-01 Steep Land (Slopes >15%) Overlay map 16 October 2015 OM-SL-02 Steep Land (Slopes >15%) Overlay map 16 October 2015 OM-SL-03 Steep Land (Slopes >15%) Overlay map 16 October 2015 OM-SL-04 Steep Land (Slopes >15%) Overlay map 16 October 2015 OM-SL-05 Steep Land (Slopes >15%) Overlay map 16 October 2015 OM-SL-06 Steep Land (Slopes >15%) Overlay map 16 October 2015 OM-SL-07 Steep Land (Slopes >15%) Overlay map 16 October 2015 OM-SL-08 Steep Land (Slopes >15%) Overlay map 16 October 2015 OM-SL-09 Steep Land (Slopes >15%) Overlay map 16 October 2015 OM-SL-10 Steep Land (Slopes >15%) Overlay map 16 October 2015 OM-SL-11 Steep Land (Slopes >15%) Overlay map 16 October 2015 OM-SL-12 Steep Land (Slopes >15%) Overlay map 16 October 2015 OM-SL-13 Steep Land (Slopes >15%) Overlay map	OM-I-28	Infrastructure Overlay Map	16 October 2015
OM-I-31 Infrastructure Overlay Map 16 October 2015 OM-I-33 Infrastructure Overlay Map 16 October 2015 OM-SL-01 Steep Land (Slopes >15%) Overlay map 16 October 2015 OM-SL-02 Steep Land (Slopes >15%) Overlay map 16 October 2015 OM-SL-03 Steep Land (Slopes >15%) Overlay map 16 October 2015 OM-SL-04 Steep Land (Slopes >15%) Overlay map 16 October 2015 OM-SL-05 Steep Land (Slopes >15%) Overlay map 16 October 2015 OM-SL-06 Steep Land (Slopes >15%) Overlay map 16 October 2015 OM-SL-07 Steep Land (Slopes >15%) Overlay map 16 October 2015 OM-SL-08 Steep Land (Slopes >15%) Overlay map 16 October 2015 OM-SL-09 Steep Land (Slopes >15%) Overlay map 16 October 2015 OM-SL-10 Steep Land (Slopes >15%) Overlay map 16 October 2015 OM-SL-11 Steep Land (Slopes >15%) Overlay map 16 October 2015 OM-SL-13 Steep Land (Slopes >15%) Overlay map 16 October 2015 OM-SL-14 Steep Land (Slopes >15%) Overlay map 16 October 2015 OM-SL-13 Steep Land (Slopes >15%) Overlay map <td>OM-I-29</td> <td>Infrastructure Overlay Map</td> <td>16 October 2015</td>	OM-I-29	Infrastructure Overlay Map	16 October 2015
OM-I-33 Infrastructure Overlay Map 16 October 2015 OM-SL-01 Steep Land (Slopes > 15%) Overlay map 16 October 2015 OM-SL-02 Steep Land (Slopes > 15%) Overlay map 16 October 2015 OM-SL-03 Steep Land (Slopes > 15%) Overlay map 16 October 2015 OM-SL-04 Steep Land (Slopes > 15%) Overlay map 16 October 2015 OM-SL-05 Steep Land (Slopes > 15%) Overlay map 16 October 2015 OM-SL-06 Steep Land (Slopes > 15%) Overlay map 16 October 2015 OM-SL-07 Steep Land (Slopes > 15%) Overlay map 16 October 2015 OM-SL-08 Steep Land (Slopes > 15%) Overlay map 16 October 2015 OM-SL-09 Steep Land (Slopes > 15%) Overlay map 16 October 2015 OM-SL-10 Steep Land (Slopes > 15%) Overlay map 16 October 2015 OM-SL-11 Steep Land (Slopes > 15%) Overlay map 16 October 2015 OM-SL-12 Steep Land (Slopes > 15%) Overlay map 16 October 2015 OM-SL-13 Steep Land (Slopes > 15%) Overlay map 16 October 2015 OM-SL-14 Steep Land (Slopes > 15%) Overlay map 16 October 2015 OM-SL-13 Steep Land (Sl	OM-I-30	Infrastructure Overlay Map	16 October 2015
OM-SL-01 Steep Land (Slopes > 15%) Overlay map 16 October 2015 OM-SL-02 Steep Land (Slopes > 15%) Overlay map 16 October 2015 OM-SL-03 Steep Land (Slopes > 15%) Overlay map 16 October 2015 OM-SL-04 Steep Land (Slopes > 15%) Overlay map 16 October 2015 OM-SL-05 Steep Land (Slopes > 15%) Overlay map 16 October 2015 OM-SL-06 Steep Land (Slopes > 15%) Overlay map 16 October 2015 OM-SL-07 Steep Land (Slopes > 15%) Overlay map 16 October 2015 OM-SL-08 Steep Land (Slopes > 15%) Overlay map 16 October 2015 OM-SL-09 Steep Land (Slopes > 15%) Overlay map 16 October 2015 OM-SL-10 Steep Land (Slopes > 15%) Overlay map 16 October 2015 OM-SL-11 Steep Land (Slopes > 15%) Overlay map 16 October 2015 OM-SL-13 Steep Land (Slopes > 15%) Overlay map 16 October 2015 OM-SL-14 Steep Land (Slopes > 15%) Overlay map 16 October 2015 OM-SL-13 Steep Land (Slopes > 15%) Overlay map 16 October 2015 OM-SL-14 Steep Land (Slopes > 15%) Overlay map 16 October 2015 OM-SL-15 St	OM-I-31	Infrastructure Overlay Map	16 October 2015
OM-SL-01 Steep Land (Slopes > 15%) Overlay map 16 October 2015 OM-SL-02 Steep Land (Slopes > 15%) Overlay map 16 October 2015 OM-SL-03 Steep Land (Slopes > 15%) Overlay map 16 October 2015 OM-SL-04 Steep Land (Slopes > 15%) Overlay map 16 October 2015 OM-SL-05 Steep Land (Slopes > 15%) Overlay map 16 October 2015 OM-SL-06 Steep Land (Slopes > 15%) Overlay map 16 October 2015 OM-SL-07 Steep Land (Slopes > 15%) Overlay map 16 October 2015 OM-SL-08 Steep Land (Slopes > 15%) Overlay map 16 October 2015 OM-SL-09 Steep Land (Slopes > 15%) Overlay map 16 October 2015 OM-SL-10 Steep Land (Slopes > 15%) Overlay map 16 October 2015 OM-SL-11 Steep Land (Slopes > 15%) Overlay map 16 October 2015 OM-SL-11 Steep Land (Slopes > 15%) Overlay map 16 October 2015 OM-SL-13 Steep Land (Slopes > 15%) Overlay map 16 October 2015 OM-SL-14 Steep Land (Slopes > 15%) Overlay map 16 October 2015 OM-SL-13 Steep Land (Slopes > 15%) Overlay map 16 October 2015 OM-SL-16 St	OM-I-33	Infrastructure Overlay Map	16 October 2015
OM-SL-02 Steep Land (Slopes >15%) Overlay map 16 October 2015 OM-SL-03 Steep Land (Slopes >15%) Overlay map 16 October 2015 OM-SL-04 Steep Land (Slopes >15%) Overlay map 16 October 2015 OM-SL-05 Steep Land (Slopes >15%) Overlay map 16 October 2015 OM-SL-06 Steep Land (Slopes >15%) Overlay map 16 October 2015 OM-SL-07 Steep Land (Slopes >15%) Overlay map 16 October 2015 OM-SL-08 Steep Land (Slopes >15%) Overlay map 16 October 2015 OM-SL-09 Steep Land (Slopes >15%) Overlay map 16 October 2015 OM-SL-10 Steep Land (Slopes >15%) Overlay map 16 October 2015 OM-SL-11 Steep Land (Slopes >15%) Overlay map 16 October 2015 OM-SL-12 Steep Land (Slopes >15%) Overlay map 16 October 2015 OM-SL-13 Steep Land (Slopes >15%) Overlay map 16 October 2015 OM-SL-14 Steep Land (Slopes >15%) Overlay map 16 October 2015 OM-SL-13 Steep Land (Slopes >15%) Overlay map 16 October 2015 OM-SL-16 Steep Land (Slopes >15%) Overlay map 16 October 2015 OM-SL-17 Steep Land (Slope	OM-SL-01		16 October 2015
OM-SL-04 Steep Land (Slopes >15%) Overlay map 16 October 2015 OM-SL-05 Steep Land (Slopes >15%) Overlay map 16 October 2015 OM-SL-06 Steep Land (Slopes >15%) Overlay map 16 October 2015 OM-SL-07 Steep Land (Slopes >15%) Overlay map 16 October 2015 OM-SL-08 Steep Land (Slopes >15%) Overlay map 16 October 2015 OM-SL-09 Steep Land (Slopes >15%) Overlay map 16 October 2015 OM-SL-10 Steep Land (Slopes >15%) Overlay map 16 October 2015 OM-SL-11 Steep Land (Slopes >15%) Overlay map 16 October 2015 OM-SL-13 Steep Land (Slopes >15%) Overlay map 16 October 2015 OM-SL-14 Steep Land (Slopes >15%) Overlay map 16 October 2015 OM-SL-13 Steep Land (Slopes >15%) Overlay map 16 October 2015 OM-SL-14 Steep Land (Slopes >15%) Overlay map 16 October 2015 OM-SL-15 Steep Land (Slopes >15%) Overlay map 16 October 2015 OM-SL-16 Steep Land (Slopes >15%) Overlay map 16 October 2015 OM-SL-17 Steep Land (Slopes >15%) Overlay map 16 October 2015 OM-SL-18 Steep Land (Slope	OM-SL-02		16 October 2015
OM-SL-04 Steep Land (Slopes >15%) Overlay map 16 October 2015 OM-SL-05 Steep Land (Slopes >15%) Overlay map 16 October 2015 OM-SL-06 Steep Land (Slopes >15%) Overlay map 16 October 2015 OM-SL-07 Steep Land (Slopes >15%) Overlay map 16 October 2015 OM-SL-08 Steep Land (Slopes >15%) Overlay map 16 October 2015 OM-SL-09 Steep Land (Slopes >15%) Overlay map 16 October 2015 OM-SL-10 Steep Land (Slopes >15%) Overlay map 16 October 2015 OM-SL-11 Steep Land (Slopes >15%) Overlay map 16 October 2015 OM-SL-13 Steep Land (Slopes >15%) Overlay map 16 October 2015 OM-SL-14 Steep Land (Slopes >15%) Overlay map 16 October 2015 OM-SL-13 Steep Land (Slopes >15%) Overlay map 16 October 2015 OM-SL-14 Steep Land (Slopes >15%) Overlay map 16 October 2015 OM-SL-15 Steep Land (Slopes >15%) Overlay map 16 October 2015 OM-SL-16 Steep Land (Slopes >15%) Overlay map 16 October 2015 OM-SL-17 Steep Land (Slopes >15%) Overlay map 16 October 2015 OM-SL-18 Steep Land (Slope	OM-SL-03	Steep Land (Slopes >15%) Overlay map	16 October 2015
OM-SL-05 Steep Land (Slopes >15%) Overlay map 16 October 2015 OM-SL-06 Steep Land (Slopes >15%) Overlay map 16 October 2015 OM-SL-07 Steep Land (Slopes >15%) Overlay map 16 October 2015 OM-SL-08 Steep Land (Slopes >15%) Overlay map 16 October 2015 OM-SL-09 Steep Land (Slopes >15%) Overlay map 16 October 2015 OM-SL-10 Steep Land (Slopes >15%) Overlay map 16 October 2015 OM-SL-11 Steep Land (Slopes >15%) Overlay map 16 October 2015 OM-SL-12 Steep Land (Slopes >15%) Overlay map 16 October 2015 OM-SL-13 Steep Land (Slopes >15%) Overlay map 16 October 2015 OM-SL-14 Steep Land (Slopes >15%) Overlay map 16 October 2015 OM-SL-15 Steep Land (Slopes >15%) Overlay map 16 October 2015 OM-SL-16 Steep Land (Slopes >15%) Overlay map 16 October 2015 OM-SL-17 Steep Land (Slopes >15%) Overlay map 16 October 2015 OM-SL-18 Steep Land (Slopes >15%) Overlay map 16 October 2015 OM-SL-21 Steep Land (Slopes >15%) Overlay map 16 October 2015 OM-SL-23 Steep Land (Slope			
OM-SL-06 Steep Land (Slopes >15%) Overlay map 16 October 2015 OM-SL-07 Steep Land (Slopes >15%) Overlay map 16 October 2015 OM-SL-08 Steep Land (Slopes >15%) Overlay map 16 October 2015 OM-SL-09 Steep Land (Slopes >15%) Overlay map 16 October 2015 OM-SL-10 Steep Land (Slopes >15%) Overlay map 16 October 2015 OM-SL-11 Steep Land (Slopes >15%) Overlay map 16 October 2015 OM-SL-12 Steep Land (Slopes >15%) Overlay map 16 October 2015 OM-SL-13 Steep Land (Slopes >15%) Overlay map 16 October 2015 OM-SL-14 Steep Land (Slopes >15%) Overlay map 16 October 2015 OM-SL-15 Steep Land (Slopes >15%) Overlay map 16 October 2015 OM-SL-16 Steep Land (Slopes >15%) Overlay map 16 October 2015 OM-SL-17 Steep Land (Slopes >15%) Overlay map 16 October 2015 OM-SL-18 Steep Land (Slopes >15%) Overlay map 16 October 2015 OM-SL-21 Steep Land (Slopes >15%) Overlay map 16 October 2015 OM-SL-29 Steep Land (Slopes >15%) Overlay map 16 October 2015 OM-SL-21 Steep Land (Slope	OM-SL-05		16 October 2015
OM-SL-07 Steep Land (Slopes >15%) Overlay map 16 October 2015 OM-SL-08 Steep Land (Slopes >15%) Overlay map 16 October 2015 OM-SL-09 Steep Land (Slopes >15%) Overlay map 16 October 2015 OM-SL-10 Steep Land (Slopes >15%) Overlay map 16 October 2015 OM-SL-11 Steep Land (Slopes >15%) Overlay map 16 October 2015 OM-SL-12 Steep Land (Slopes >15%) Overlay map 16 October 2015 OM-SL-13 Steep Land (Slopes >15%) Overlay map 16 October 2015 OM-SL-14 Steep Land (Slopes >15%) Overlay map 16 October 2015 OM-SL-15 Steep Land (Slopes >15%) Overlay map 16 October 2015 OM-SL-16 Steep Land (Slopes >15%) Overlay map 16 October 2015 OM-SL-17 Steep Land (Slopes >15%) Overlay map 16 October 2015 OM-SL-18 Steep Land (Slopes >15%) Overlay map 16 October 2015 OM-SL-19 Steep Land (Slopes >15%) Overlay map 16 October 2015 OM-SL-20 Steep Land (Slopes >15%) Overlay map 16 October 2015 OM-SL-21 Steep Land (Slopes >15%) Overlay map 16 October 2015 OM-SL-21 Steep Land (Slope			16 October 2015
OM-SL-08 Steep Land (Slopes >15%) Overlay map 16 October 2015 OM-SL-09 Steep Land (Slopes >15%) Overlay map 16 October 2015 OM-SL-10 Steep Land (Slopes >15%) Overlay map 16 October 2015 OM-SL-11 Steep Land (Slopes >15%) Overlay map 16 October 2015 OM-SL-12 Steep Land (Slopes >15%) Overlay map 16 October 2015 OM-SL-13 Steep Land (Slopes >15%) Overlay map 16 October 2015 OM-SL-14 Steep Land (Slopes >15%) Overlay map 16 October 2015 OM-SL-15 Steep Land (Slopes >15%) Overlay map 16 October 2015 OM-SL-16 Steep Land (Slopes >15%) Overlay map 16 October 2015 OM-SL-17 Steep Land (Slopes >15%) Overlay map 16 October 2015 OM-SL-18 Steep Land (Slopes >15%) Overlay map 16 October 2015 OM-SL-19 Steep Land (Slopes >15%) Overlay map 16 October 2015 OM-SL-21 Steep Land (Slopes >15%) Overlay map 16 October 2015 OM-SL-20 Steep Land (Slopes >15%) Overlay map 16 October 2015 OM-SL-21 Steep Land (Slopes >15%) Overlay map 16 October 2015 OM-SL-23 Steep Land (Slope			
OM-SL-09 Steep Land (Slopes >15%) Overlay map 16 October 2015 OM-SL-10 Steep Land (Slopes >15%) Overlay map 16 October 2015 OM-SL-11 Steep Land (Slopes >15%) Overlay map 16 October 2015 OM-SL-12 Steep Land (Slopes >15%) Overlay map 16 October 2015 OM-SL-13 Steep Land (Slopes >15%) Overlay map 16 October 2015 OM-SL-14 Steep Land (Slopes >15%) Overlay map 16 October 2015 OM-SL-15 Steep Land (Slopes >15%) Overlay map 16 October 2015 OM-SL-16 Steep Land (Slopes >15%) Overlay map 16 October 2015 OM-SL-17 Steep Land (Slopes >15%) Overlay map 16 October 2015 OM-SL-18 Steep Land (Slopes >15%) Overlay map 16 October 2015 OM-SL-19 Steep Land (Slopes >15%) Overlay map 16 October 2015 OM-SL-20 Steep Land (Slopes >15%) Overlay map 16 October 2015 OM-SL-21 Steep Land (Slopes >15%) Overlay map 16 October 2015 OM-SL-22 Steep Land (Slopes >15%) Overlay map 16 October 2015 OM-SL-23 Steep Land (Slopes >15%) Overlay map 16 October 2015 OM-SL-24 Steep Land (Slope			
OM-SL-10 Steep Land (Slopes >15%) Overlay map 16 October 2015 OM-SL-11 Steep Land (Slopes >15%) Overlay map 16 October 2015 OM-SL-12 Steep Land (Slopes >15%) Overlay map 16 October 2015 OM-SL-13 Steep Land (Slopes >15%) Overlay map 16 October 2015 OM-SL-14 Steep Land (Slopes >15%) Overlay map 16 October 2015 OM-SL-15 Steep Land (Slopes >15%) Overlay map 16 October 2015 OM-SL-16 Steep Land (Slopes >15%) Overlay map 16 October 2015 OM-SL-17 Steep Land (Slopes >15%) Overlay map 16 October 2015 OM-SL-18 Steep Land (Slopes >15%) Overlay map 16 October 2015 OM-SL-19 Steep Land (Slopes >15%) Overlay map 16 October 2015 OM-SL-20 Steep Land (Slopes >15%) Overlay map 16 October 2015 OM-SL-21 Steep Land (Slopes >15%) Overlay map 16 October 2015 OM-SL-22 Steep Land (Slopes >15%) Overlay map 16 October 2015 OM-SL-23 Steep Land (Slopes >15%) Overlay map 16 October 2015 OM-SL-24 Steep Land (Slopes >15%) Overlay map 16 October 2015 OM-SL-25 Steep Land (Slope			
OM-SL-11 Steep Land (Slopes >15%) Overlay map 16 October 2015 OM-SL-12 Steep Land (Slopes >15%) Overlay map 16 October 2015 OM-SL-13 Steep Land (Slopes >15%) Overlay map 16 October 2015 OM-SL-14 Steep Land (Slopes >15%) Overlay map 16 October 2015 OM-SL-15 Steep Land (Slopes >15%) Overlay map 16 October 2015 OM-SL-16 Steep Land (Slopes >15%) Overlay map 16 October 2015 OM-SL-17 Steep Land (Slopes >15%) Overlay map 16 October 2015 OM-SL-18 Steep Land (Slopes >15%) Overlay map 16 October 2015 OM-SL-19 Steep Land (Slopes >15%) Overlay map 16 October 2015 OM-SL-20 Steep Land (Slopes >15%) Overlay map 16 October 2015 OM-SL-21 Steep Land (Slopes >15%) Overlay map 16 October 2015 OM-SL-22 Steep Land (Slopes >15%) Overlay map 16 October 2015 OM-SL-23 Steep Land (Slopes >15%) Overlay map 16 October 2015 OM-SL-24 Steep Land (Slopes >15%) Overlay map 16 October 2015 OM-SL-25 Steep Land (Slopes >15%) Overlay map 16 October 2015 OM-SL-26 Steep Land (Slope			16 October 2015
OM-SL-12 Steep Land (Slopes >15%) Overlay map 16 October 2015 OM-SL-13 Steep Land (Slopes >15%) Overlay map 16 October 2015 OM-SL-14 Steep Land (Slopes >15%) Overlay map 16 October 2015 OM-SL-15 Steep Land (Slopes >15%) Overlay map 16 October 2015 OM-SL-16 Steep Land (Slopes >15%) Overlay map 16 October 2015 OM-SL-17 Steep Land (Slopes >15%) Overlay map 16 October 2015 OM-SL-18 Steep Land (Slopes >15%) Overlay map 16 October 2015 OM-SL-19 Steep Land (Slopes >15%) Overlay map 16 October 2015 OM-SL-20 Steep Land (Slopes >15%) Overlay map 16 October 2015 OM-SL-21 Steep Land (Slopes >15%) Overlay map 16 October 2015 OM-SL-22 Steep Land (Slopes >15%) Overlay map 16 October 2015 OM-SL-23 Steep Land (Slopes >15%) Overlay map 16 October 2015 OM-SL-24 Steep Land (Slopes >15%) Overlay map 16 October 2015 OM-SL-25 Steep Land (Slopes >15%) Overlay map 16 October 2015 OM-SL-26 Steep Land (Slopes >15%) Overlay map 16 October 2015 OM-SL-29 Steep Land (Slope		 	16 October 2015
OM-SL-13 Steep Land (Slopes >15%) Overlay map 16 October 2015 OM-SL-14 Steep Land (Slopes >15%) Overlay map 16 October 2015 OM-SL-15 Steep Land (Slopes >15%) Overlay map 16 October 2015 OM-SL-16 Steep Land (Slopes >15%) Overlay map 16 October 2015 OM-SL-17 Steep Land (Slopes >15%) Overlay map 16 October 2015 OM-SL-18 Steep Land (Slopes >15%) Overlay map 16 October 2015 OM-SL-19 Steep Land (Slopes >15%) Overlay map 16 October 2015 OM-SL-20 Steep Land (Slopes >15%) Overlay map 16 October 2015 OM-SL-21 Steep Land (Slopes >15%) Overlay map 16 October 2015 OM-SL-22 Steep Land (Slopes >15%) Overlay map 16 October 2015 OM-SL-23 Steep Land (Slopes >15%) Overlay map 16 October 2015 OM-SL-24 Steep Land (Slopes >15%) Overlay map 16 October 2015 OM-SL-25 Steep Land (Slopes >15%) Overlay map 16 October 2015 OM-SL-26 Steep Land (Slopes >15%) Overlay map 16 October 2015 OM-SL-27 Steep Land (Slopes >15%) Overlay map 16 October 2015 OM-SL-38 Steep Land (Slope			
OM-SL-14 Steep Land (Slopes >15%) Overlay map 16 October 2015 OM-SL-15 Steep Land (Slopes >15%) Overlay map 16 October 2015 OM-SL-16 Steep Land (Slopes >15%) Overlay map 16 October 2015 OM-SL-17 Steep Land (Slopes >15%) Overlay map 16 October 2015 OM-SL-18 Steep Land (Slopes >15%) Overlay map 16 October 2015 OM-SL-19 Steep Land (Slopes >15%) Overlay map 16 October 2015 OM-SL-20 Steep Land (Slopes >15%) Overlay map 16 October 2015 OM-SL-21 Steep Land (Slopes >15%) Overlay map 16 October 2015 OM-SL-22 Steep Land (Slopes >15%) Overlay map 16 October 2015 OM-SL-23 Steep Land (Slopes >15%) Overlay map 16 October 2015 OM-SL-24 Steep Land (Slopes >15%) Overlay map 16 October 2015 OM-SL-25 Steep Land (Slopes >15%) Overlay map 16 October 2015 OM-SL-26 Steep Land (Slopes >15%) Overlay map 16 October 2015 OM-SL-27 Steep Land (Slopes >15%) Overlay map 16 October 2015 OM-SL-28 Steep Land (Slopes >15%) Overlay map 16 October 2015 OM-SL-30 Steep Land (Slope			
OM-SL-15 Steep Land (Slopes >15%) Overlay map 16 October 2015 OM-SL-16 Steep Land (Slopes >15%) Overlay map 16 October 2015 OM-SL-17 Steep Land (Slopes >15%) Overlay map 16 October 2015 OM-SL-18 Steep Land (Slopes >15%) Overlay map 16 October 2015 OM-SL-19 Steep Land (Slopes >15%) Overlay map 16 October 2015 OM-SL-20 Steep Land (Slopes >15%) Overlay map 16 October 2015 OM-SL-21 Steep Land (Slopes >15%) Overlay map 16 October 2015 OM-SL-22 Steep Land (Slopes >15%) Overlay map 16 October 2015 OM-SL-23 Steep Land (Slopes >15%) Overlay map 16 October 2015 OM-SL-24 Steep Land (Slopes >15%) Overlay map 16 October 2015 OM-SL-25 Steep Land (Slopes >15%) Overlay map 16 October 2015 OM-SL-26 Steep Land (Slopes >15%) Overlay map 16 October 2015 OM-SL-27 Steep Land (Slopes >15%) Overlay map 16 October 2015 OM-SL-28 Steep Land (Slopes >15%) Overlay map 16 October 2015 OM-SL-30 Steep Land (Slopes >15%) Overlay map 16 October 2015 OM-SL-31 Steep Land (Slope			
OM-SL-16 Steep Land (Slopes >15%) Overlay map 16 October 2015 OM-SL-17 Steep Land (Slopes >15%) Overlay map 16 October 2015 OM-SL-18 Steep Land (Slopes >15%) Overlay map 16 October 2015 OM-SL-19 Steep Land (Slopes >15%) Overlay map 16 October 2015 OM-SL-20 Steep Land (Slopes >15%) Overlay map 16 October 2015 OM-SL-21 Steep Land (Slopes >15%) Overlay map 16 October 2015 OM-SL-23 Steep Land (Slopes >15%) Overlay map 16 October 2015 OM-SL-23 Steep Land (Slopes >15%) Overlay map 16 October 2015 OM-SL-24 Steep Land (Slopes >15%) Overlay map 16 October 2015 OM-SL-25 Steep Land (Slopes >15%) Overlay map 16 October 2015 OM-SL-26 Steep Land (Slopes >15%) Overlay map 16 October 2015 OM-SL-27 Steep Land (Slopes >15%) Overlay map 16 October 2015 OM-SL-28 Steep Land (Slopes >15%) Overlay map 16 October 2015 OM-SL-30 Steep Land (Slopes >15%) Overlay map 16 October 2015 OM-SL-31 Steep Land (Slopes >15%) Overlay map 16 October 2015 OM-SL-32 Steep Land (Slope			
OM-SL-17 Steep Land (Slopes >15%) Overlay map 16 October 2015 OM-SL-18 Steep Land (Slopes >15%) Overlay map 16 October 2015 OM-SL-19 Steep Land (Slopes >15%) Overlay map 16 October 2015 OM-SL-20 Steep Land (Slopes >15%) Overlay map 16 October 2015 OM-SL-21 Steep Land (Slopes >15%) Overlay map 16 October 2015 OM-SL-22 Steep Land (Slopes >15%) Overlay map 16 October 2015 OM-SL-23 Steep Land (Slopes >15%) Overlay map 16 October 2015 OM-SL-24 Steep Land (Slopes >15%) Overlay map 16 October 2015 OM-SL-25 Steep Land (Slopes >15%) Overlay map 16 October 2015 OM-SL-26 Steep Land (Slopes >15%) Overlay map 16 October 2015 OM-SL-27 Steep Land (Slopes >15%) Overlay map 16 October 2015 OM-SL-28 Steep Land (Slopes >15%) Overlay map 16 October 2015 OM-SL-30 Steep Land (Slopes >15%) Overlay map 16 October 2015 OM-SL-31 Steep Land (Slopes >15%) Overlay map 16 October 2015 OM-SL-32 Steep Land (Slopes >15%) Overlay map 16 October 2015 OM-SL-33 Steep Land (Slope			
OM-SL-18Steep Land (Slopes >15%) Overlay map16 October 2015OM-SL-19Steep Land (Slopes >15%) Overlay map16 October 2015OM-SL-20Steep Land (Slopes >15%) Overlay map16 October 2015OM-SL-21Steep Land (Slopes >15%) Overlay map16 October 2015OM-SL-22Steep Land (Slopes >15%) Overlay map16 October 2015OM-SL-23Steep Land (Slopes >15%) Overlay map16 October 2015OM-SL-24Steep Land (Slopes >15%) Overlay map16 October 2015OM-SL-25Steep Land (Slopes >15%) Overlay map16 October 2015OM-SL-26Steep Land (Slopes >15%) Overlay map16 October 2015OM-SL-27Steep Land (Slopes >15%) Overlay map16 October 2015OM-SL-28Steep Land (Slopes >15%) Overlay map16 October 2015OM-SL-29Steep Land (Slopes >15%) Overlay map16 October 2015OM-SL-30Steep Land (Slopes >15%) Overlay map16 October 2015OM-SL-31Steep Land (Slopes >15%) Overlay map16 October 2015OM-SL-32Steep Land (Slopes >15%) Overlay map16 October 2015OM-SL-33Steep Land (Slopes >15%) Overlay map16 October 2015OM-SL-33Steep Land (Slopes >15%) Overlay map16 October 2015OM-WRC-01Water Resource Catchments Overlay Map16 October 2015OM-WRC-02Water Resource Catchments Overlay Map16 October 2015OM-WRC-04Water Resource Catchments Overlay Map16 October 2015OM-WRC-05Water Resource Catchments Overlay Map16 October 2015	OM-SL-17		16 October 2015
OM-SL-19 Steep Land (Slopes >15%) Overlay map 16 October 2015 OM-SL-20 Steep Land (Slopes >15%) Overlay map 16 October 2015 OM-SL-21 Steep Land (Slopes >15%) Overlay map 16 October 2015 OM-SL-22 Steep Land (Slopes >15%) Overlay map 16 October 2015 OM-SL-23 Steep Land (Slopes >15%) Overlay map 16 October 2015 OM-SL-24 Steep Land (Slopes >15%) Overlay map 16 October 2015 OM-SL-25 Steep Land (Slopes >15%) Overlay map 16 October 2015 OM-SL-26 Steep Land (Slopes >15%) Overlay map 16 October 2015 OM-SL-27 Steep Land (Slopes >15%) Overlay map 16 October 2015 OM-SL-28 Steep Land (Slopes >15%) Overlay map 16 October 2015 OM-SL-29 Steep Land (Slopes >15%) Overlay map 16 October 2015 OM-SL-30 Steep Land (Slopes >15%) Overlay map 16 October 2015 OM-SL-31 Steep Land (Slopes >15%) Overlay map 16 October 2015 OM-SL-32 Steep Land (Slopes >15%) Overlay map 16 October 2015 OM-SL-33 Steep Land (Slopes >15%) Overlay map 16 October 2015 OM-WRC-01 Water Resource C	OM-SL-18	Steep Land (Slopes >15%) Overlay map	16 October 2015
OM-SL-20Steep Land (Slopes >15%) Overlay map16 October 2015OM-SL-21Steep Land (Slopes >15%) Overlay map16 October 2015OM-SL-22Steep Land (Slopes >15%) Overlay map16 October 2015OM-SL-23Steep Land (Slopes >15%) Overlay map16 October 2015OM-SL-24Steep Land (Slopes >15%) Overlay map16 October 2015OM-SL-25Steep Land (Slopes >15%) Overlay map16 October 2015OM-SL-26Steep Land (Slopes >15%) Overlay map16 October 2015OM-SL-27Steep Land (Slopes >15%) Overlay map16 October 2015OM-SL-28Steep Land (Slopes >15%) Overlay map16 October 2015OM-SL-29Steep Land (Slopes >15%) Overlay map16 October 2015OM-SL-30Steep Land (Slopes >15%) Overlay map16 October 2015OM-SL-31Steep Land (Slopes >15%) Overlay map16 October 2015OM-SL-32Steep Land (Slopes >15%) Overlay map16 October 2015OM-SL-33Steep Land (Slopes >15%) Overlay map16 October 2015OM-SL-33Steep Land (Slopes >15%) Overlay map16 October 2015OM-WRC-01Water Resource Catchments Overlay Map16 October 2015OM-WRC-02Water Resource Catchments Overlay Map16 October 2015OM-WRC-03Water Resource Catchments Overlay Map16 October 2015OM-WRC-04Water Resource Catchments Overlay Map16 October 2015OM-WRC-05Water Resource Catchments Overlay Map16 October 2015	OM-SL-19		16 October 2015
OM-SL-21Steep Land (Slopes >15%) Overlay map16 October 2015OM-SL-22Steep Land (Slopes >15%) Overlay map16 October 2015OM-SL-23Steep Land (Slopes >15%) Overlay map16 October 2015OM-SL-24Steep Land (Slopes >15%) Overlay map16 October 2015OM-SL-25Steep Land (Slopes >15%) Overlay map16 October 2015OM-SL-26Steep Land (Slopes >15%) Overlay map16 October 2015OM-SL-27Steep Land (Slopes >15%) Overlay map16 October 2015OM-SL-28Steep Land (Slopes >15%) Overlay map16 October 2015OM-SL-29Steep Land (Slopes >15%) Overlay map16 October 2015OM-SL-30Steep Land (Slopes >15%) Overlay map16 October 2015OM-SL-31Steep Land (Slopes >15%) Overlay map16 October 2015OM-SL-32Steep Land (Slopes >15%) Overlay map16 October 2015OM-SL-33Steep Land (Slopes >15%) Overlay map16 October 2015OM-WRC-01Water Resource Catchments Overlay Map16 October 2015OM-WRC-02Water Resource Catchments Overlay Map16 October 2015OM-WRC-03Water Resource Catchments Overlay Map16 October 2015OM-WRC-04Water Resource Catchments Overlay Map16 October 2015OM-WRC-05Water Resource Catchments Overlay Map16 October 2015OM-WRC-05Water Resource Catchments Overlay Map16 October 2015	OM-SL-20		16 October 2015
OM-SL-22Steep Land (Slopes >15%) Overlay map16 October 2015OM-SL-23Steep Land (Slopes >15%) Overlay map16 October 2015OM-SL-24Steep Land (Slopes >15%) Overlay map16 October 2015OM-SL-25Steep Land (Slopes >15%) Overlay map16 October 2015OM-SL-26Steep Land (Slopes >15%) Overlay map16 October 2015OM-SL-27Steep Land (Slopes >15%) Overlay map16 October 2015OM-SL-28Steep Land (Slopes >15%) Overlay map16 October 2015OM-SL-29Steep Land (Slopes >15%) Overlay map16 October 2015OM-SL-30Steep Land (Slopes >15%) Overlay map16 October 2015OM-SL-31Steep Land (Slopes >15%) Overlay map16 October 2015OM-SL-32Steep Land (Slopes >15%) Overlay map16 October 2015OM-SL-33Steep Land (Slopes >15%) Overlay map16 October 2015OM-WRC-01Water Resource Catchments Overlay Map16 October 2015OM-WRC-02Water Resource Catchments Overlay Map16 October 2015OM-WRC-03Water Resource Catchments Overlay Map16 October 2015OM-WRC-04Water Resource Catchments Overlay Map16 October 2015OM-WRC-05Water Resource Catchments Overlay Map16 October 2015OM-WRC-05Water Resource Catchments Overlay Map16 October 2015	OM-SL-21		16 October 2015
OM-SL-23Steep Land (Slopes >15%) Overlay map16 October 2015OM-SL-24Steep Land (Slopes >15%) Overlay map16 October 2015OM-SL-25Steep Land (Slopes >15%) Overlay map16 October 2015OM-SL-26Steep Land (Slopes >15%) Overlay map16 October 2015OM-SL-27Steep Land (Slopes >15%) Overlay map16 October 2015OM-SL-28Steep Land (Slopes >15%) Overlay map16 October 2015OM-SL-29Steep Land (Slopes >15%) Overlay map16 October 2015OM-SL-30Steep Land (Slopes >15%) Overlay map16 October 2015OM-SL-31Steep Land (Slopes >15%) Overlay map16 October 2015OM-SL-32Steep Land (Slopes >15%) Overlay map16 October 2015OM-SL-33Steep Land (Slopes >15%) Overlay map16 October 2015OM-WRC-01Water Resource Catchments Overlay Map16 October 2015OM-WRC-02Water Resource Catchments Overlay Map16 October 2015OM-WRC-03Water Resource Catchments Overlay Map16 October 2015OM-WRC-04Water Resource Catchments Overlay Map16 October 2015OM-WRC-05Water Resource Catchments Overlay Map16 October 2015OM-WRC-05Water Resource Catchments Overlay Map16 October 2015	OM-SL-22		16 October 2015
OM-SL-25Steep Land (Slopes >15%) Overlay map16 October 2015OM-SL-26Steep Land (Slopes >15%) Overlay map16 October 2015OM-SL-27Steep Land (Slopes >15%) Overlay map16 October 2015OM-SL-28Steep Land (Slopes >15%) Overlay map16 October 2015OM-SL-29Steep Land (Slopes >15%) Overlay map16 October 2015OM-SL-30Steep Land (Slopes >15%) Overlay map16 October 2015OM-SL-31Steep Land (Slopes >15%) Overlay map16 October 2015OM-SL-32Steep Land (Slopes >15%) Overlay map16 October 2015OM-SL-33Steep Land (Slopes >15%) Overlay map16 October 2015OM-WRC-01Water Resource Catchments Overlay Map16 October 2015OM-WRC-02Water Resource Catchments Overlay Map16 October 2015OM-WRC-03Water Resource Catchments Overlay Map16 October 2015OM-WRC-04Water Resource Catchments Overlay Map16 October 2015OM-WRC-05Water Resource Catchments Overlay Map16 October 2015	OM-SL-23		16 October 2015
OM-SL-25Steep Land (Slopes >15%) Overlay map16 October 2015OM-SL-26Steep Land (Slopes >15%) Overlay map16 October 2015OM-SL-27Steep Land (Slopes >15%) Overlay map16 October 2015OM-SL-28Steep Land (Slopes >15%) Overlay map16 October 2015OM-SL-29Steep Land (Slopes >15%) Overlay map16 October 2015OM-SL-30Steep Land (Slopes >15%) Overlay map16 October 2015OM-SL-31Steep Land (Slopes >15%) Overlay map16 October 2015OM-SL-32Steep Land (Slopes >15%) Overlay map16 October 2015OM-SL-33Steep Land (Slopes >15%) Overlay map16 October 2015OM-WRC-01Water Resource Catchments Overlay Map16 October 2015OM-WRC-02Water Resource Catchments Overlay Map16 October 2015OM-WRC-03Water Resource Catchments Overlay Map16 October 2015OM-WRC-04Water Resource Catchments Overlay Map16 October 2015OM-WRC-05Water Resource Catchments Overlay Map16 October 2015	OM-SL-24	Steep Land (Slopes >15%) Overlay map	16 October 2015
OM-SL-27Steep Land (Slopes >15%) Overlay map16 October 2015OM-SL-28Steep Land (Slopes >15%) Overlay map16 October 2015OM-SL-29Steep Land (Slopes >15%) Overlay map16 October 2015OM-SL-30Steep Land (Slopes >15%) Overlay map16 October 2015OM-SL-31Steep Land (Slopes >15%) Overlay map16 October 2015OM-SL-32Steep Land (Slopes >15%) Overlay map16 October 2015OM-SL-33Steep Land (Slopes >15%) Overlay map16 October 2015OM-WRC-01Water Resource Catchments Overlay Map16 October 2015OM-WRC-02Water Resource Catchments Overlay Map16 October 2015OM-WRC-03Water Resource Catchments Overlay Map16 October 2015OM-WRC-04Water Resource Catchments Overlay Map16 October 2015OM-WRC-05Water Resource Catchments Overlay Map16 October 2015OM-WRC-05Water Resource Catchments Overlay Map16 October 2015	OM-SL-25		16 October 2015
OM-SL-28Steep Land (Slopes >15%) Overlay map16 October 2015OM-SL-29Steep Land (Slopes >15%) Overlay map16 October 2015OM-SL-30Steep Land (Slopes >15%) Overlay map16 October 2015OM-SL-31Steep Land (Slopes >15%) Overlay map16 October 2015OM-SL-32Steep Land (Slopes >15%) Overlay map16 October 2015OM-SL-33Steep Land (Slopes >15%) Overlay map16 October 2015OM-WRC-01Water Resource Catchments Overlay Map16 October 2015OM-WRC-02Water Resource Catchments Overlay Map16 October 2015OM-WRC-03Water Resource Catchments Overlay Map16 October 2015OM-WRC-04Water Resource Catchments Overlay Map16 October 2015OM-WRC-05Water Resource Catchments Overlay Map16 October 2015	OM-SL-26	Steep Land (Slopes >15%) Overlay map	16 October 2015
OM-SL-29Steep Land (Slopes >15%) Overlay map16 October 2015OM-SL-30Steep Land (Slopes >15%) Overlay map16 October 2015OM-SL-31Steep Land (Slopes >15%) Overlay map16 October 2015OM-SL-32Steep Land (Slopes >15%) Overlay map16 October 2015OM-SL-33Steep Land (Slopes >15%) Overlay map16 October 2015OM-WRC-01Water Resource Catchments Overlay Map16 October 2015OM-WRC-02Water Resource Catchments Overlay Map16 October 2015OM-WRC-03Water Resource Catchments Overlay Map16 October 2015OM-WRC-04Water Resource Catchments Overlay Map16 October 2015OM-WRC-05Water Resource Catchments Overlay Map16 October 2015	OM-SL-27	Steep Land (Slopes >15%) Overlay map	16 October 2015
OM-SL-30Steep Land (Slopes >15%) Overlay map16 October 2015OM-SL-31Steep Land (Slopes >15%) Overlay map16 October 2015OM-SL-32Steep Land (Slopes >15%) Overlay map16 October 2015OM-SL-33Steep Land (Slopes >15%) Overlay map16 October 2015OM-WRC-01Water Resource Catchments Overlay Map16 October 2015OM-WRC-02Water Resource Catchments Overlay Map16 October 2015OM-WRC-03Water Resource Catchments Overlay Map16 October 2015OM-WRC-04Water Resource Catchments Overlay Map16 October 2015OM-WRC-05Water Resource Catchments Overlay Map16 October 2015	OM-SL-28	Steep Land (Slopes >15%) Overlay map	16 October 2015
OM-SL-31Steep Land (Slopes >15%) Overlay map16 October 2015OM-SL-32Steep Land (Slopes >15%) Overlay map16 October 2015OM-SL-33Steep Land (Slopes >15%) Overlay map16 October 2015OM-WRC-01Water Resource Catchments Overlay Map16 October 2015OM-WRC-02Water Resource Catchments Overlay Map16 October 2015OM-WRC-03Water Resource Catchments Overlay Map16 October 2015OM-WRC-04Water Resource Catchments Overlay Map16 October 2015OM-WRC-05Water Resource Catchments Overlay Map16 October 2015OM-WRC-05Water Resource Catchments Overlay Map16 October 2015	OM-SL-29	Steep Land (Slopes >15%) Overlay map	16 October 2015
OM-SL-32Steep Land (Slopes >15%) Overlay map16 October 2015OM-SL-33Steep Land (Slopes >15%) Overlay map16 October 2015OM-WRC-01Water Resource Catchments Overlay Map16 October 2015OM-WRC-02Water Resource Catchments Overlay Map16 October 2015OM-WRC-03Water Resource Catchments Overlay Map16 October 2015OM-WRC-04Water Resource Catchments Overlay Map16 October 2015OM-WRC-05Water Resource Catchments Overlay Map16 October 2015	OM-SL-30	Steep Land (Slopes >15%) Overlay map	16 October 2015
OM-SL-33Steep Land (Slopes >15%) Overlay map16 October 2015OM-WRC-01Water Resource Catchments Overlay Map16 October 2015OM-WRC-02Water Resource Catchments Overlay Map16 October 2015OM-WRC-03Water Resource Catchments Overlay Map16 October 2015OM-WRC-04Water Resource Catchments Overlay Map16 October 2015OM-WRC-05Water Resource Catchments Overlay Map16 October 2015	OM-SL-31	Steep Land (Slopes >15%) Overlay map	16 October 2015
OM-WRC-01Water Resource Catchments Overlay Map16 October 2015OM-WRC-02Water Resource Catchments Overlay Map16 October 2015OM-WRC-03Water Resource Catchments Overlay Map16 October 2015OM-WRC-04Water Resource Catchments Overlay Map16 October 2015OM-WRC-05Water Resource Catchments Overlay Map16 October 2015	OM-SL-32	Steep Land (Slopes >15%) Overlay map	16 October 2015
OM-WRC-02Water Resource Catchments Overlay Map16 October 2015OM-WRC-03Water Resource Catchments Overlay Map16 October 2015OM-WRC-04Water Resource Catchments Overlay Map16 October 2015OM-WRC-05Water Resource Catchments Overlay Map16 October 2015	OM-SL-33	Steep Land (Slopes >15%) Overlay map	16 October 2015
OM-WRC-03Water Resource Catchments Overlay Map16 October 2015OM-WRC-04Water Resource Catchments Overlay Map16 October 2015OM-WRC-05Water Resource Catchments Overlay Map16 October 2015	OM-WRC-01	Water Resource Catchments Overlay Map	16 October 2015
OM-WRC-04Water Resource Catchments Overlay Map16 October 2015OM-WRC-05Water Resource Catchments Overlay Map16 October 2015	OM-WRC-02	Water Resource Catchments Overlay Map	16 October 2015
OM-WRC-04Water Resource Catchments Overlay Map16 October 2015OM-WRC-05Water Resource Catchments Overlay Map16 October 2015	OM-WRC-03	i .	
	OM-WRC-04	Water Resource Catchments Overlay Map	16 October 2015
	OM-WRC-05	Water Resource Catchments Overlay Map	16 October 2015
Owi-vyrc-oo water resource Catchments Overlay Map 16 October 2015	OM-WRC-06	Water Resource Catchments Overlay Map	16 October 2015
OM-WRC-12 Water Resource Catchments Overlay Map 16 October 2015	OM-WRC-12		16 October 2015
OM-WRC-18 Water Resource Catchments Overlay Map 16 October 2015	OM-WRC-18		16 October 2015
OM-WRC-22 Water Resource Catchments Overlay Map 16 October 2015	OM-WRC-22	Water Resource Catchments Overlay Map	
OM-WRC-23 Water Resource Catchments Overlay Map 16 October 2015			

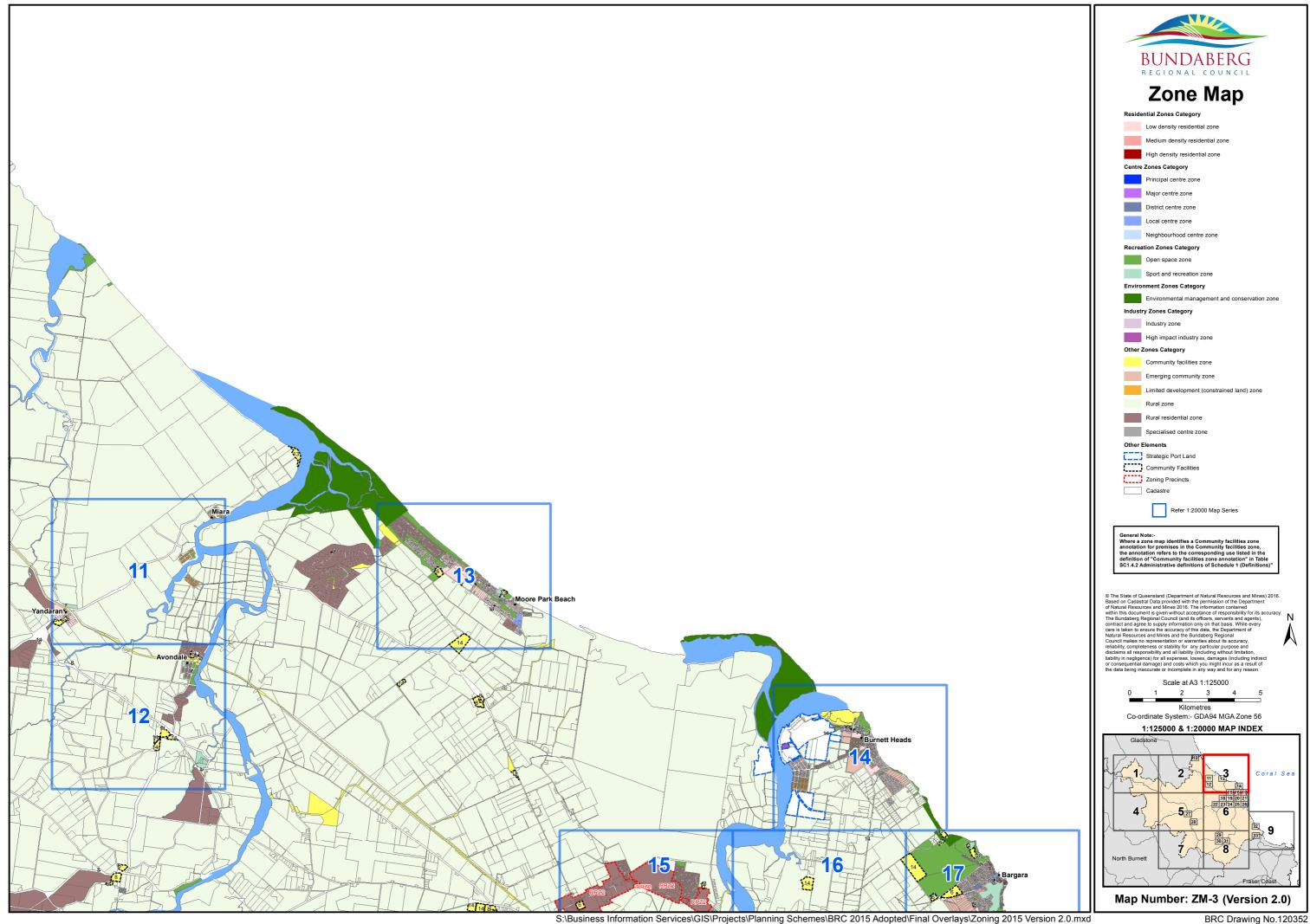
This page has been intentionally left blank

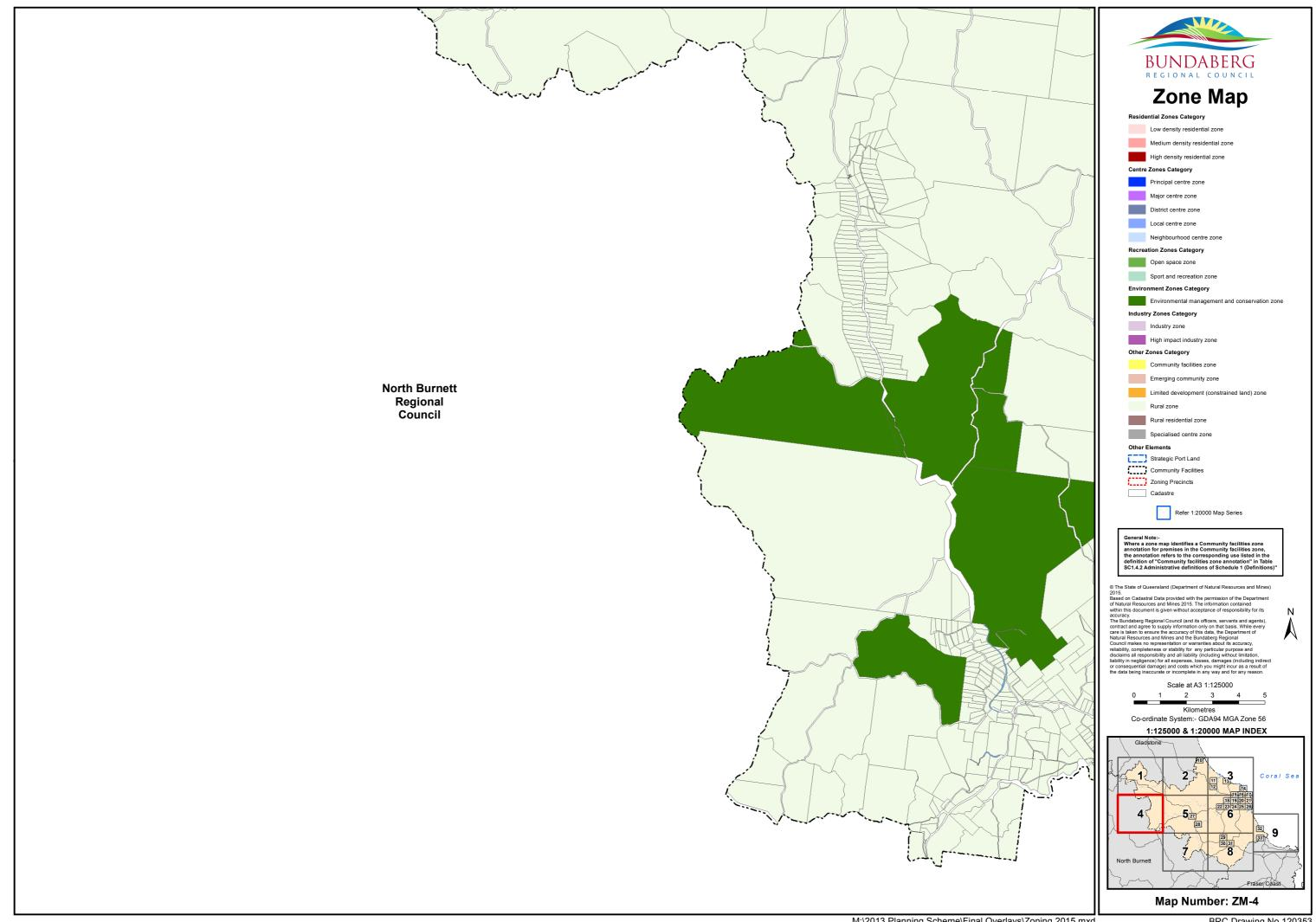
SC2.1 Zone maps

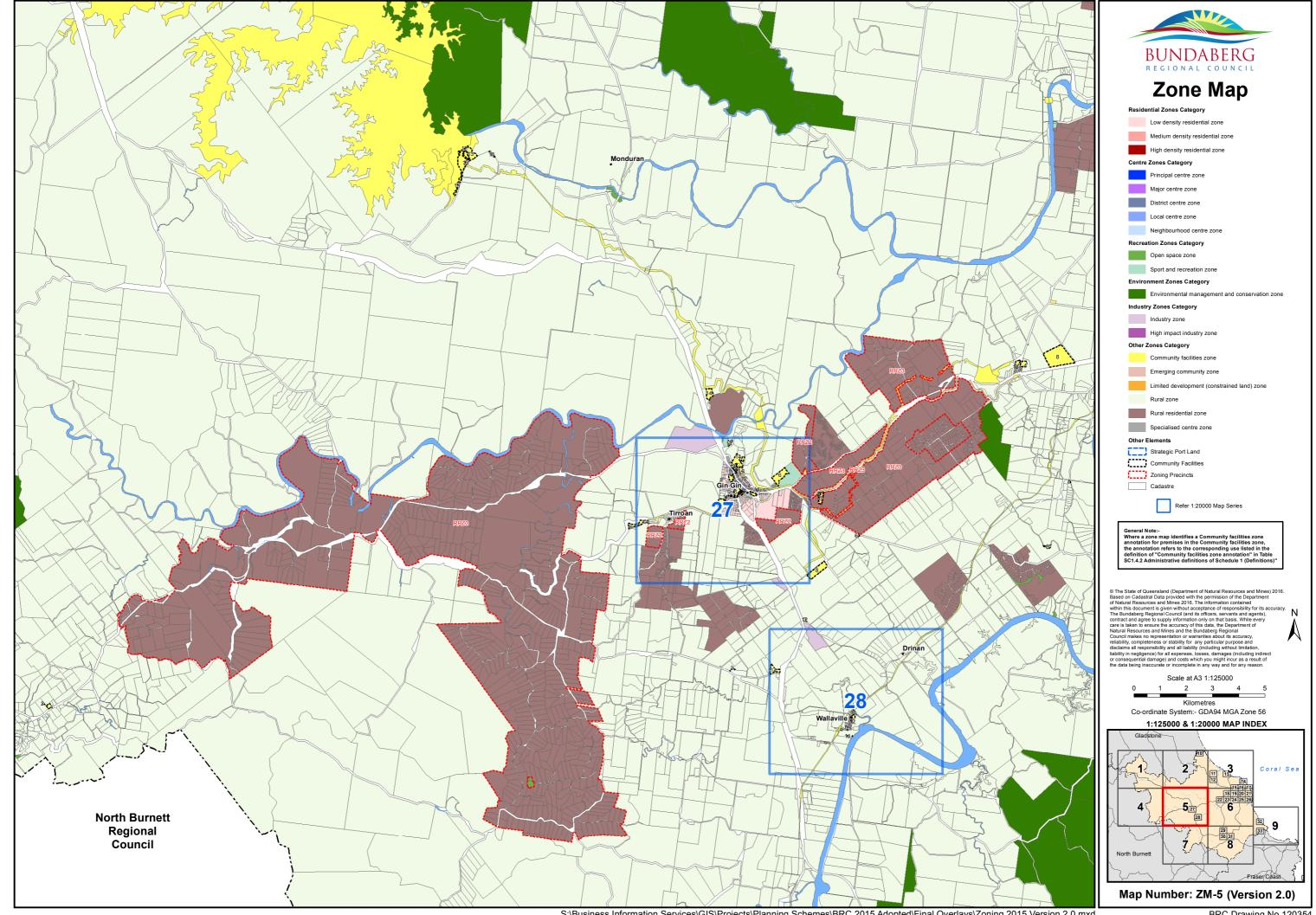
This page has been intentionally left blank

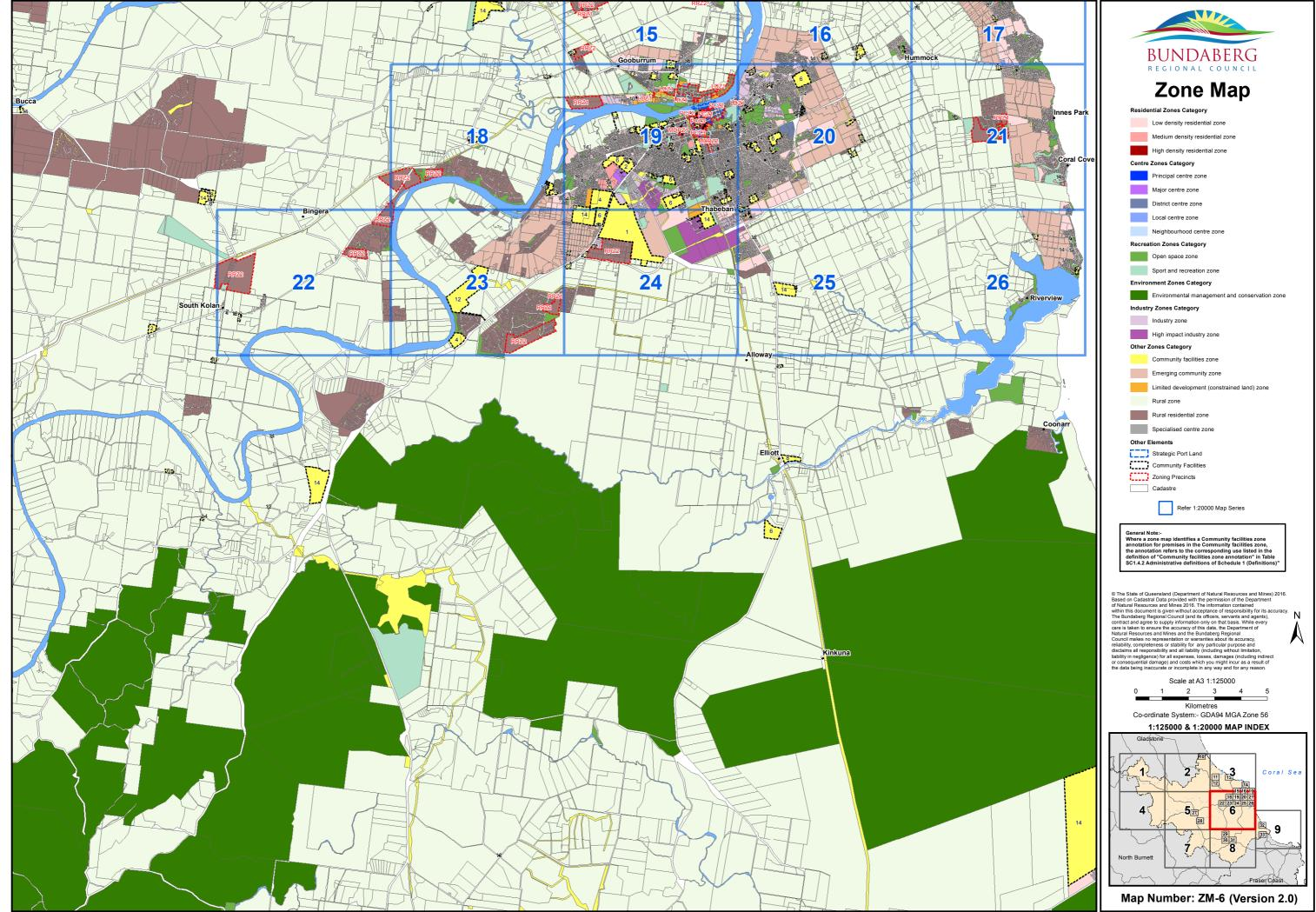


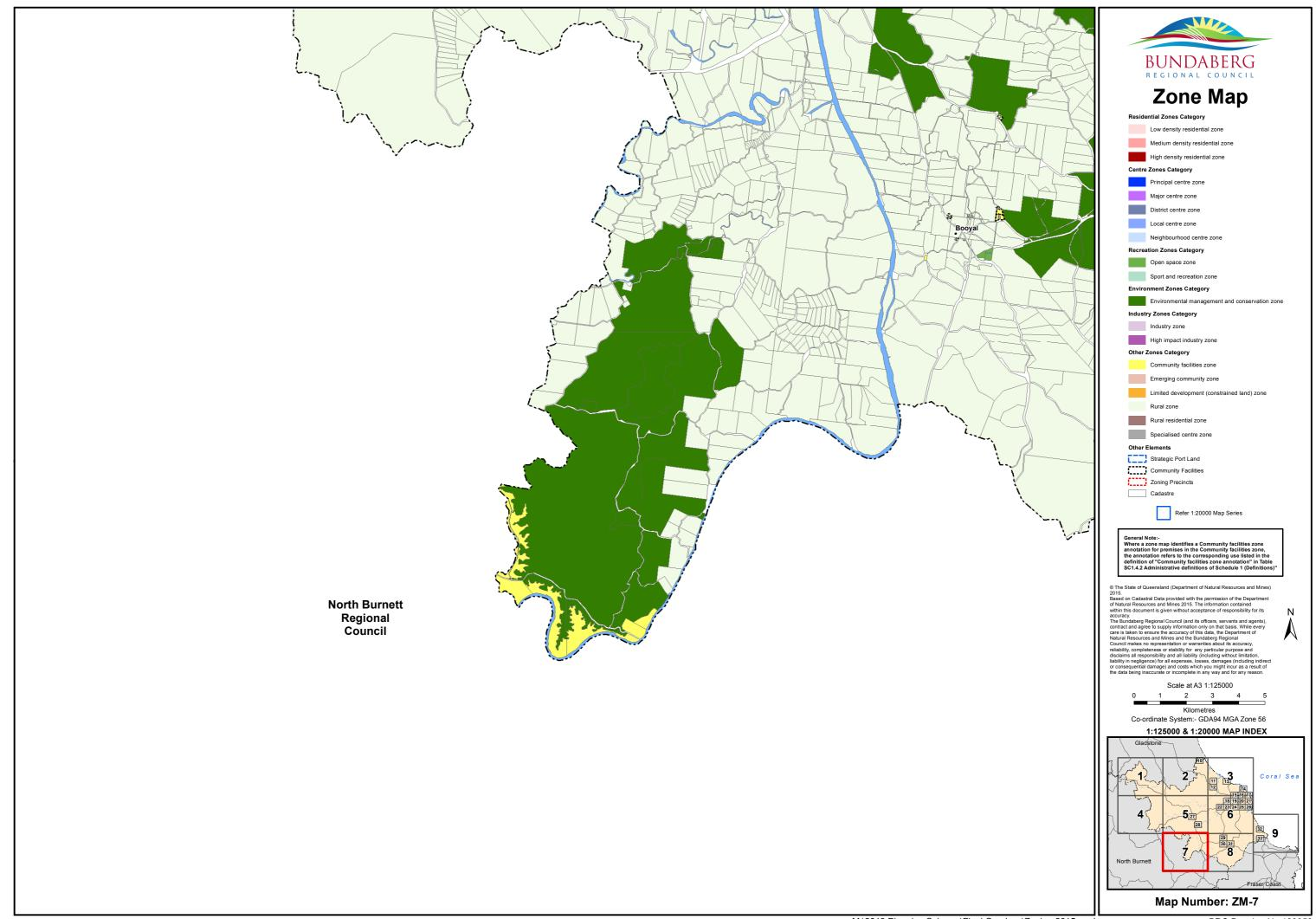


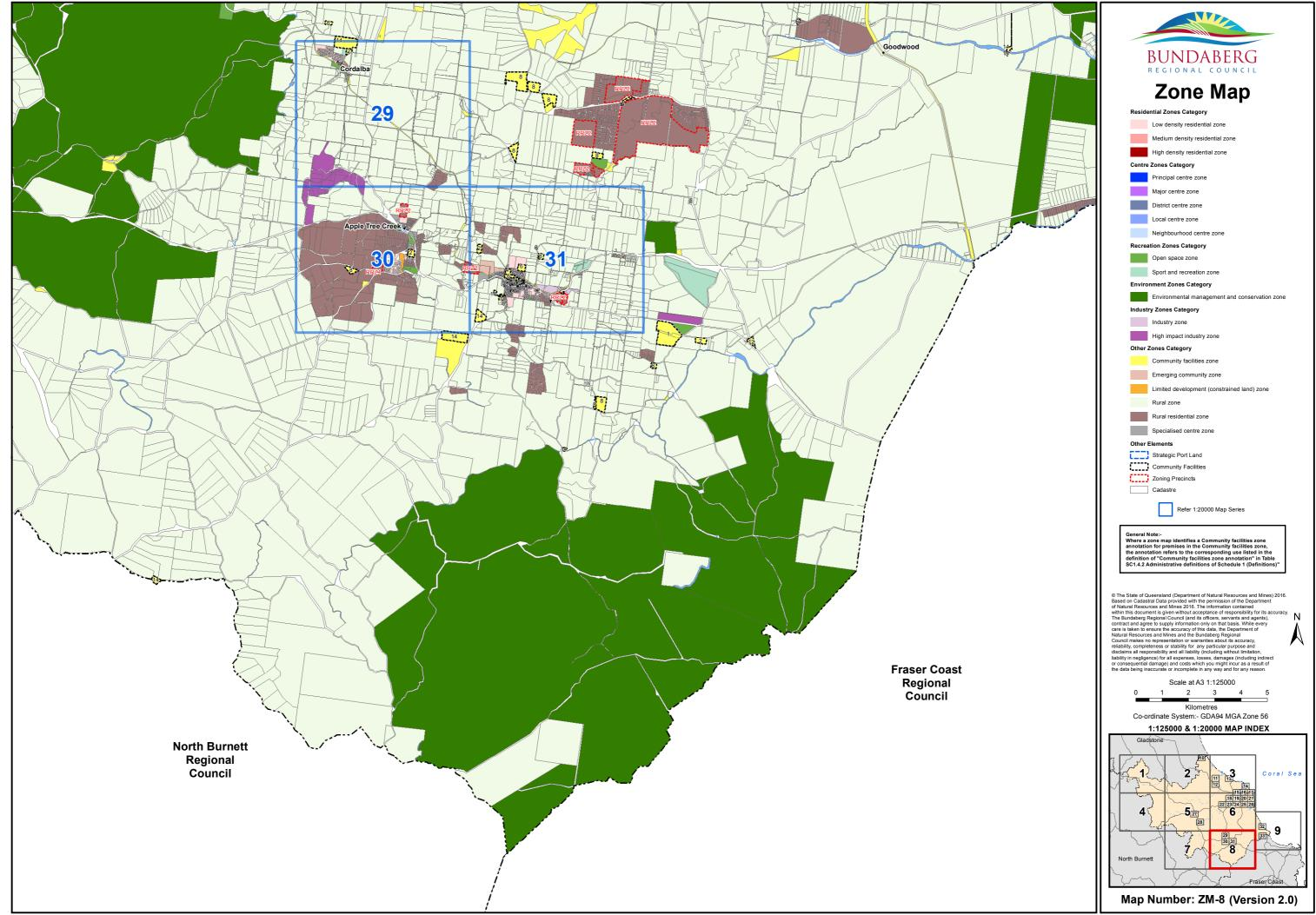


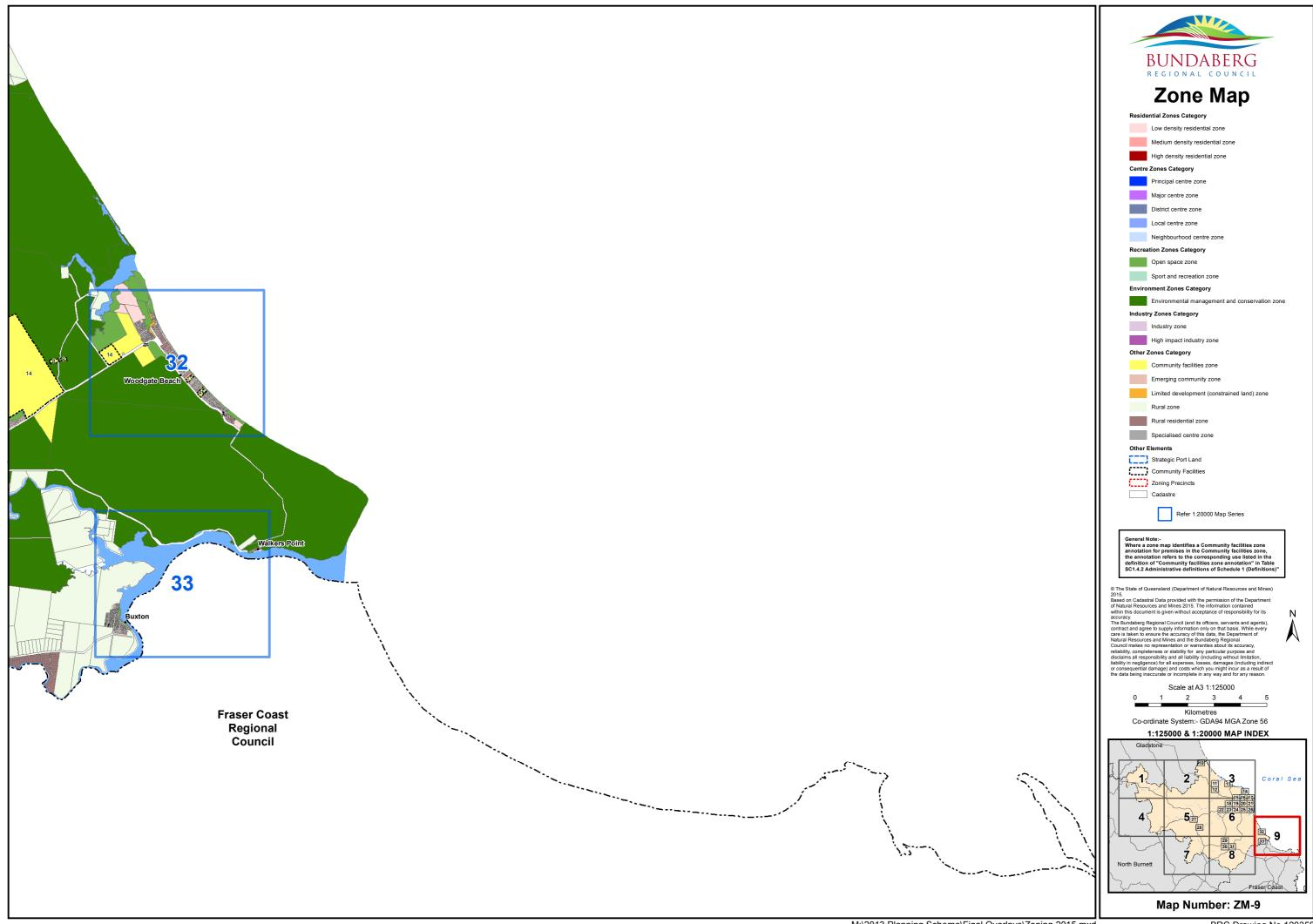




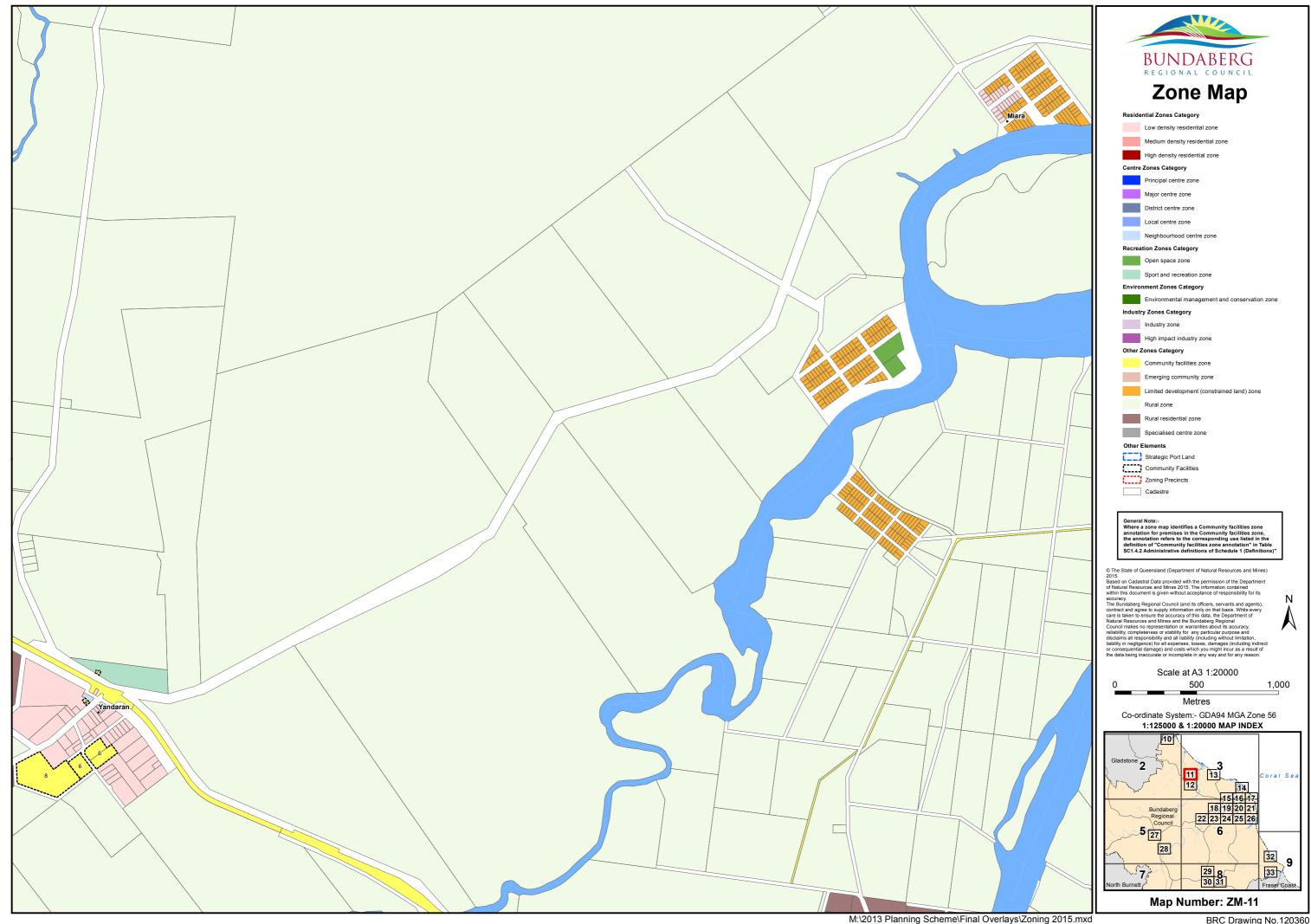


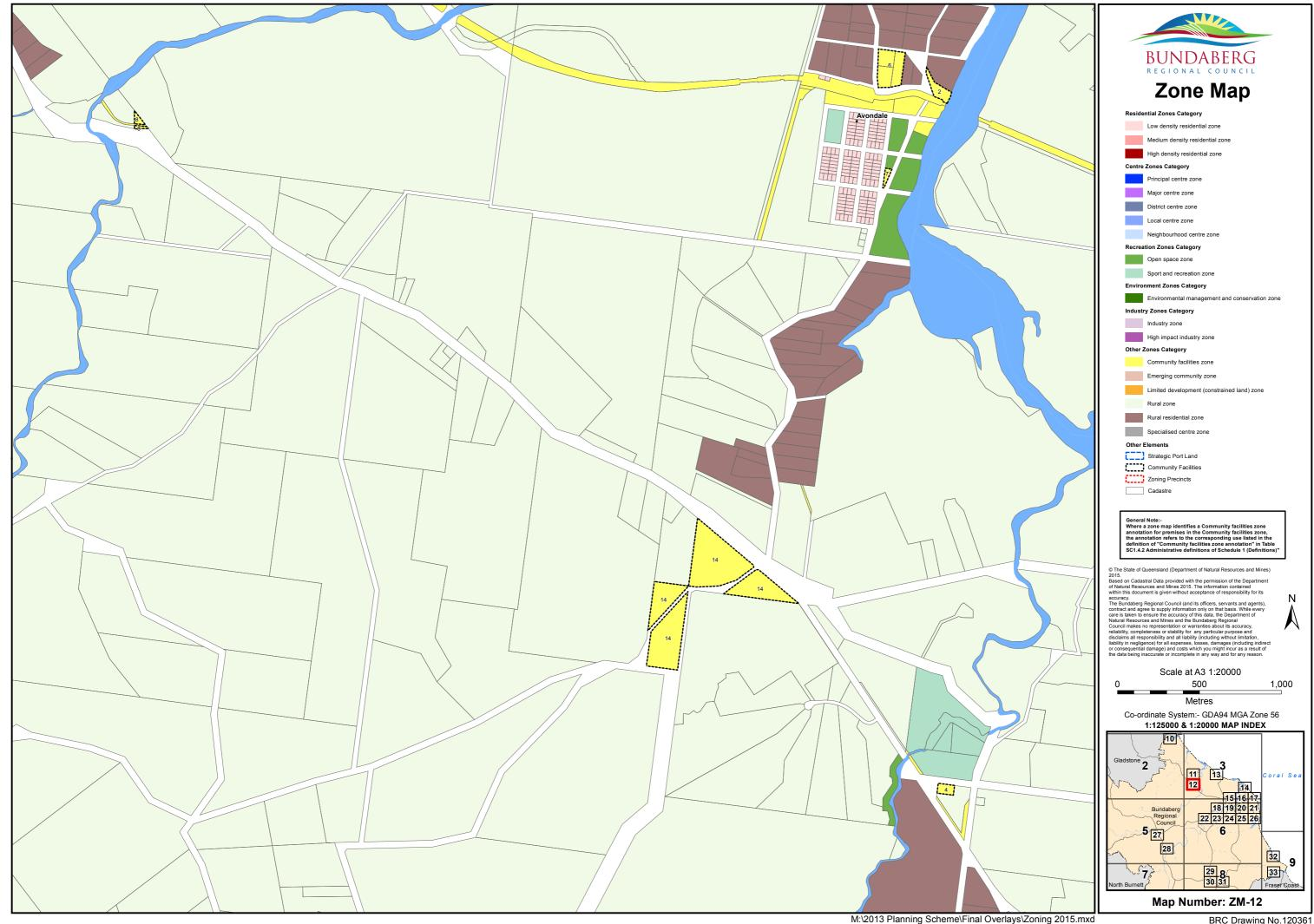


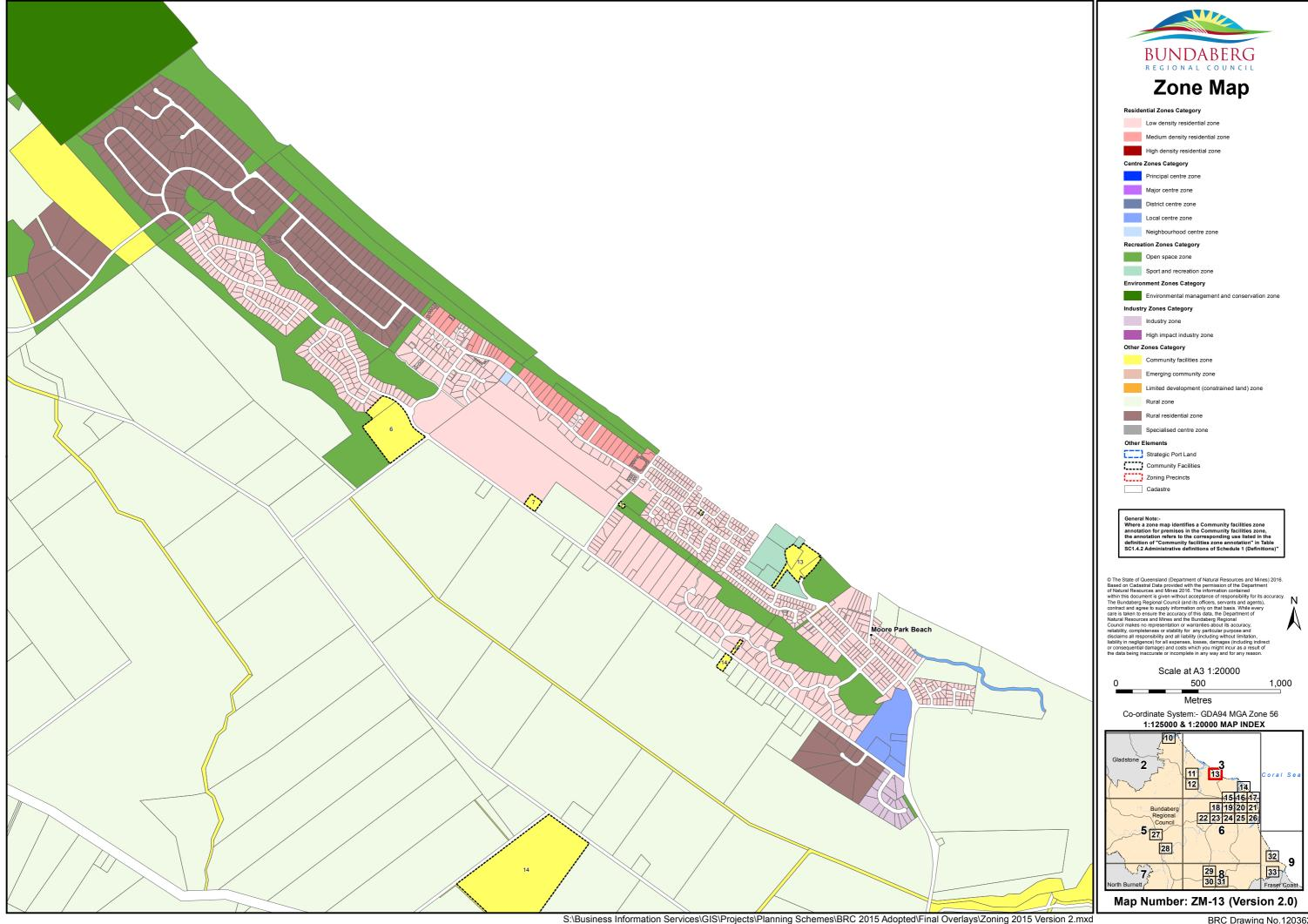


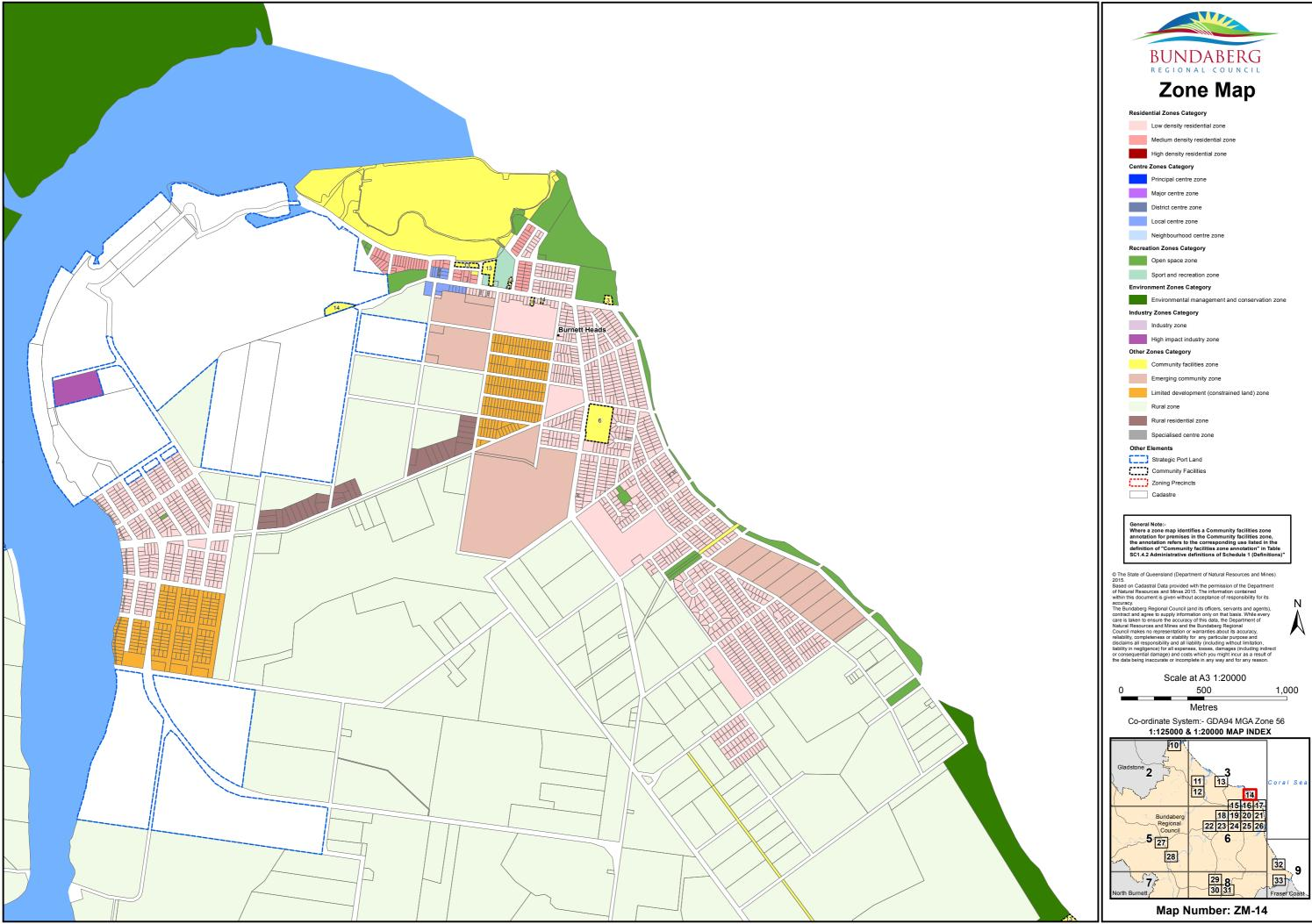


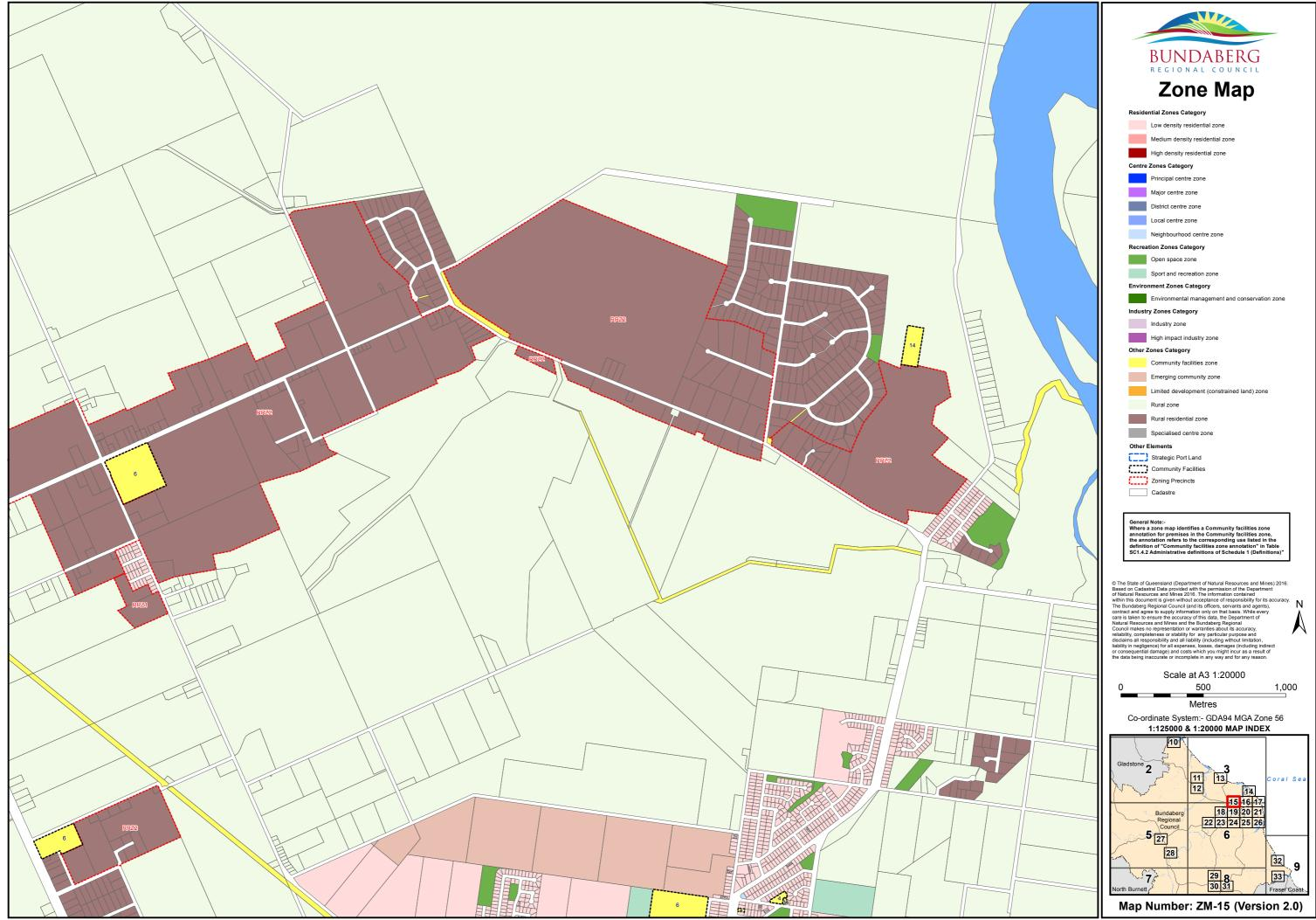


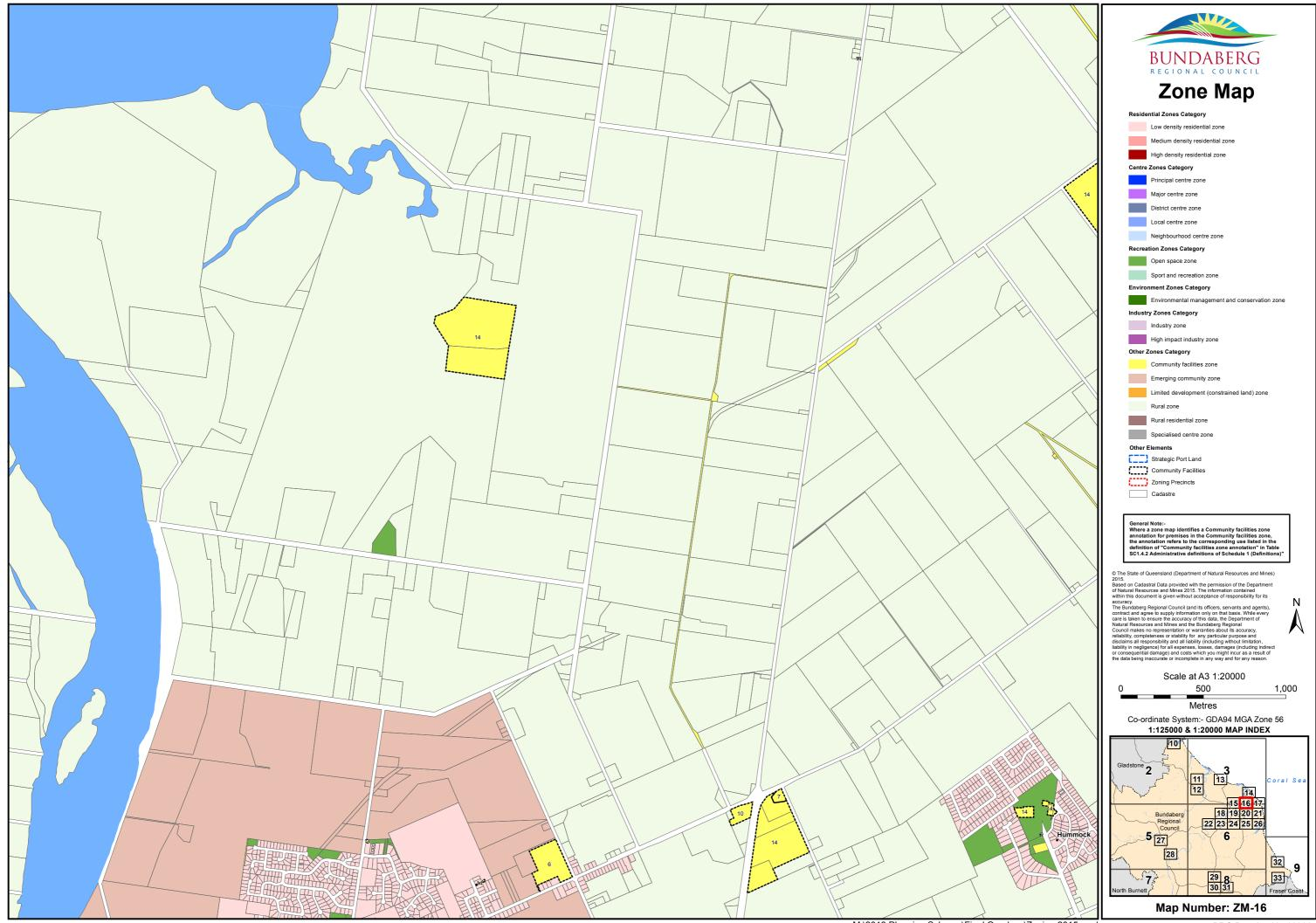


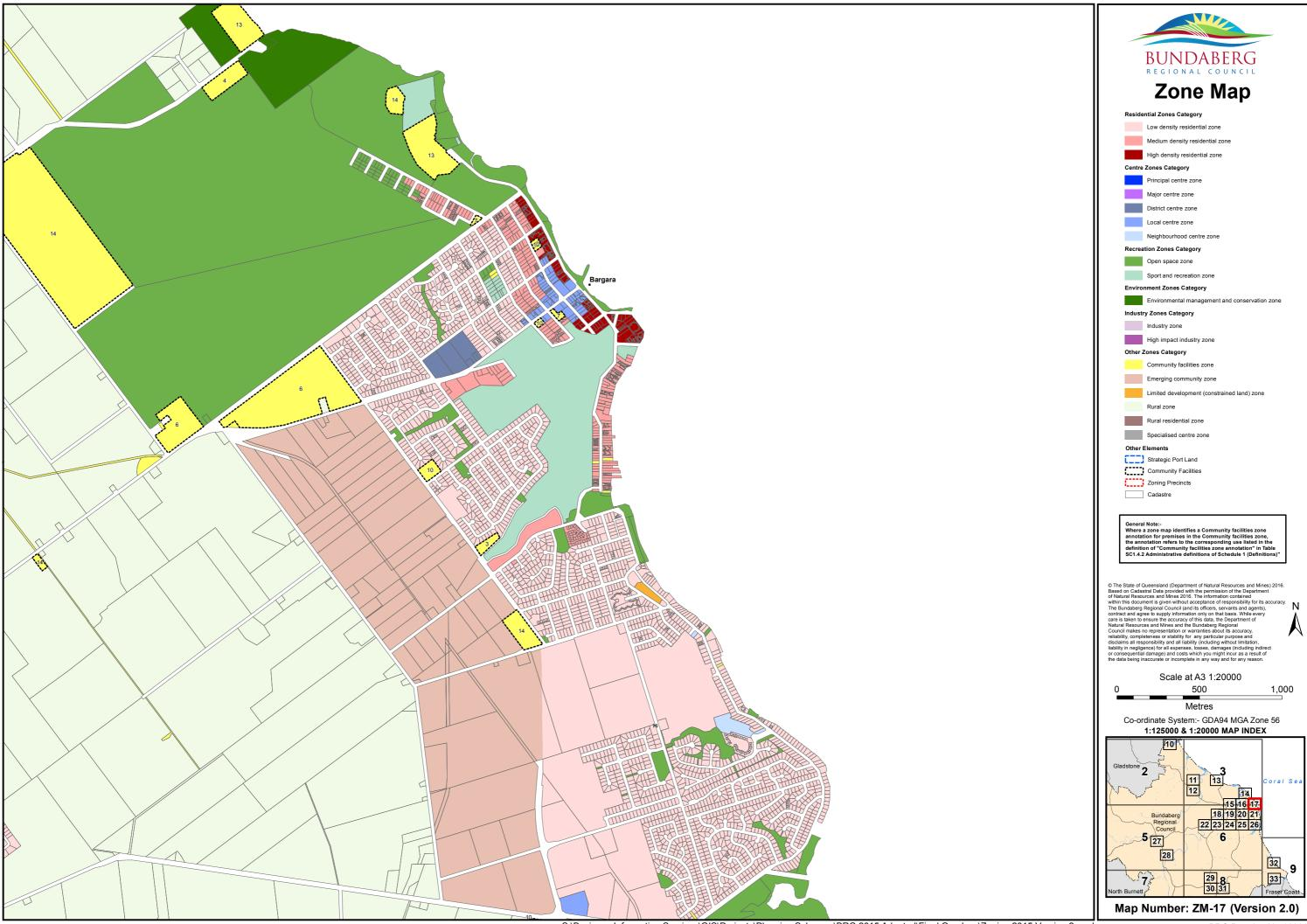




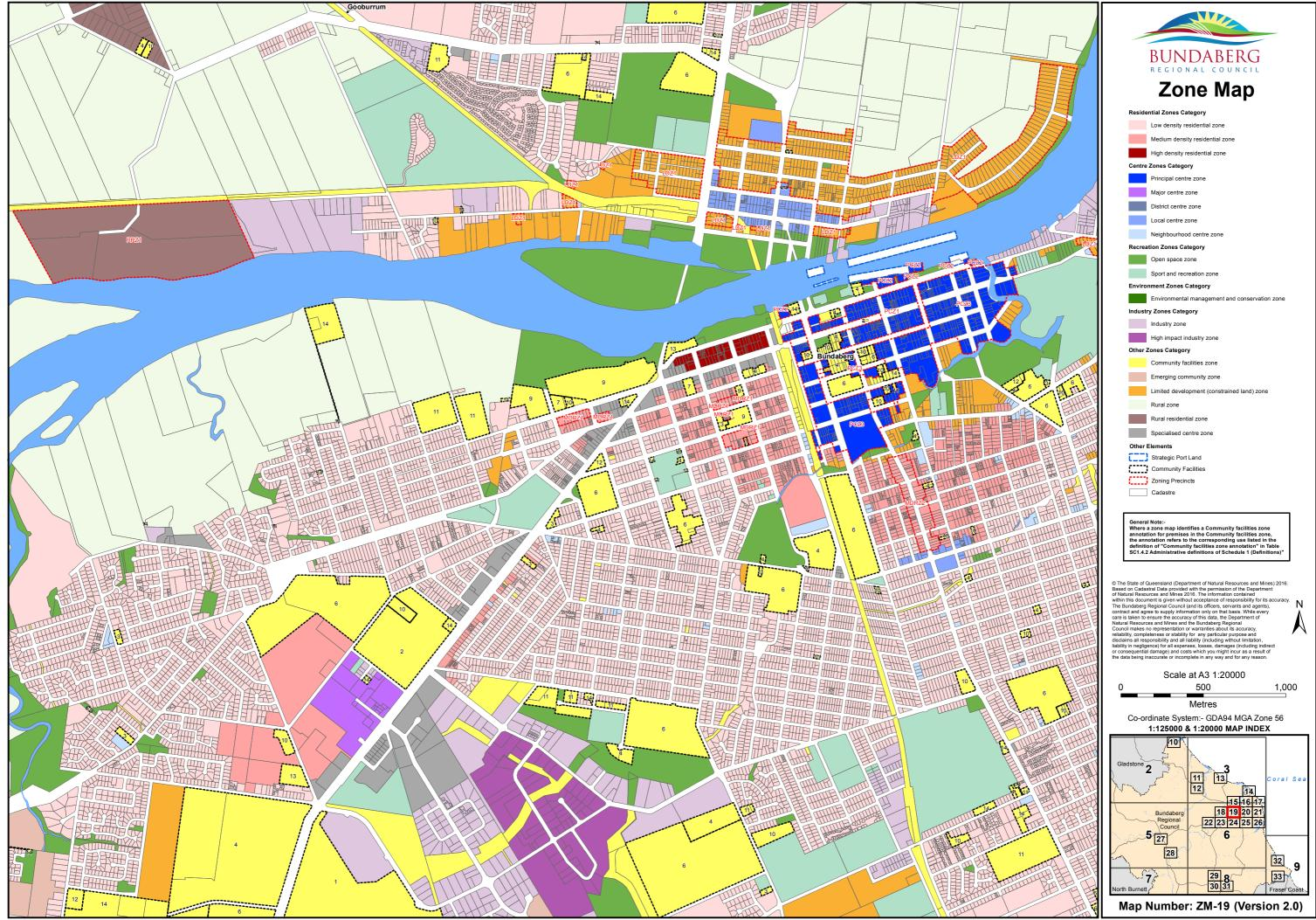


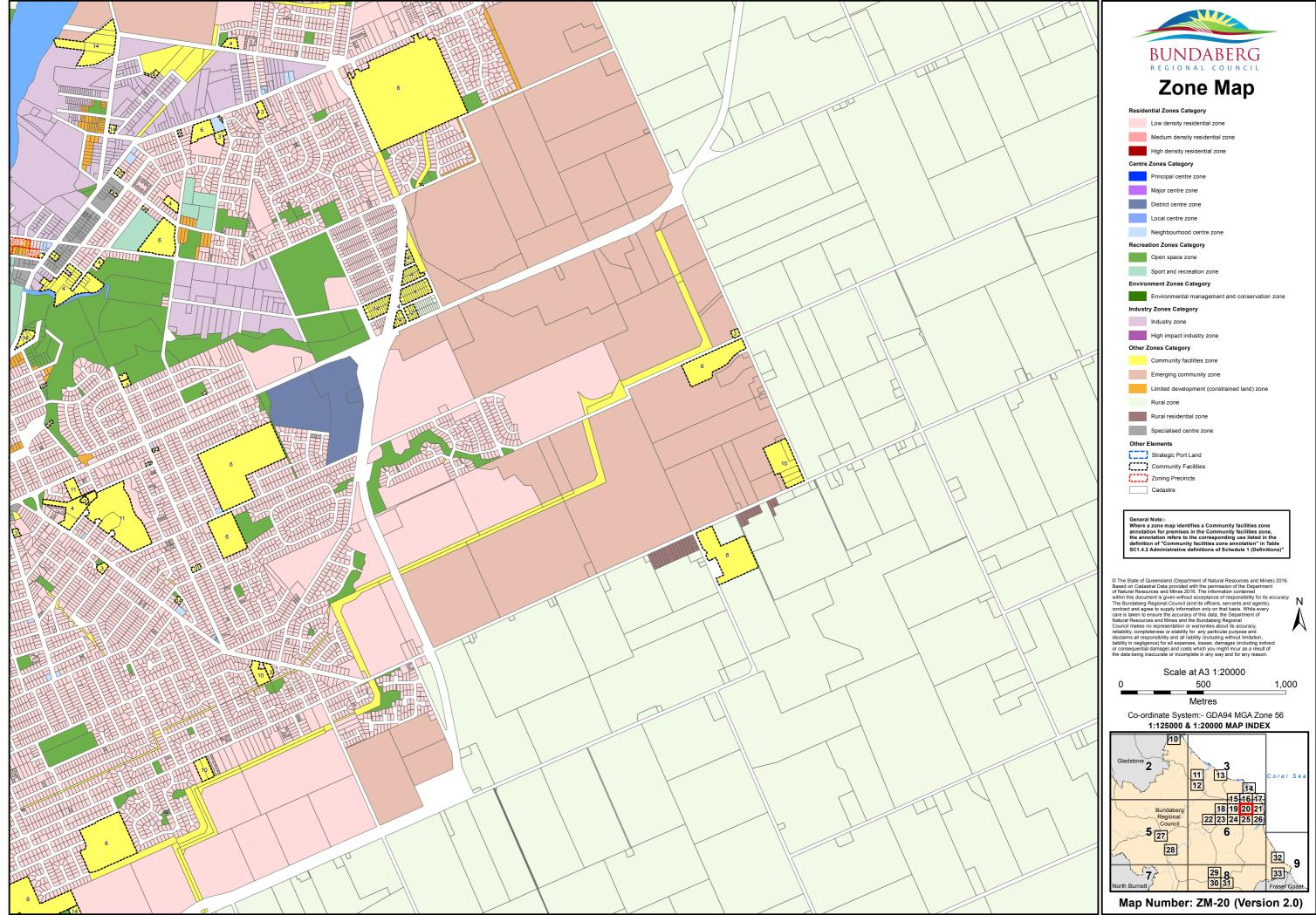


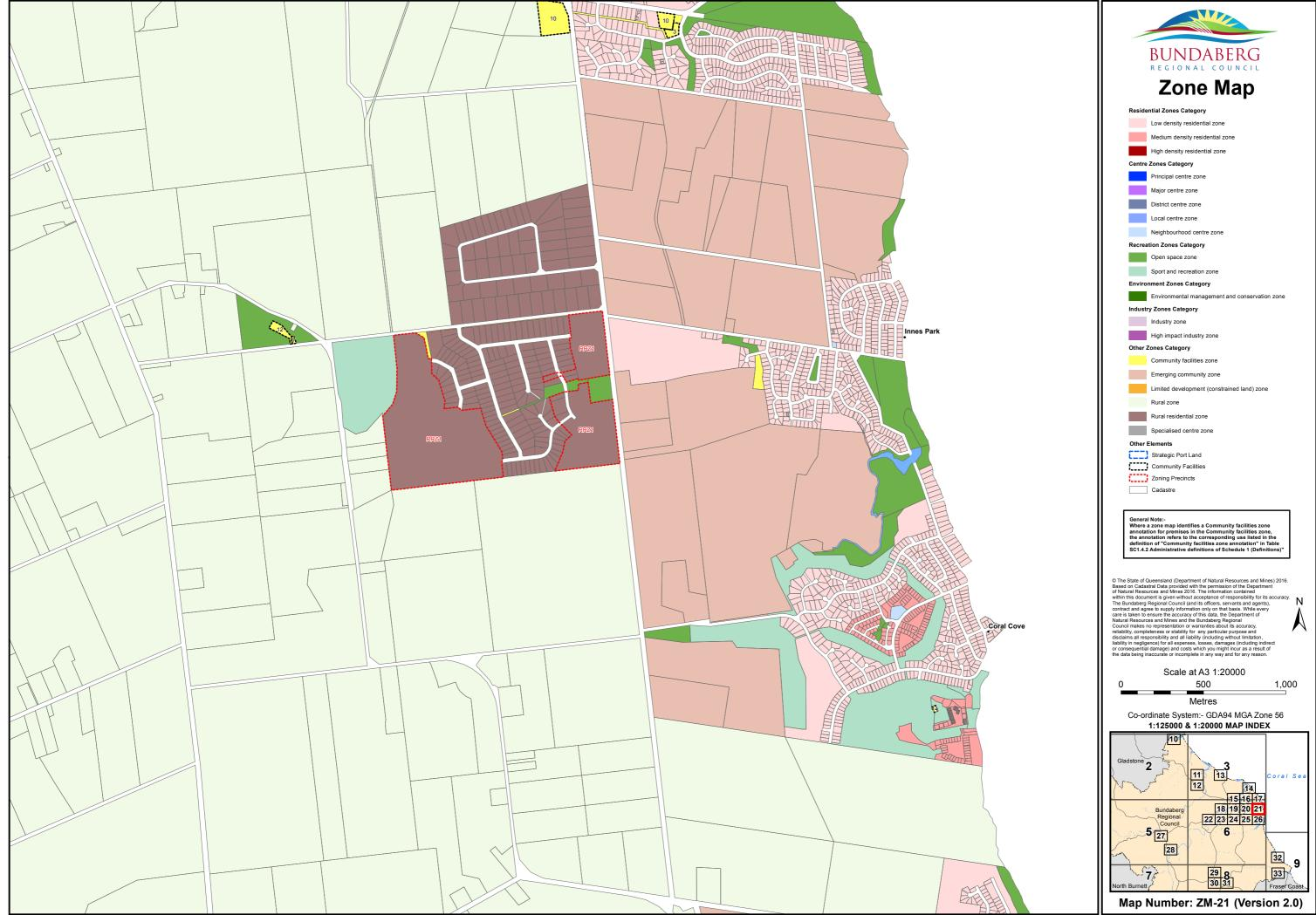


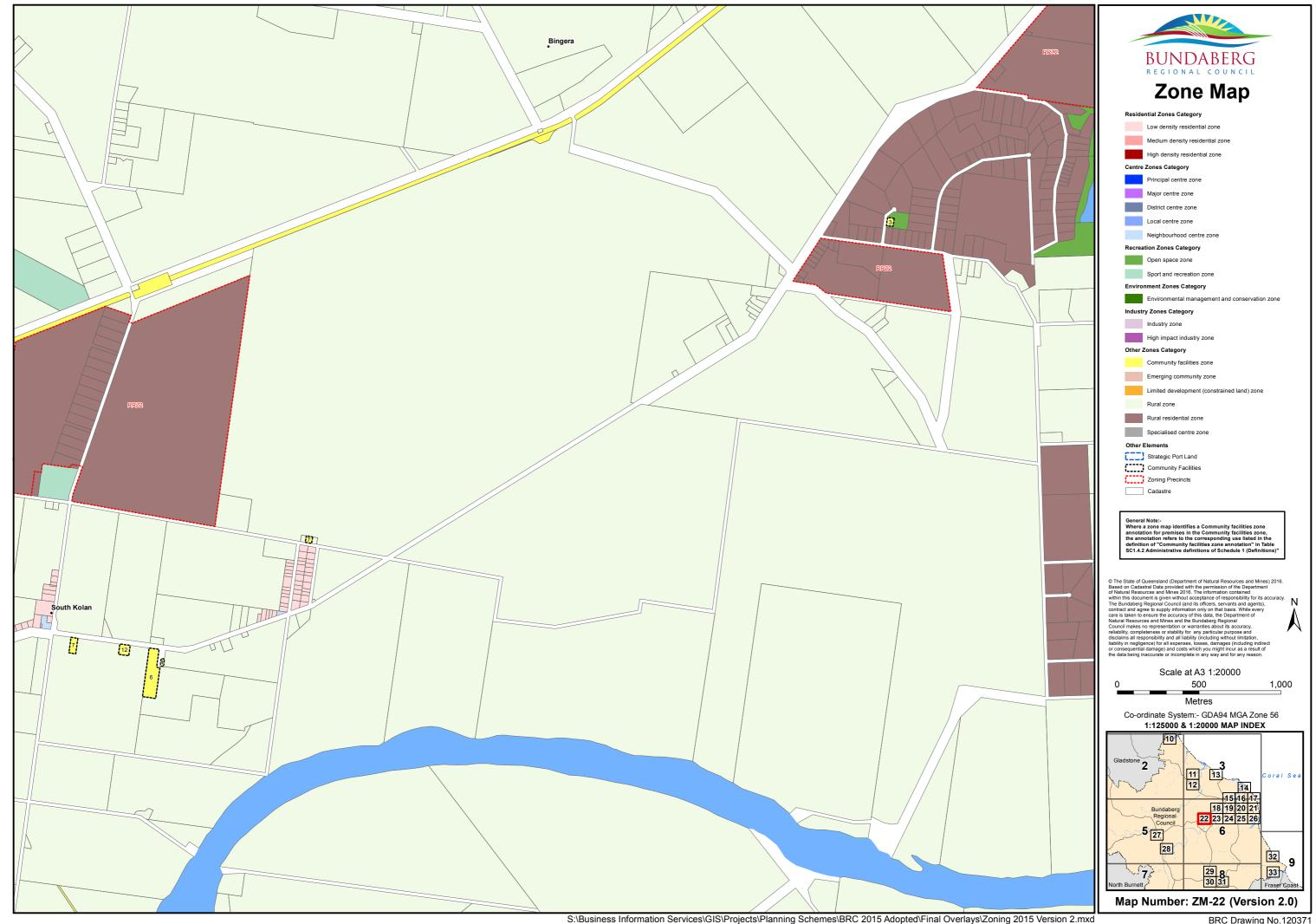


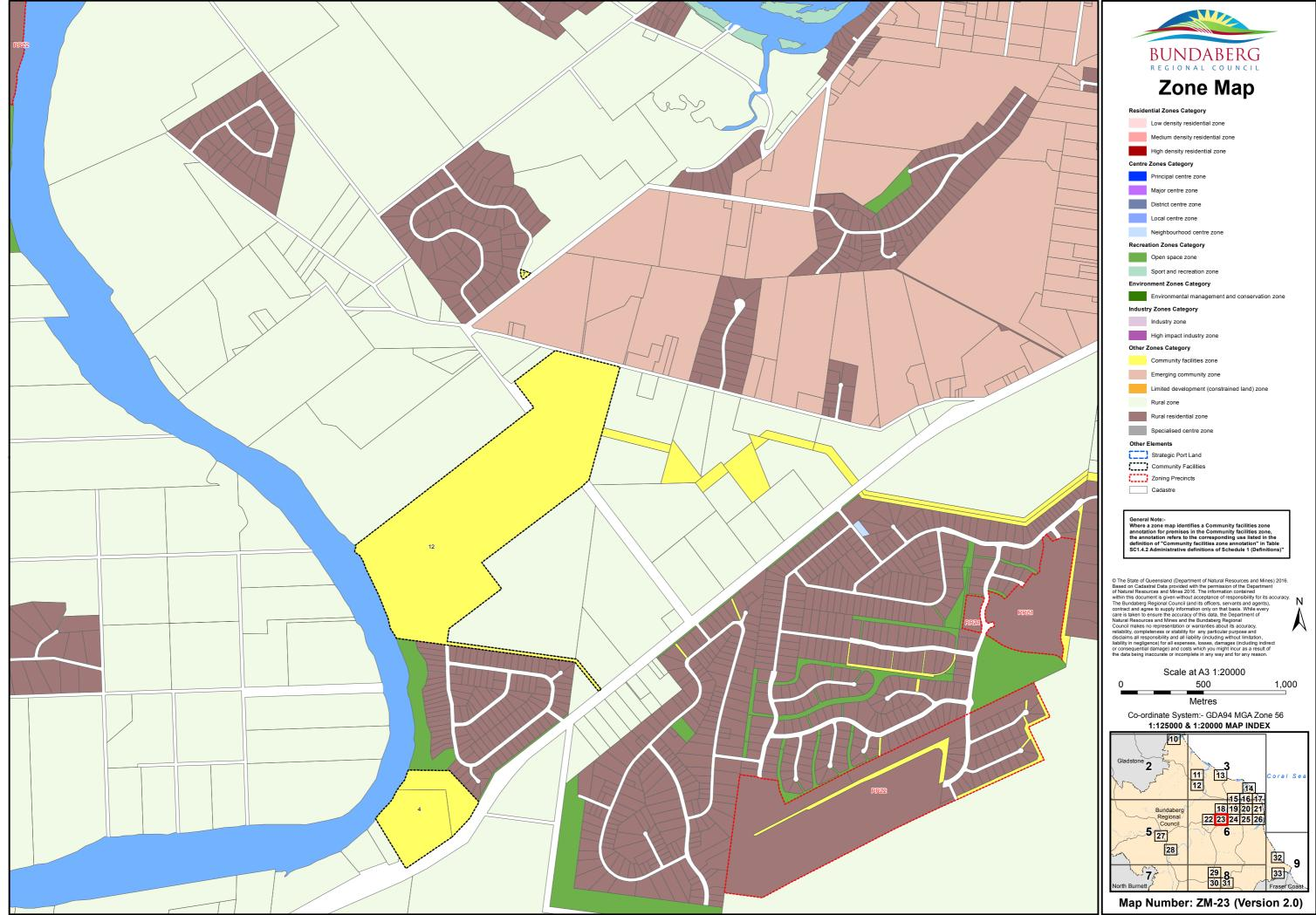


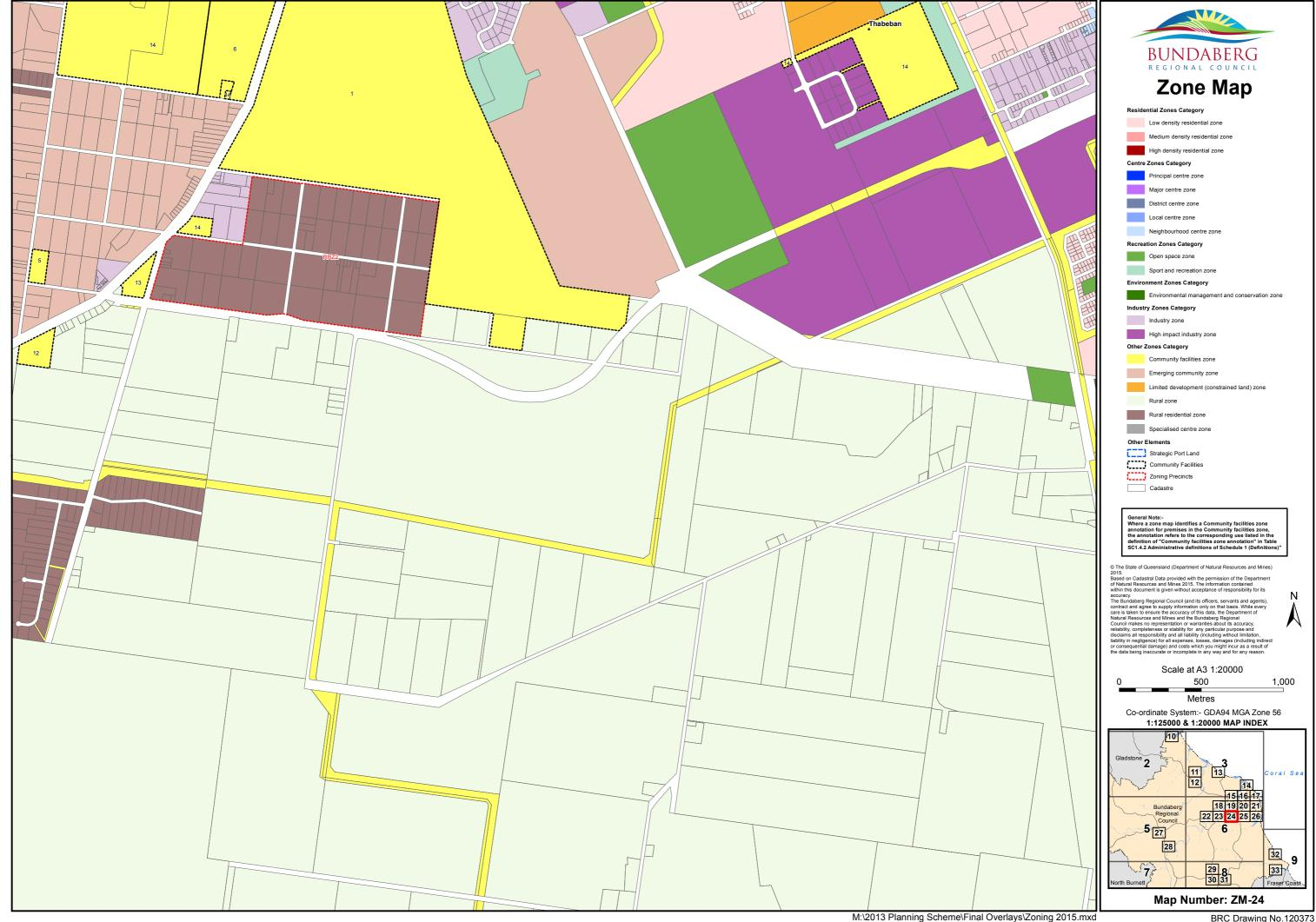


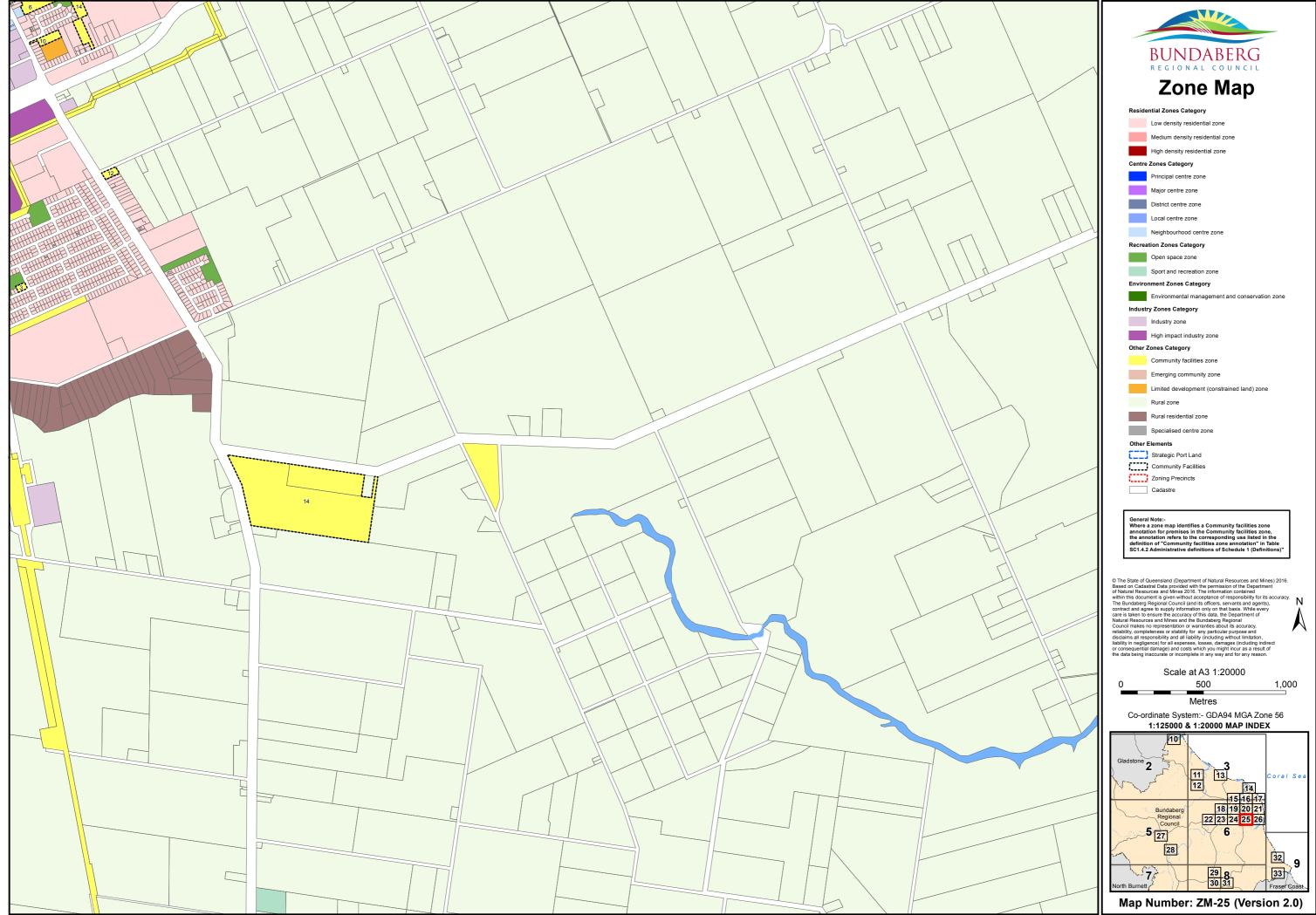


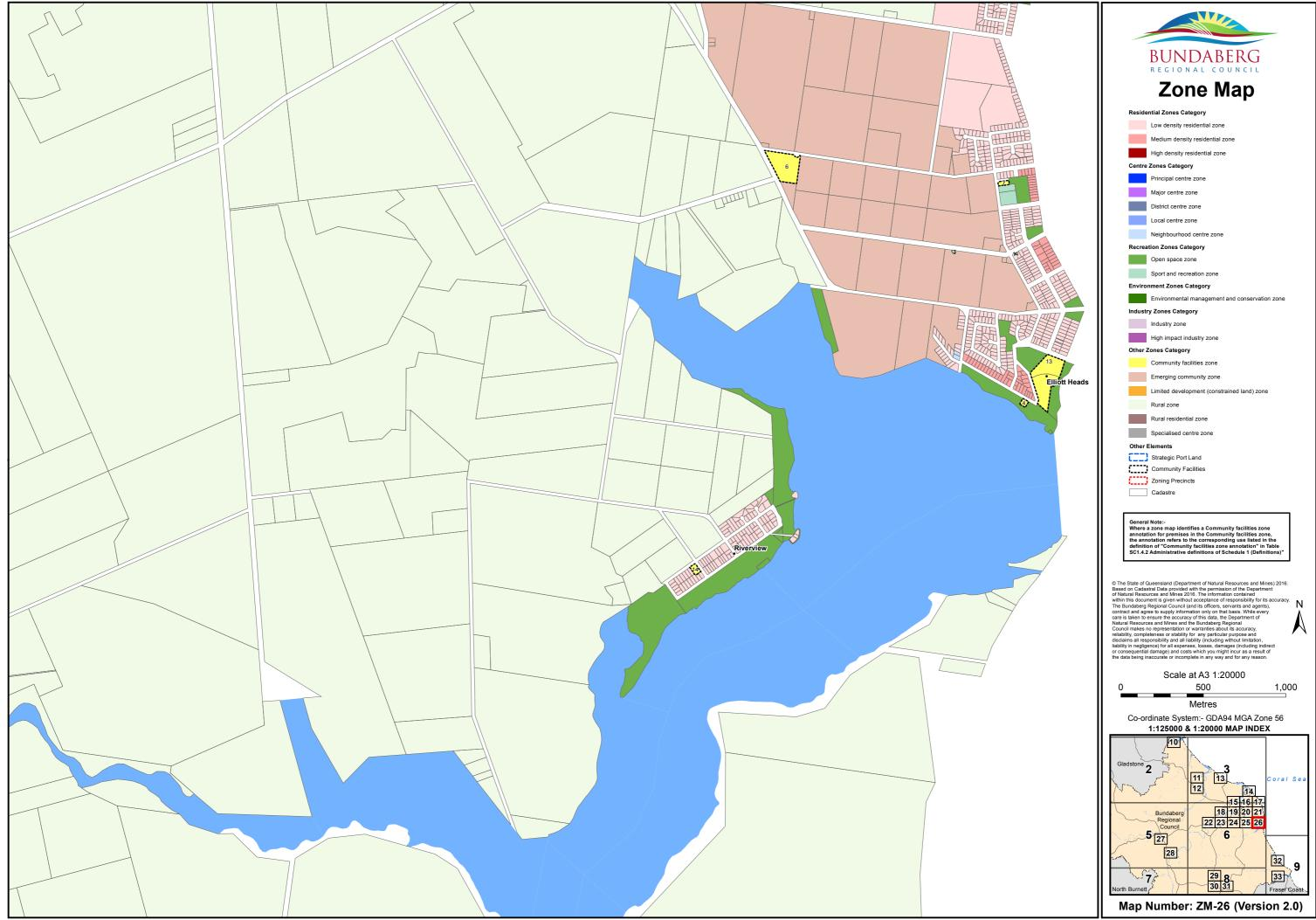


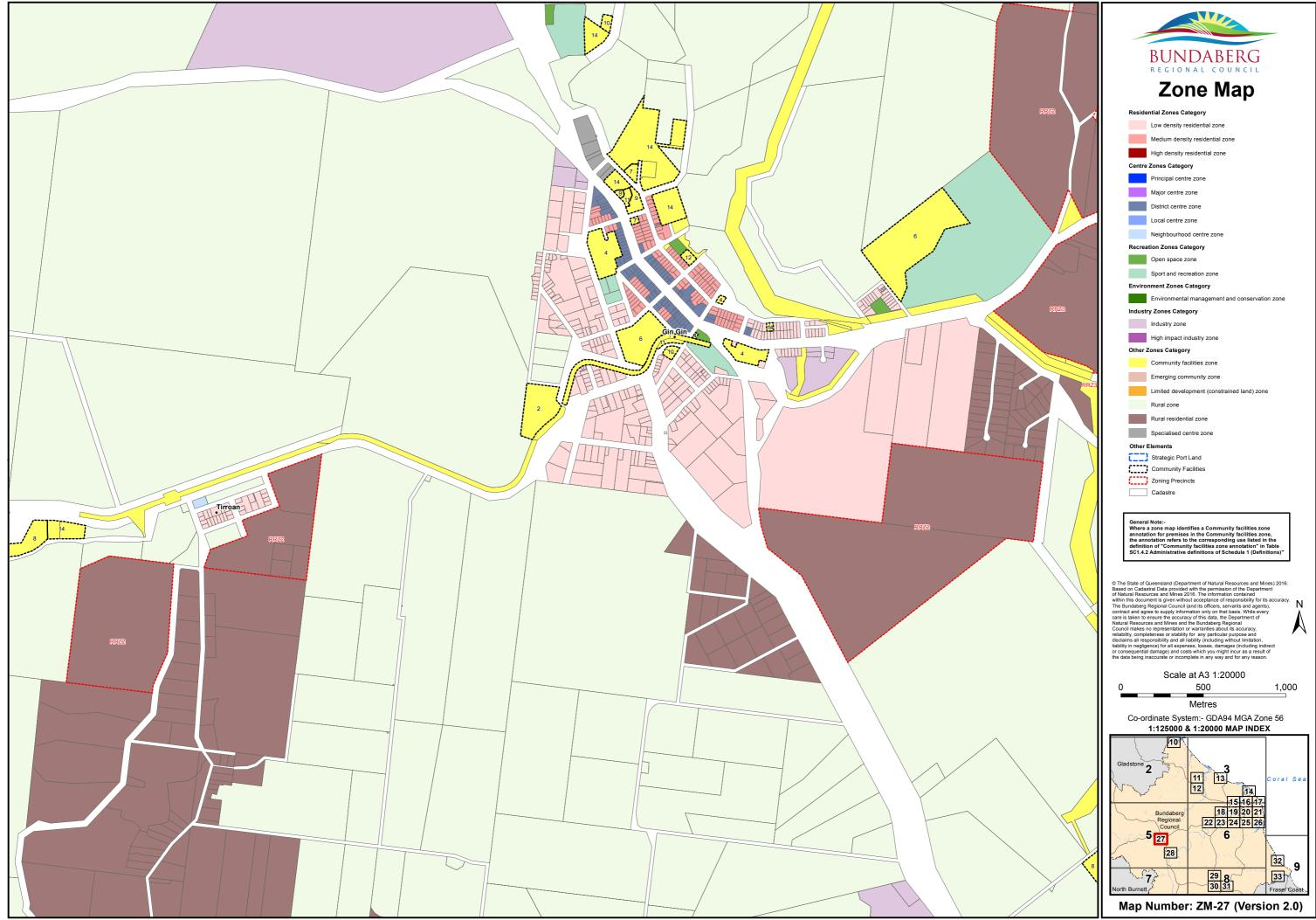


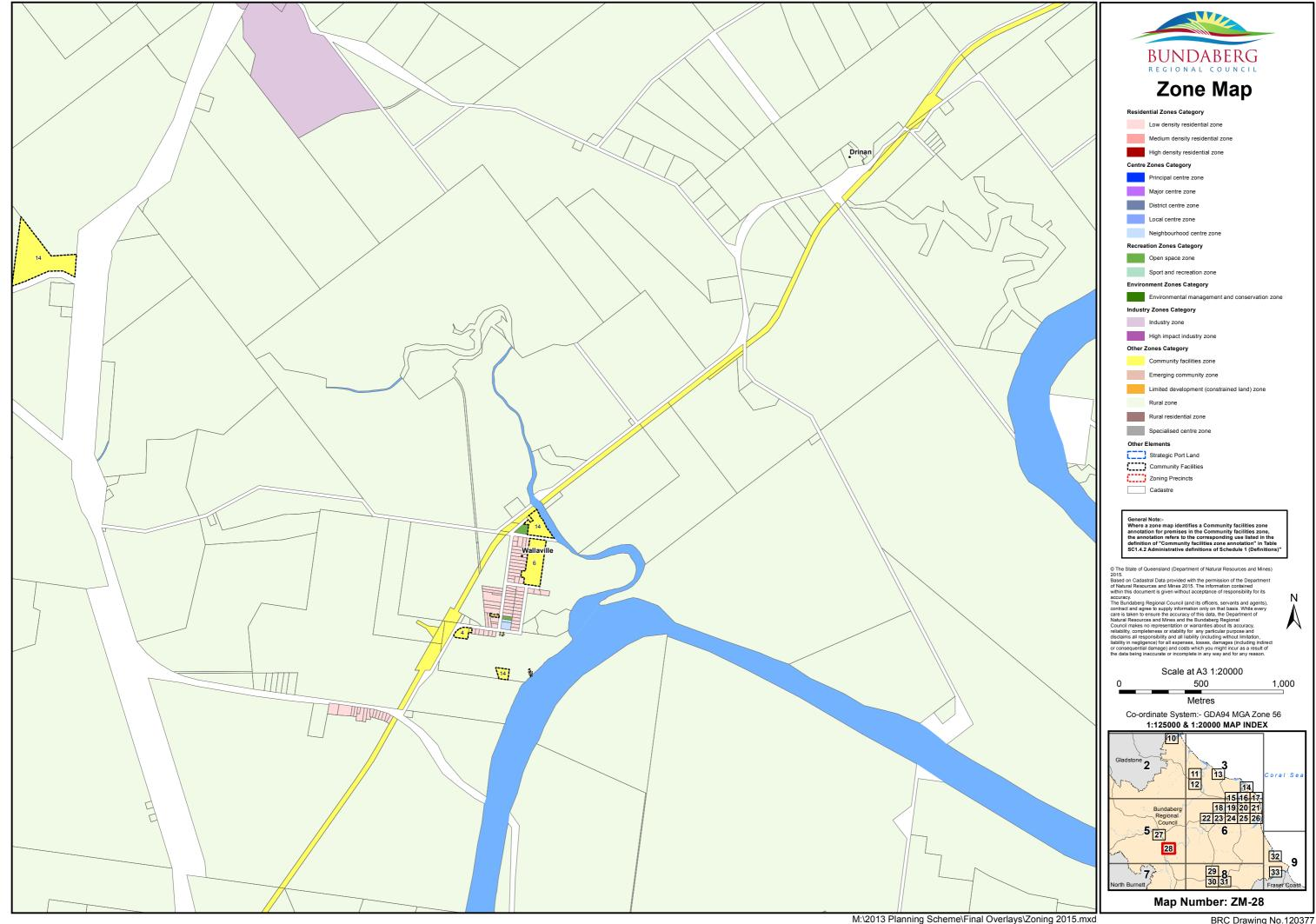




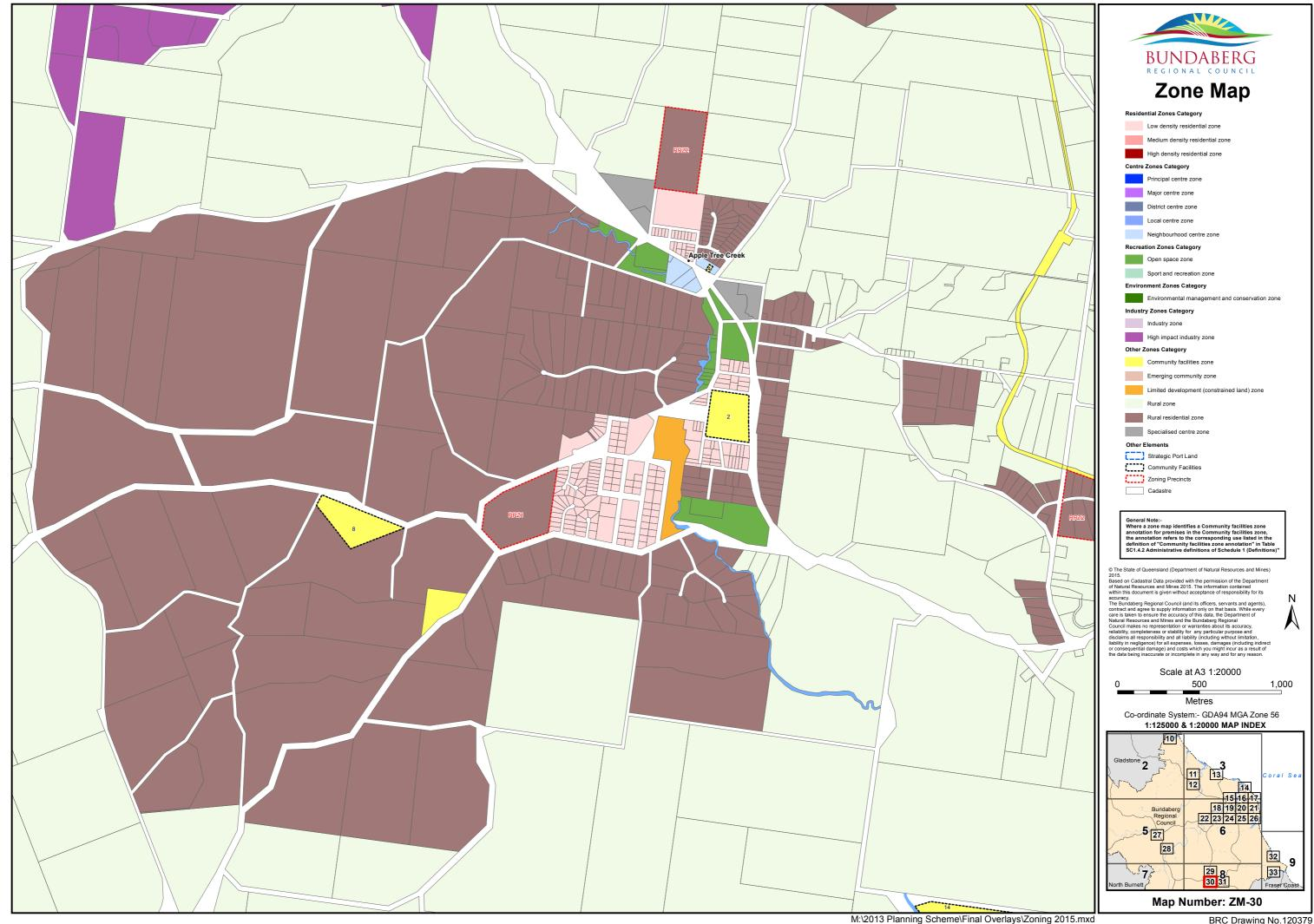


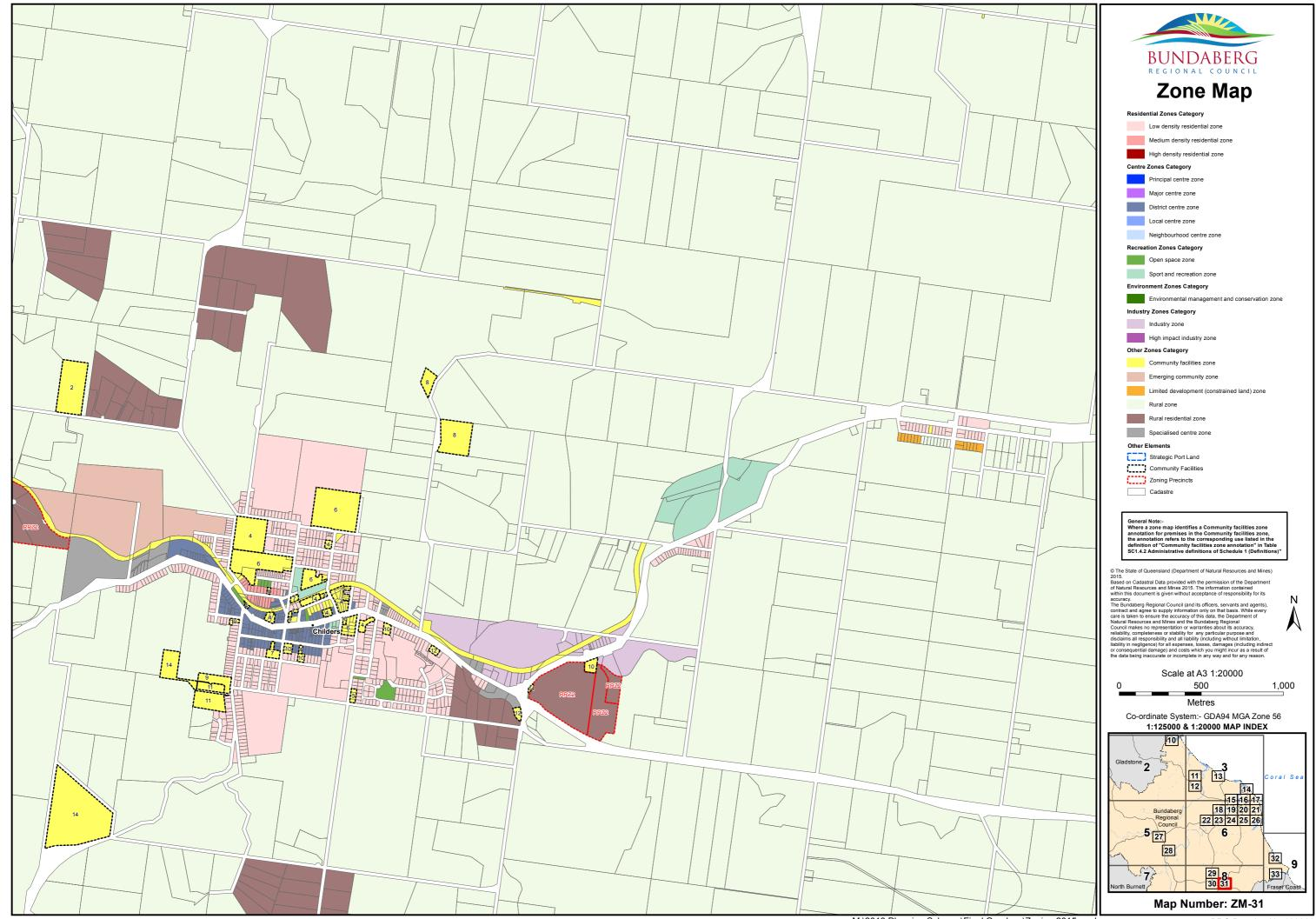




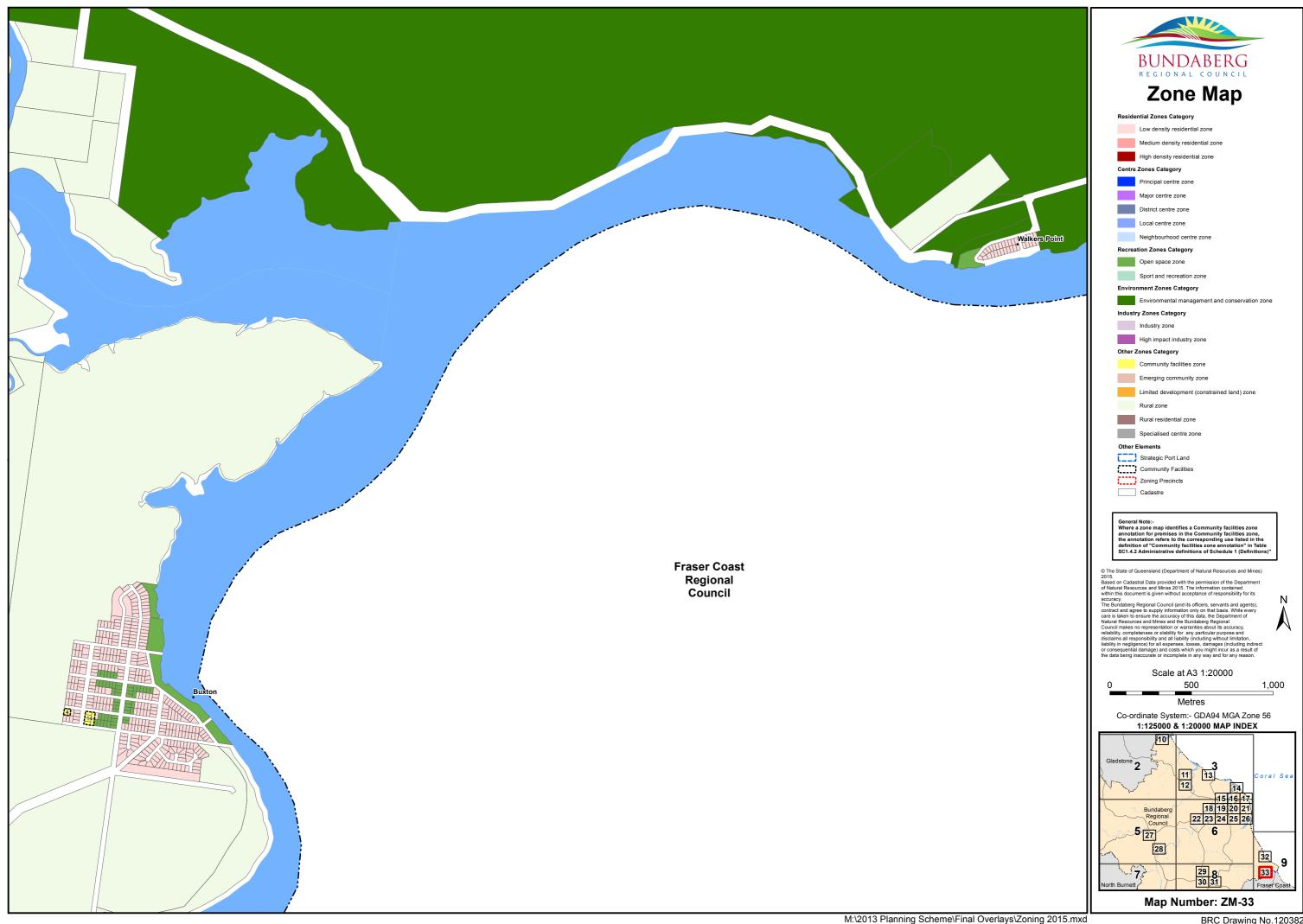








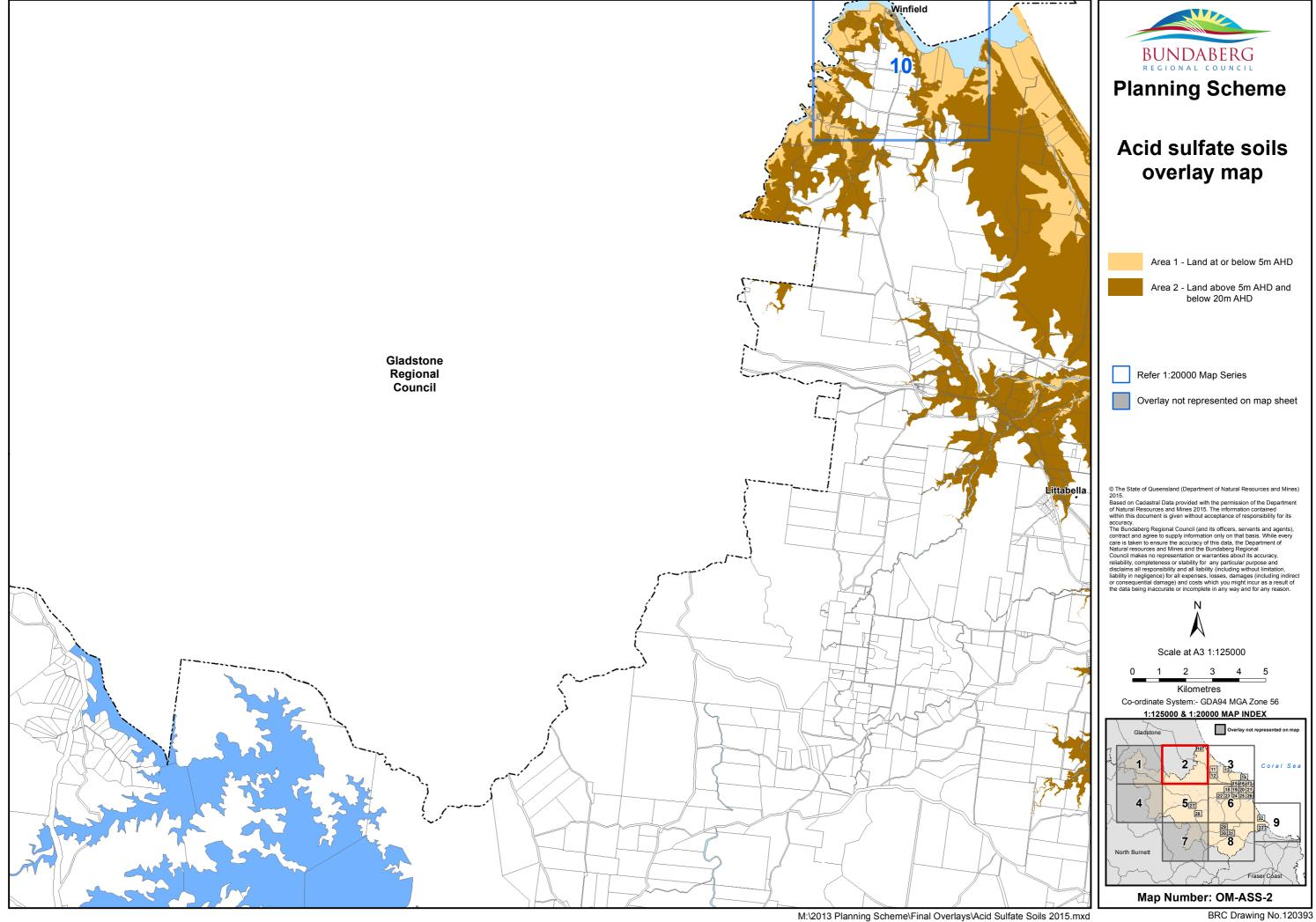


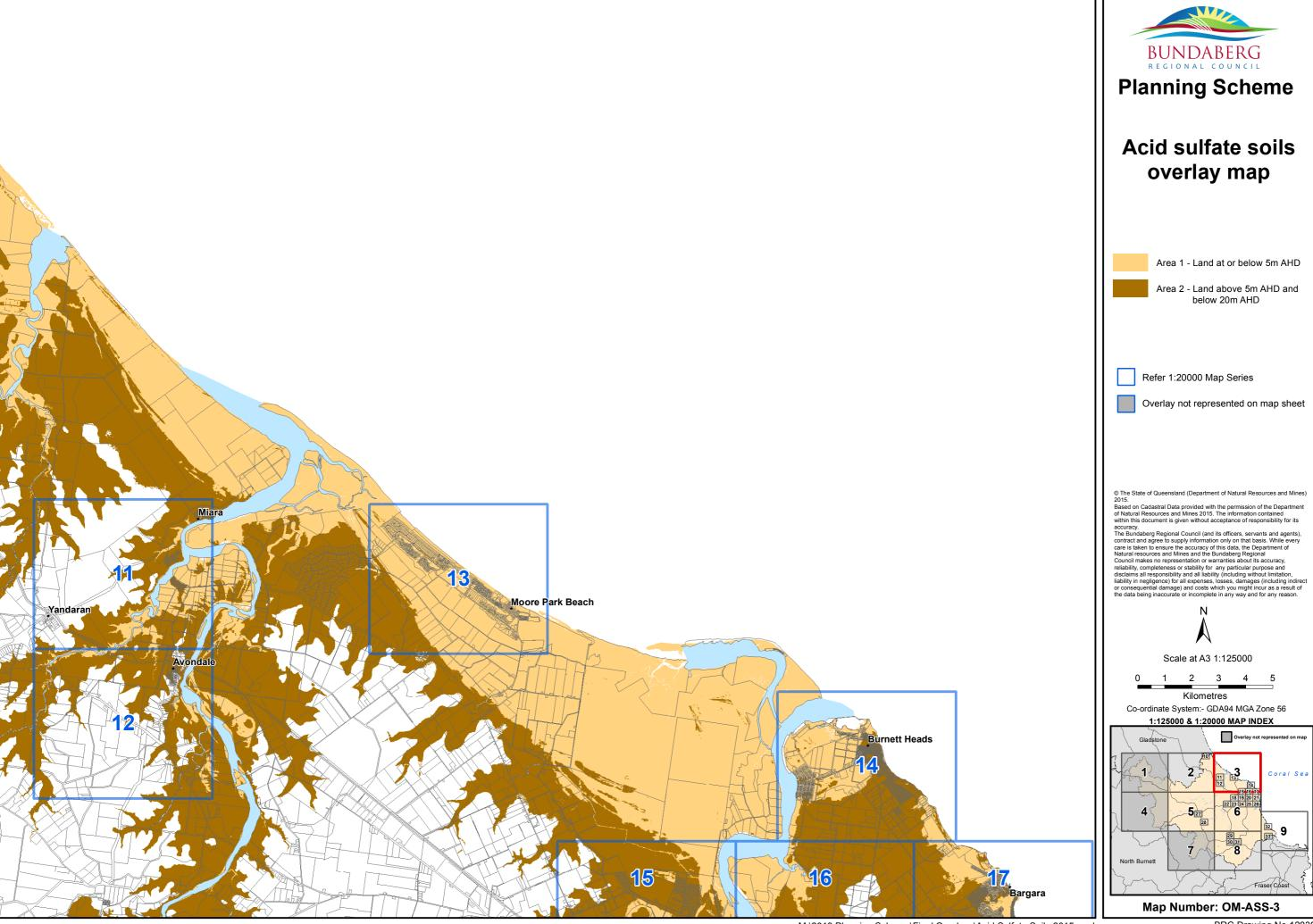


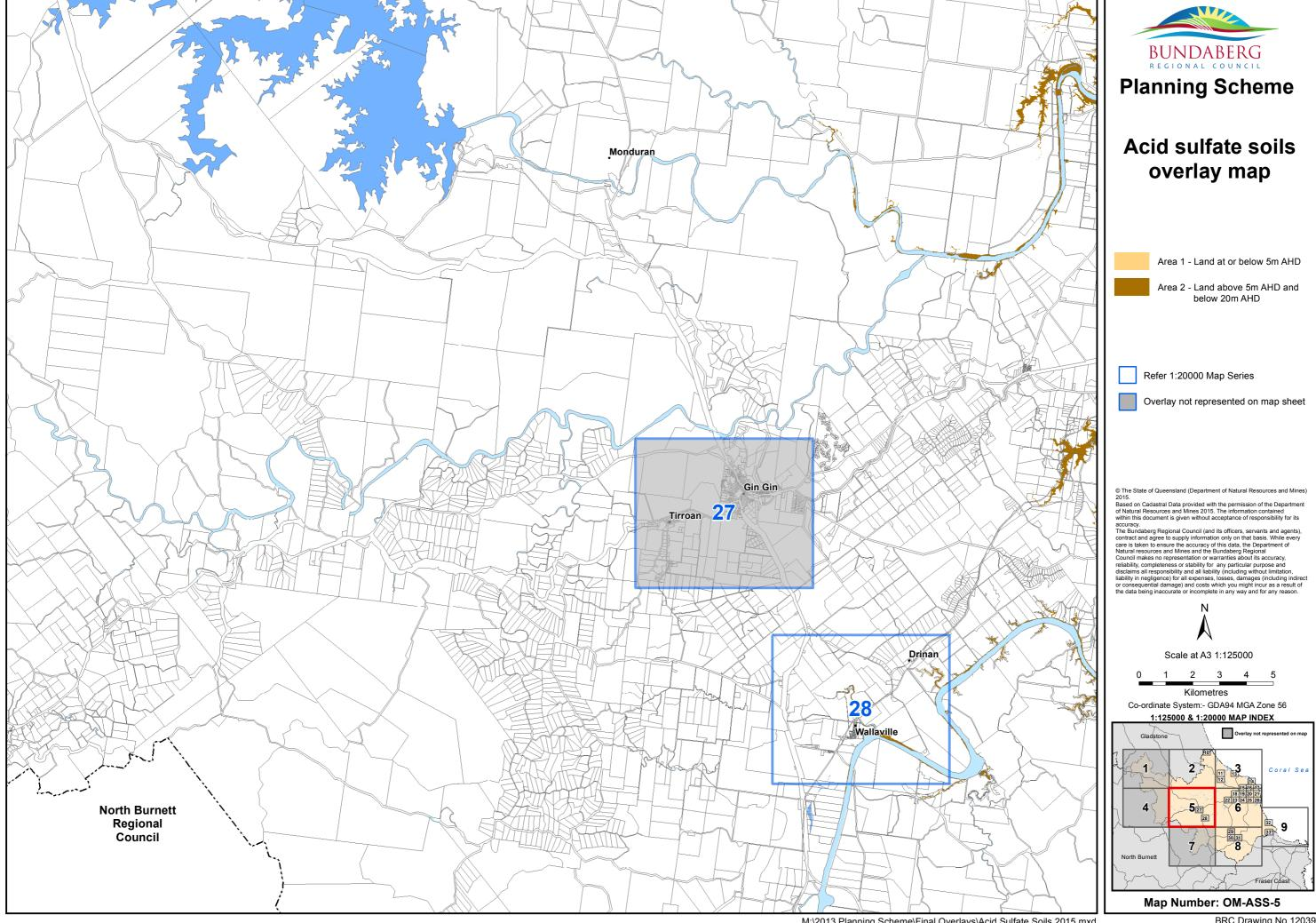


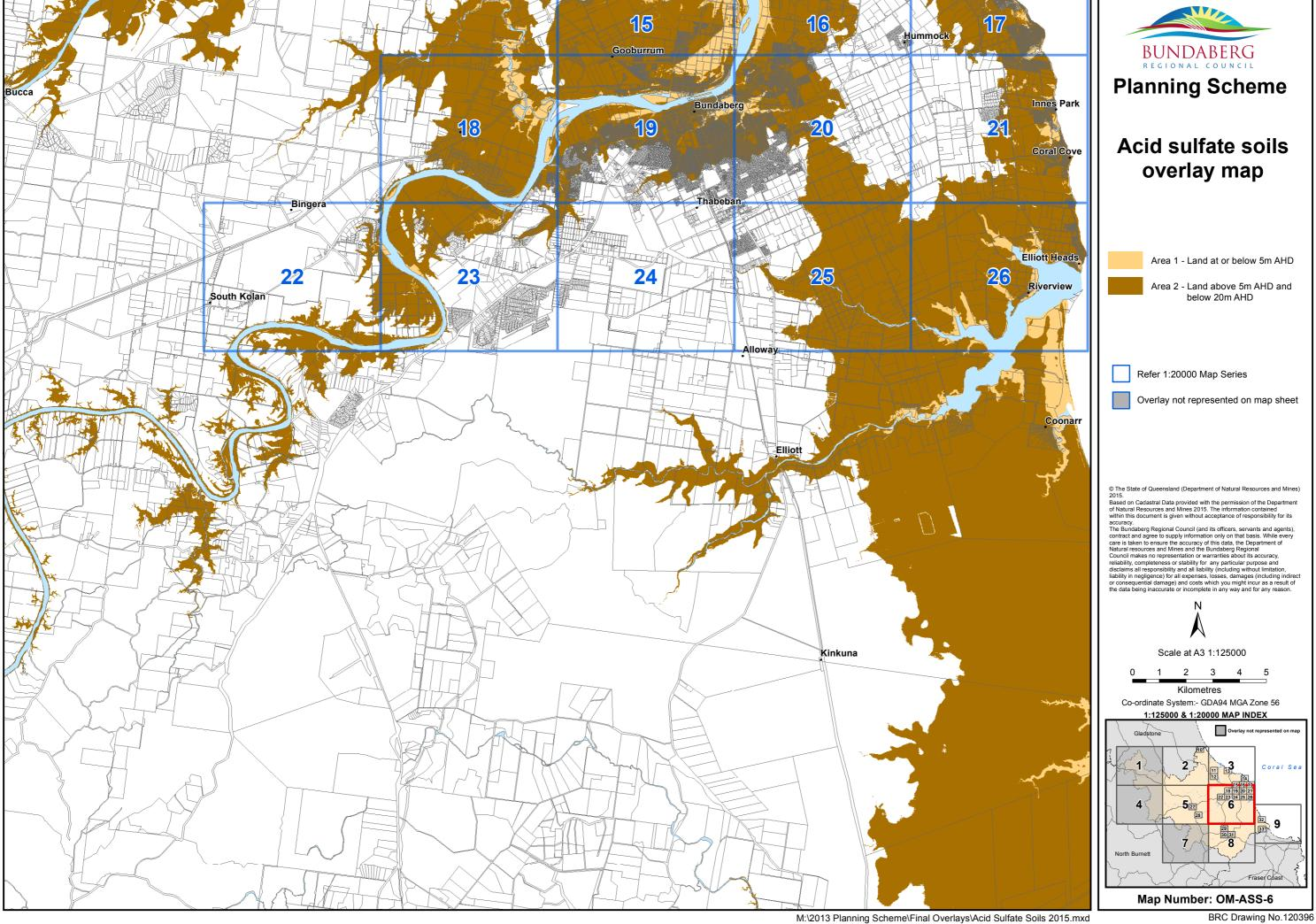
SC2.2 Overlay maps

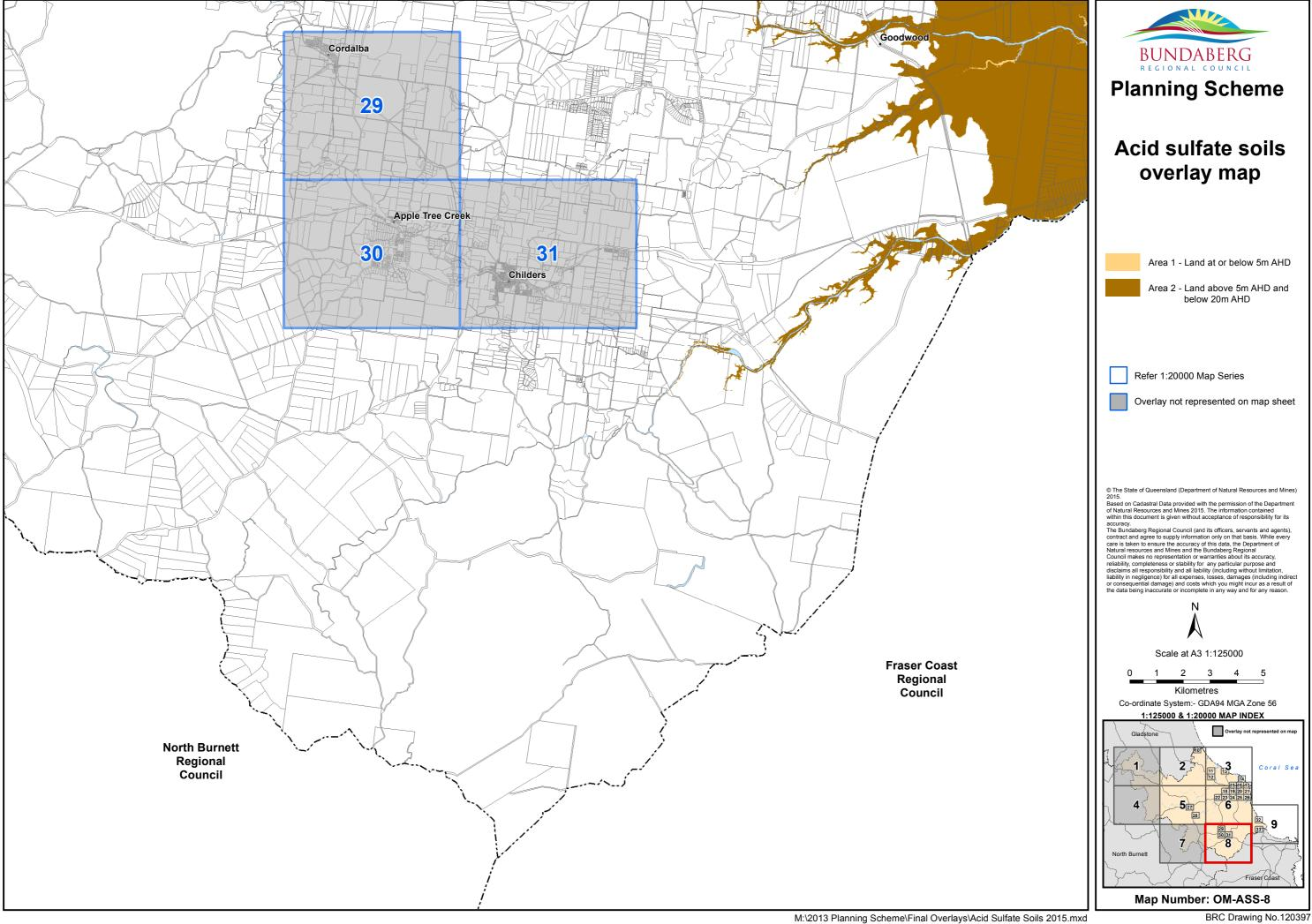
This page has been intentionally left blank

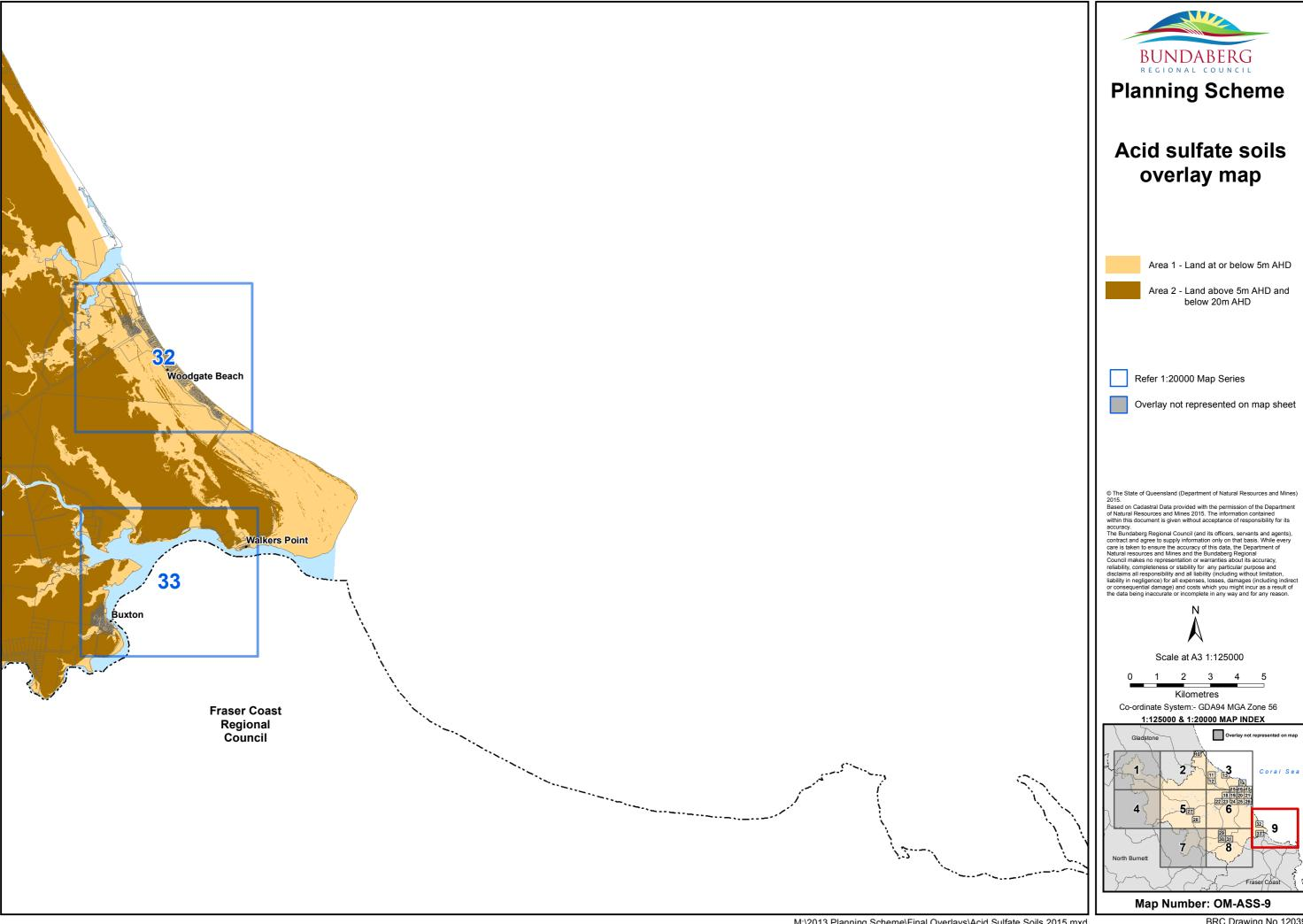


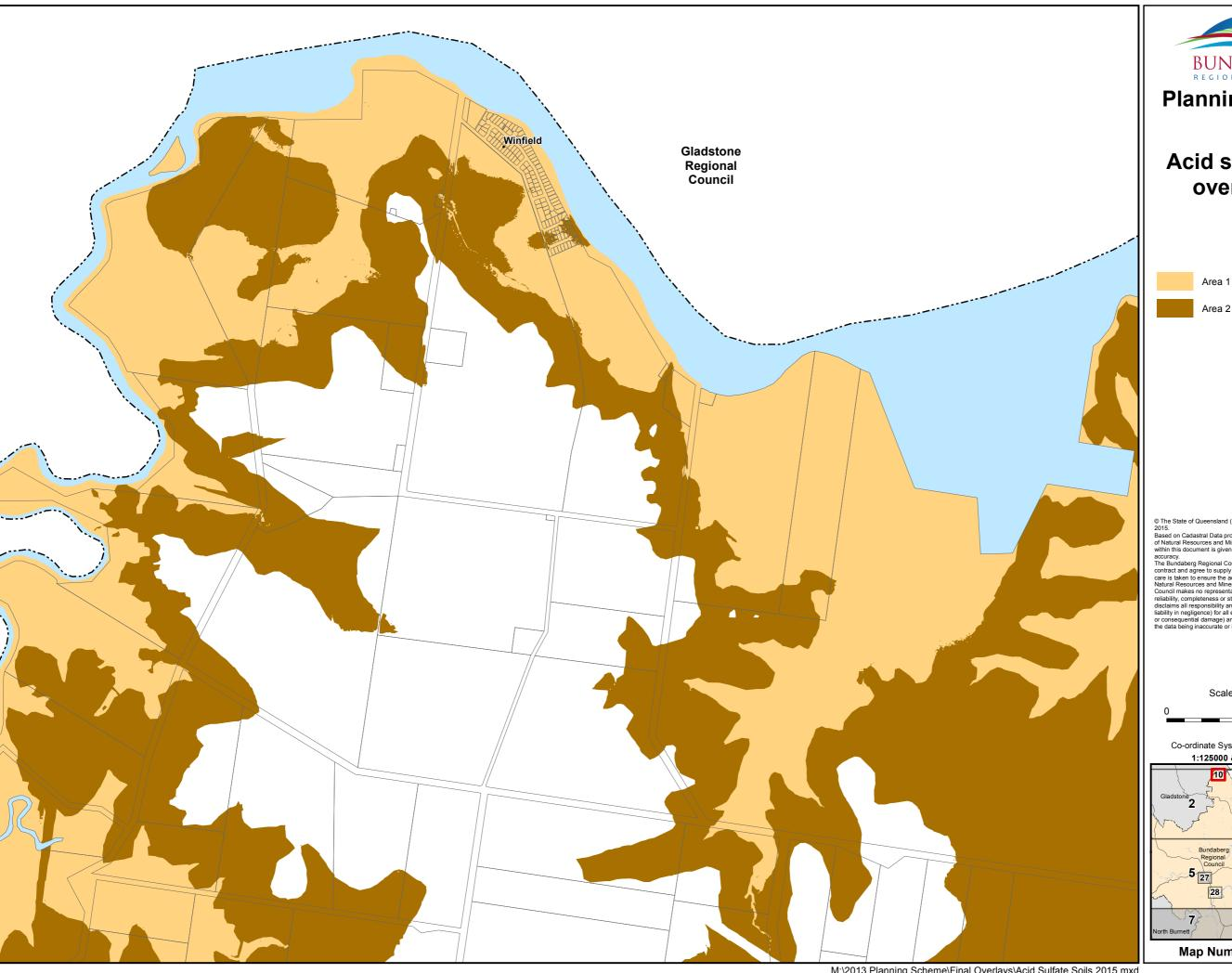














Acid sulfate soils overlay map

Area 1 - Land at or below 5m AHD

Area 2 - Land above 5m AHD and below 20m AHD

© The State of Queensland (Department of Natural Resources and Mines) 2015.

Based on Cadastral Data provided with the permission of the Department of Natural Resources and Mines 2015. The information contained within this document is given without acceptance of responsibility for its accuracy.

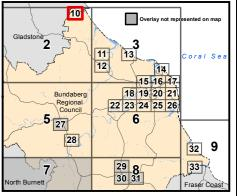
The Bundaberg Regional Council (and its officers, servants and agents), contract and agree to supply information only on that basis. While every care is taken to ensure the accuracy of this data, the Department of Natural Resources and Mines and the Bundaberg Regional Council makes no representation or warranties about its accuracy, reliability, completeness or stability for any particular purpose and disclaims all responsibility and all liability (including without limitation, liability in negligence) for all expenses, losses, damages (including indirect or consequential damage) and costs which you might incur as a result of the data being inaccurate or incomplete in any way and for any reason.



Scale at A3 1:20000

500 1,000 Metres

Co-ordinate System:- GDA94 MGA Zone 56 1:125000 & 1:20000 MAP INDEX





Area 1 - Land at or below 5m AHD

Area 2 - Land above 5m AHD and below 20m AHD

© The State of Queensland (Department of Natural Resources and Mines) 2015.

Based on Cadastral Data provided with the permission of the Department of Natural Resources and Mines 2015. The information contained within this document is given without acceptance of responsibility for its accuracy.

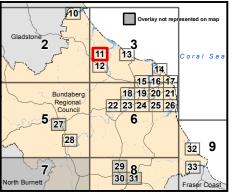
The Bundaberg Regional Council (and its officers, servants and agents), contract and agree to supply information only on that basis. While every care is taken to ensure the accuracy of this data, the Department of Natural Resources and Mines and the Bundaberg Regional Council makes no representation or warranties about its accuracy, reliability, completeness or stability for any particular purpose and disclaims all responsibility and all liability (including without limitation, liability in negligence) for all expenses, losses, damages (including indirect or consequential damage) and costs which you might incur as a result of the data being inaccurate or incomplete in any way and for any reason.

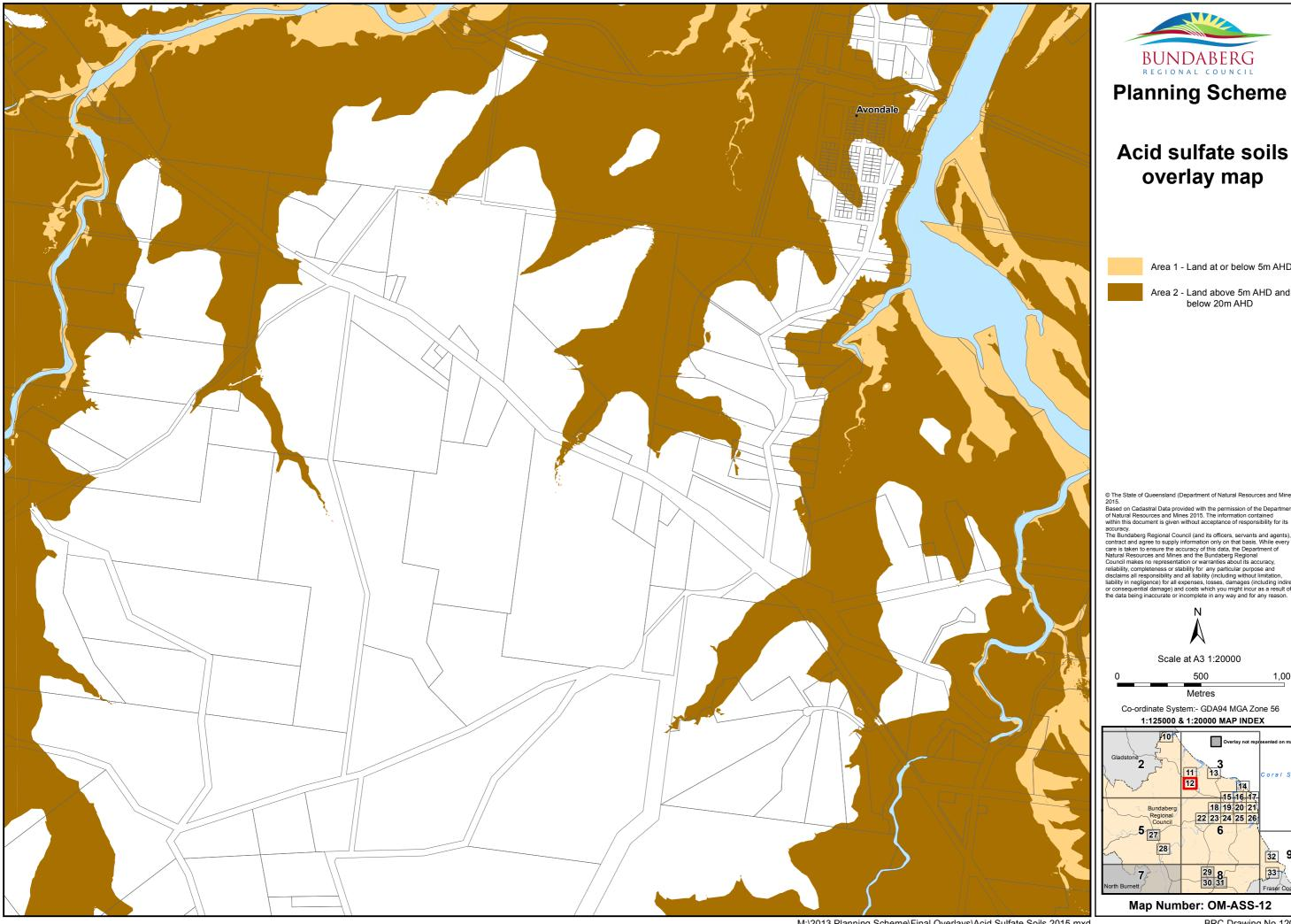


Scale at A3 1:20000

1,000 Metres

Co-ordinate System:- GDA94 MGA Zone 56 1:125000 & 1:20000 MAP INDEX





Scale at A3 1:20000

Metres

Co-ordinate System:- GDA94 MGA Zone 56 1:125000 & 1:20000 MAP INDEX

11 12

15 16 17 18 19 20 21 22 23 24 25 26

29 **8** 30 31

Map Number: OM-ASS-12

BUNDABERG REGIONAL COUNCIL

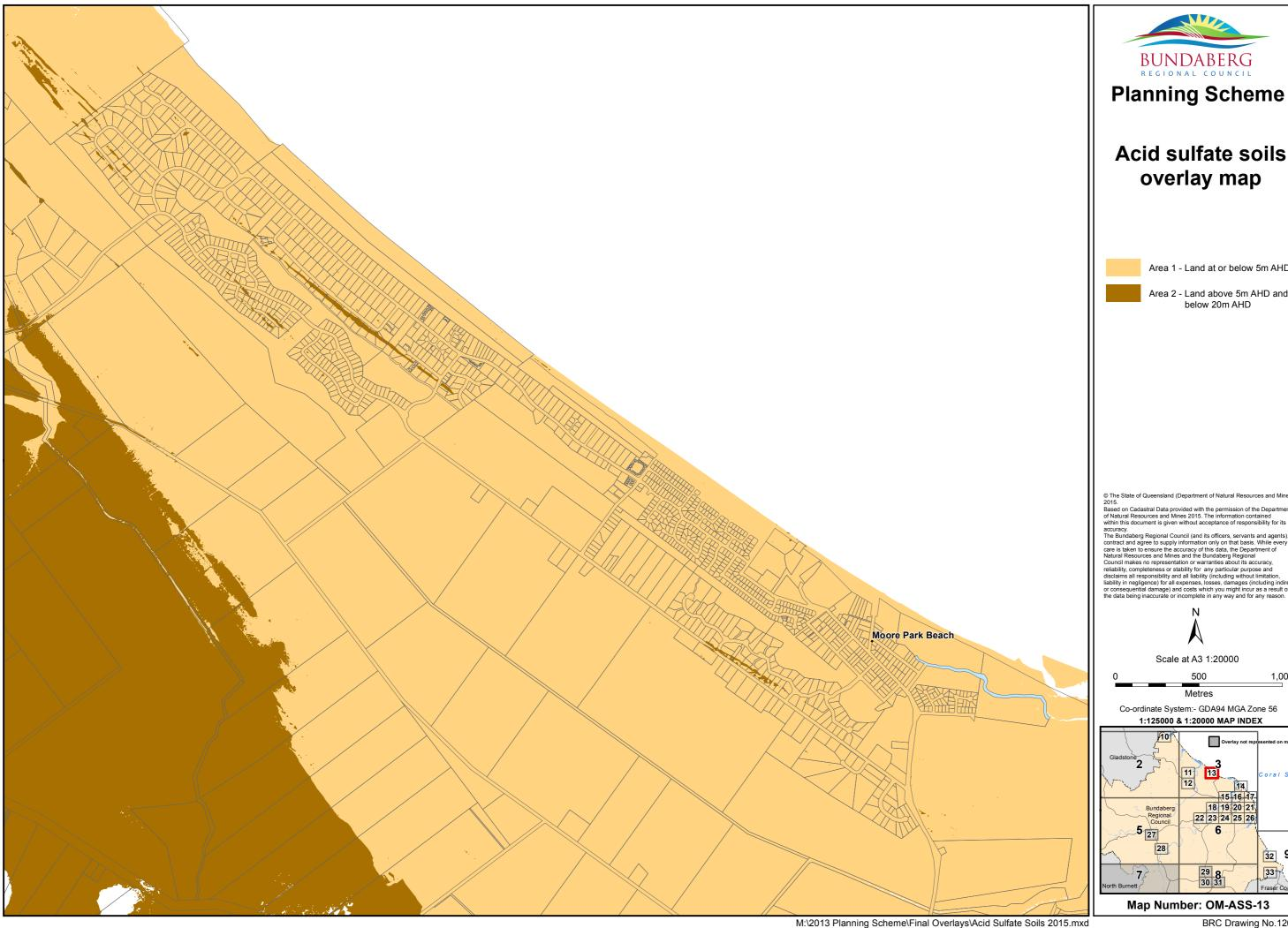
overlay map

Area 1 - Land at or below 5m AHD

Area 2 - Land above 5m AHD and below 20m AHD

32 9 33 Fraser Co

1,000





Area 1 - Land at or below 5m AHD

Area 2 - Land above 5m AHD and below 20m AHD

© The State of Queensland (Department of Natural Resources and Mines) 2015.

Based on Cadastral Data provided with the permission of the Department of Natural Resources and Mines 2015. The information contained within this document is given without acceptance of responsibility for its accuracy.

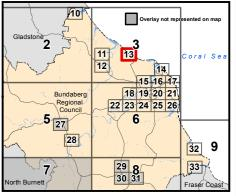
The Bundaberg Regional Council (and its officers, servants and agents), contract and agree to supply information only on that basis. While every care is taken to ensure the accuracy of this data, the Department of Natural Resources and Mines and the Bundaberg Regional Council makes no representation or warranties about its accuracy, reliability, completeness or stability for any particular purpose and disclaims all responsibility and all liability (including without limitation, liability in negligence) for all expenses, losses, damages (including indirect or consequential damage) and costs which you might incur as a result of the data being inaccurate or incomplete in any way and for any reason.

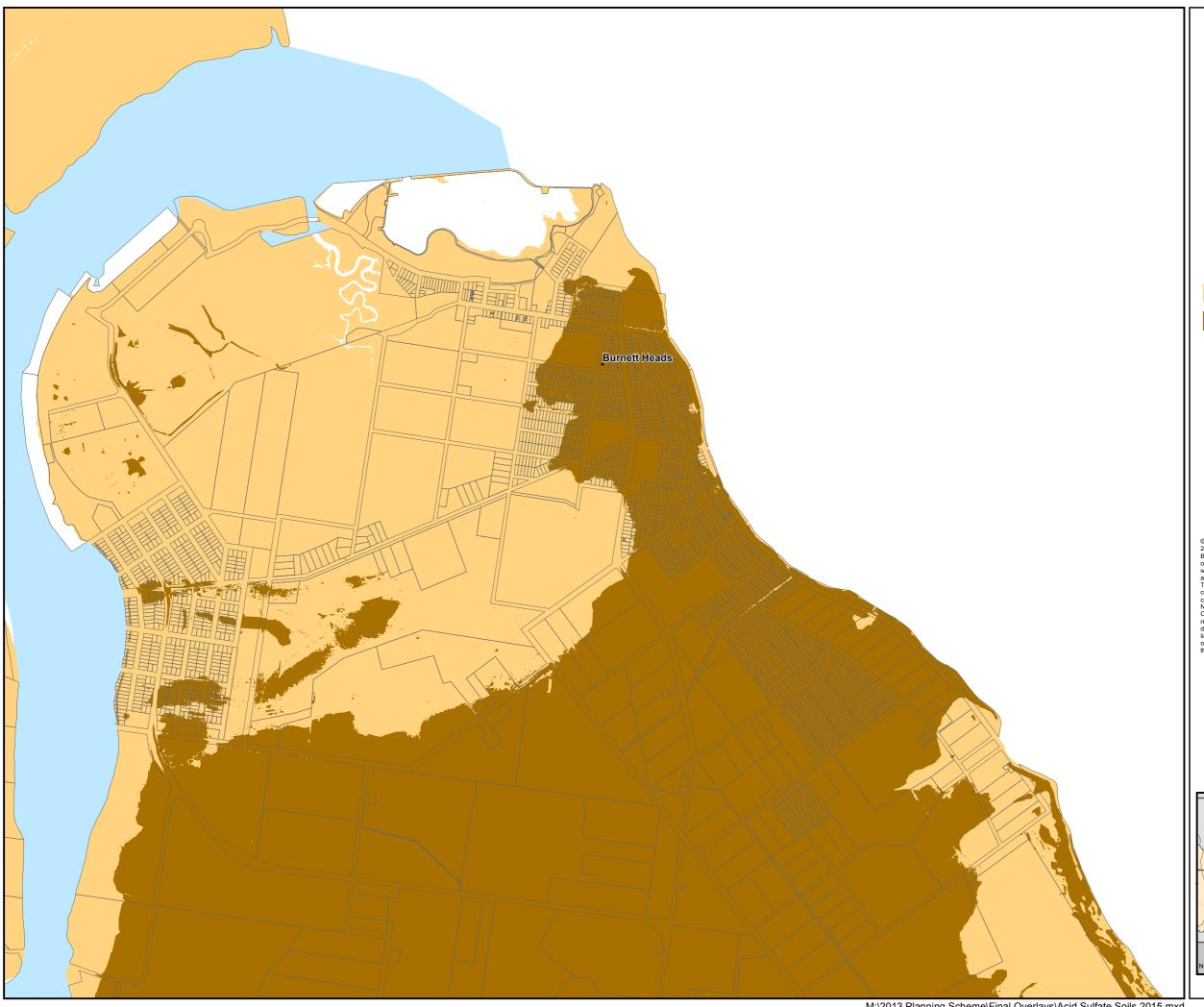


Scale at A3 1:20000

1,000 Metres

Co-ordinate System:- GDA94 MGA Zone 56 1:125000 & 1:20000 MAP INDEX







Area 1 - Land at or below 5m AHD

Area 2 - Land above 5m AHD and below 20m AHD

© The State of Queensland (Department of Natural Resources and Mines) 2015.

Based on Cadastral Data provided with the permission of the Department of Natural Resources and Mines 2015. The information contained within this document is given without acceptance of responsibility for its accuracy.

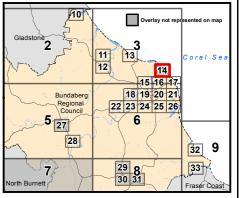
The Bundaberg Regional Council (and its officers, servants and agents), contract and agree to supply information only on that basis. While every care is taken to ensure the accuracy of this data, the Department of Natural Resources and Mines and the Bundaberg Regional Council makes no representation or warranties about its accuracy, reliability, completeness or stability for any particular purpose and disclaims all responsibility and all liability (including without limitation, liability in negligence) for all expenses, losses, damages (including indirect or consequential damage) and costs which you might incur as a result of the data being inaccurate or incomplete in any way and for any reason.



Scale at A3 1:20000

1,000 Metres

Co-ordinate System:- GDA94 MGA Zone 56 1:125000 & 1:20000 MAP INDEX







Acid sulfate soils overlay map

Area 1 - Land at or below 5m AHD

Area 2 - Land above 5m AHD and below 20m AHD

© The State of Queensland (Department of Natural Resources and Mines) 2015.

Based on Cadastral Data provided with the permission of the Department of Natural Resources and Mines 2015. The information contained within this document is given without acceptance of responsibility for its accuracy.

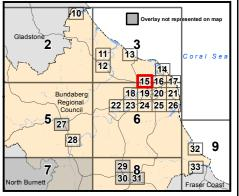
The Bundaberg Regional Council (and its officers, servants and agents), contract and agree to supply information only on that basis. While every care is taken to ensure the accuracy of this data, the Department of Natural Resources and Mines and the Bundaberg Regional Council makes no representation or warranties about its accuracy, reliability, completeness or stability for any particular purpose and disclaims all responsibility and all liability (including without limitation, liability in negligence) for all expenses, losses, damages (including indirect or consequential damage) and costs which you might incur as a result of the data being inaccurate or incomplete in any way and for any reason.

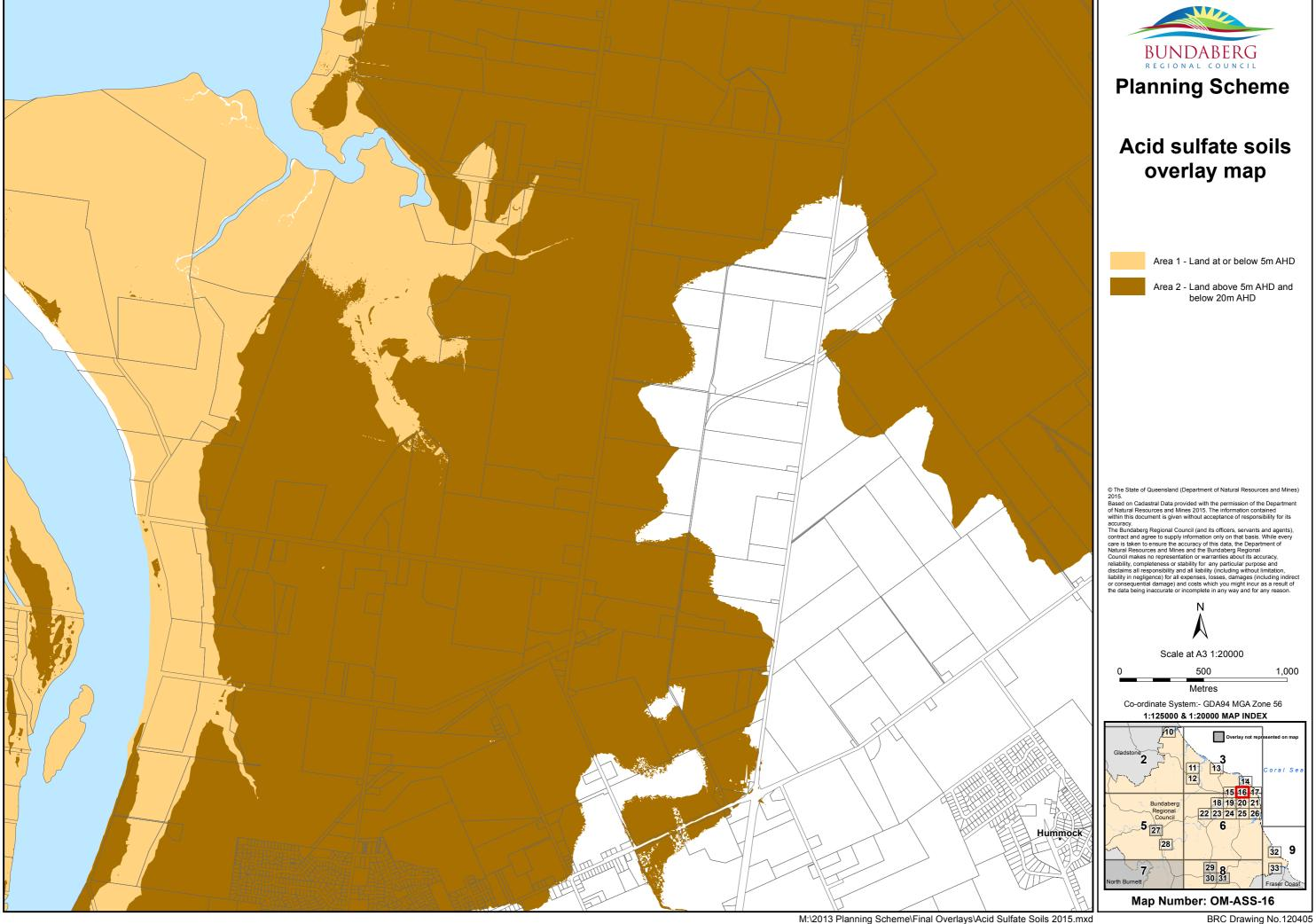


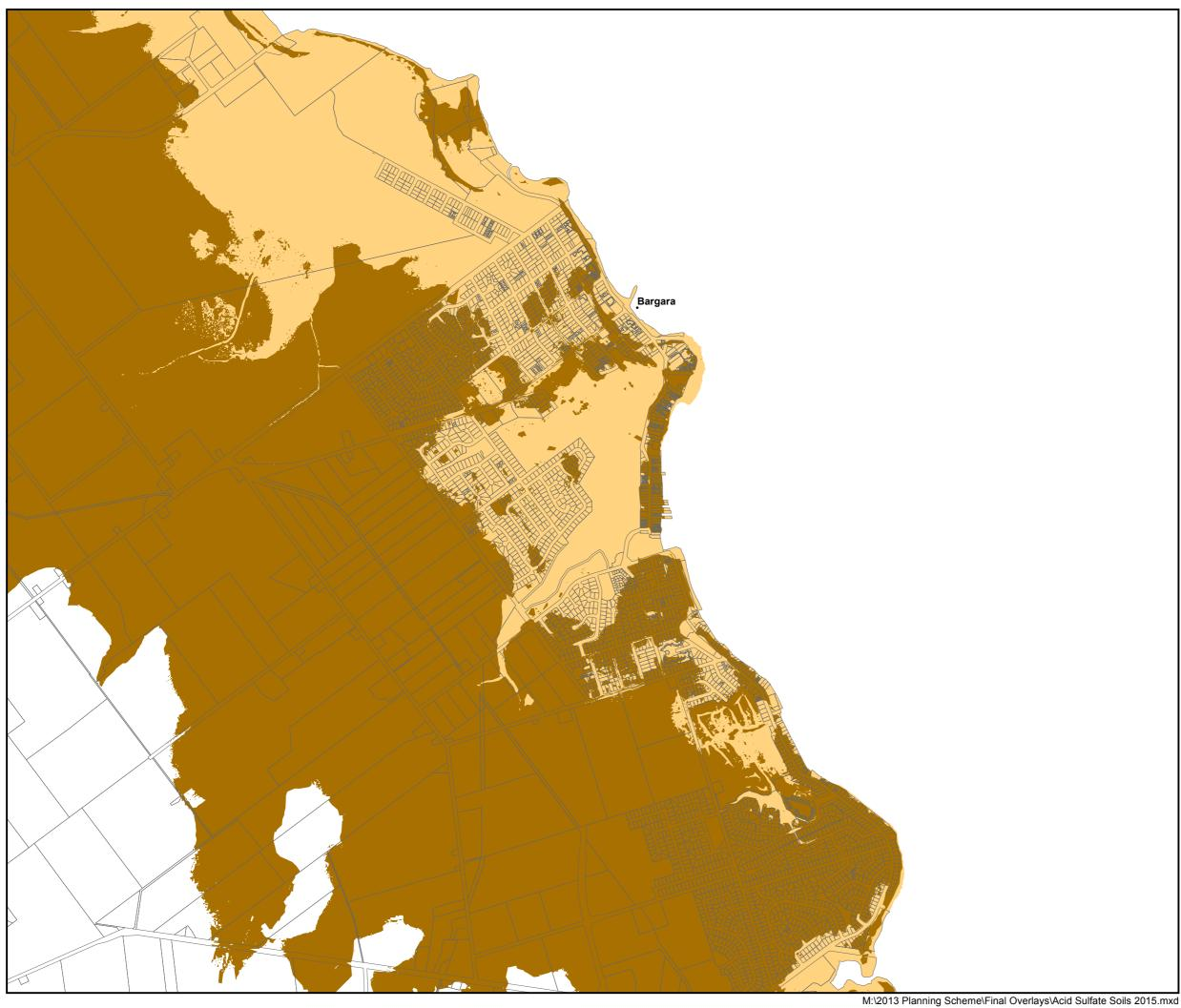
Scale at A3 1:20000

1,000 Metres

Co-ordinate System:- GDA94 MGA Zone 56 1:125000 & 1:20000 MAP INDEX









Acid sulfate soils overlay map

Area 1 - Land at or below 5m AHD

Area 2 - Land above 5m AHD and below 20m AHD

© The State of Queensland (Department of Natural Resources and Mines) 2015.

Based on Cadastral Data provided with the permission of the Department of Natural Resources and Mines 2015. The information contained within this document is given without acceptance of responsibility for its accuracy.

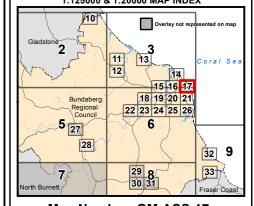
The Bundaberg Regional Council (and its officers, servants and agents), contract and agree to supply information only on that basis. While every care is taken to ensure the accuracy of this data, the Department of Natural Resources and Mines and the Bundaberg Regional Council makes no representation or warranties about its accuracy, reliability, completeness or stability for any particular purpose and disclaims all responsibility and all liability (including without limitation, liability in negligence) for all expenses, losses, damages (including indirect or consequential damage) and costs which you might incur as a result of the data being inaccurate or incomplete in any way and for any reason.



Scale at A3 1:20000

1,000 Metres

Co-ordinate System:- GDA94 MGA Zone 56 1:125000 & 1:20000 MAP INDEX







Acid sulfate soils overlay map

Area 1 - Land at or below 5m AHD

Area 2 - Land above 5m AHD and below 20m AHD

© The State of Queensland (Department of Natural Resources and Mines) 2015.

Based on Cadastral Data provided with the permission of the Department of Natural Resources and Mines 2015. The information contained within this document is given without acceptance of responsibility for its accuracy.

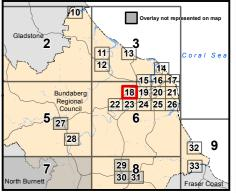
The Bundaberg Regional Council (and its officers, servants and agents), contract and agree to supply information only on that basis. While every care is taken to ensure the accuracy of this data, the Department of Natural Resources and Mines and the Bundaberg Regional Council makes no representation or warranties about its accuracy, reliability, completeness or stability for any particular purpose and disclaims all responsibility and all liability (including without limitation, liability in negligence) for all expenses, losses, damages (including indirect or consequential damage) and costs which you might incur as a result of the data being inaccurate or incomplete in any way and for any reason.

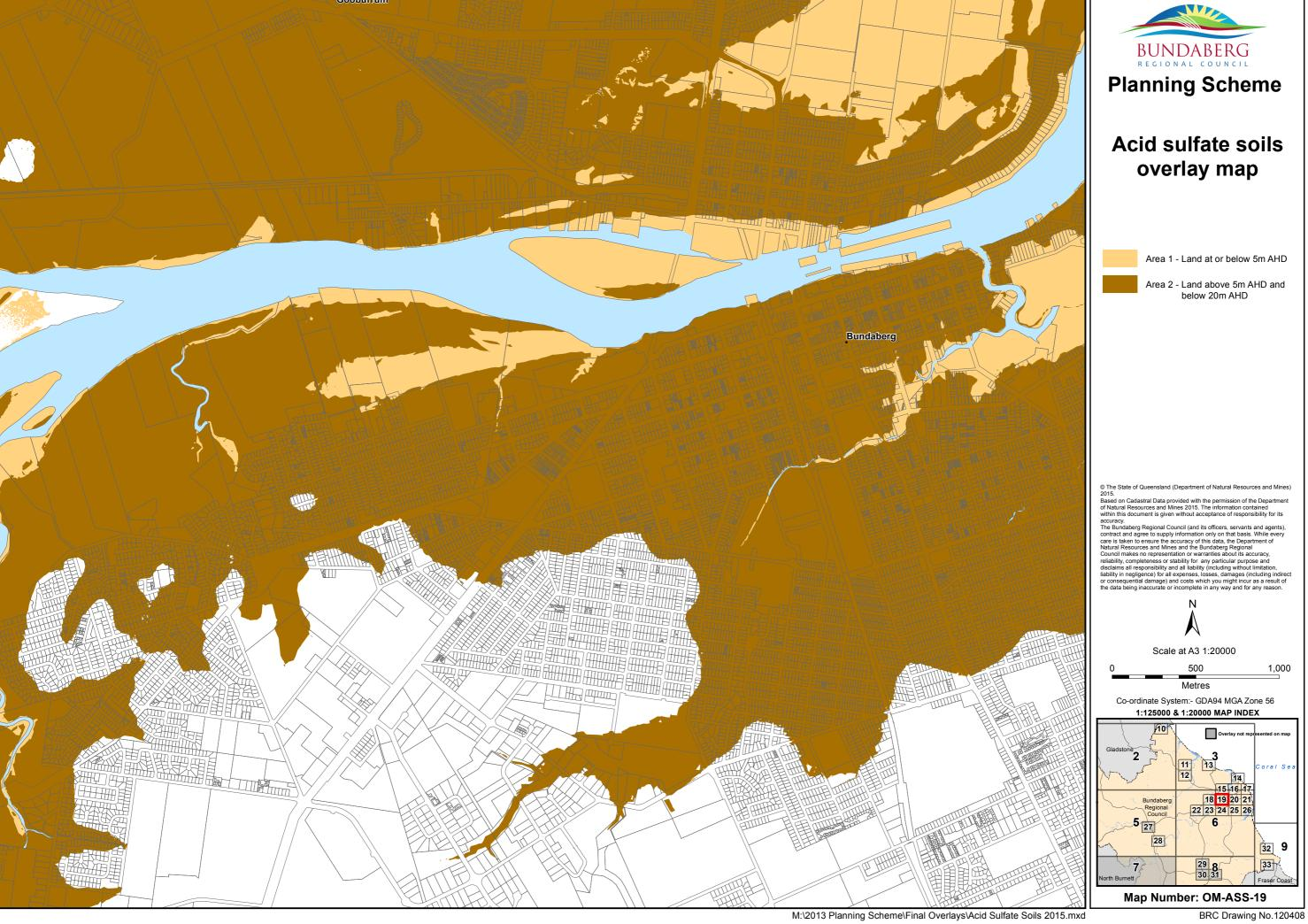


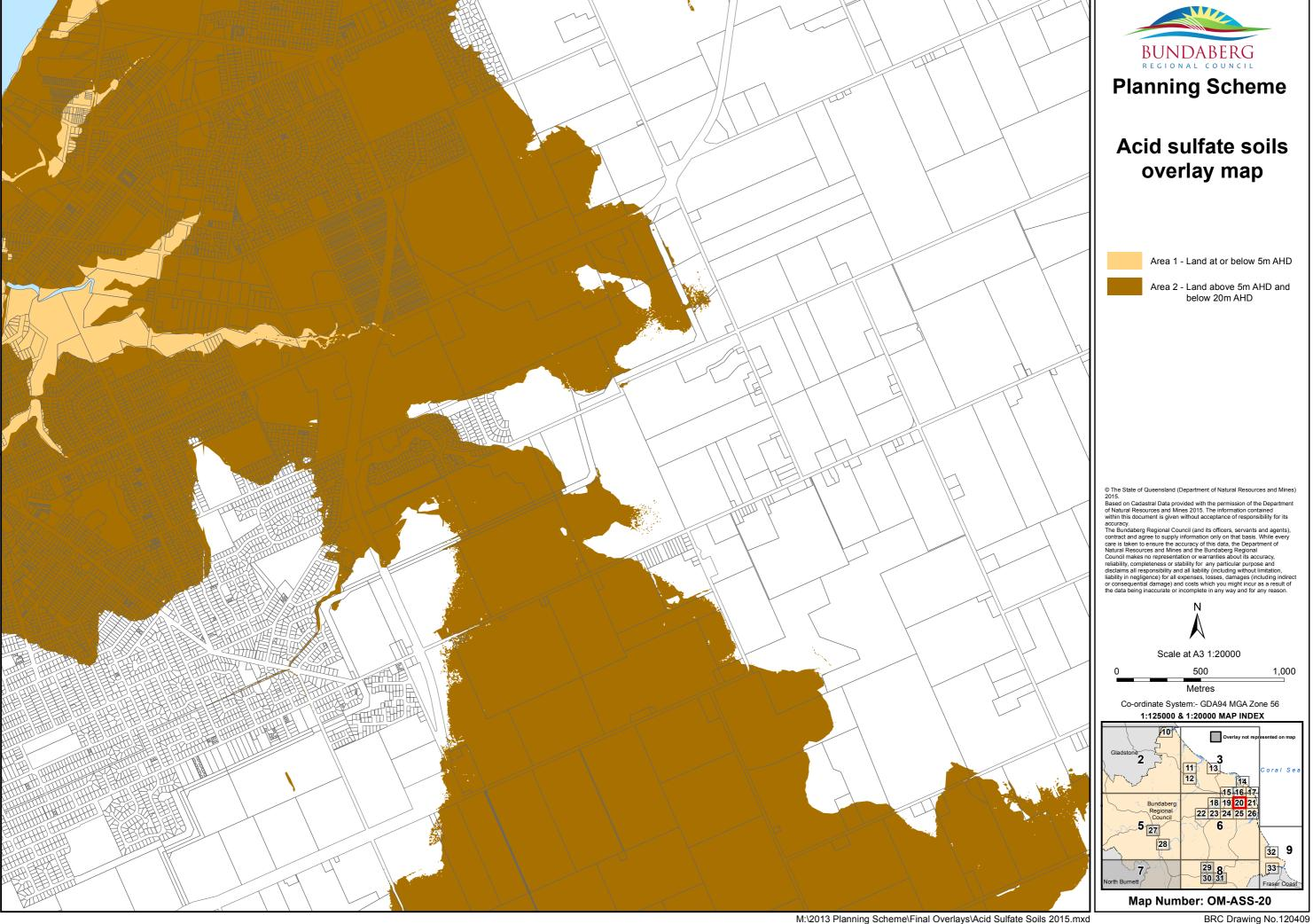
Scale at A3 1:20000

1,000 Metres

Co-ordinate System:- GDA94 MGA Zone 56 1:125000 & 1:20000 MAP INDEX











Acid sulfate soils overlay map


Area 1 - Land at or below 5m AHD

Area 2 - Land above 5m AHD and below 20m AHD

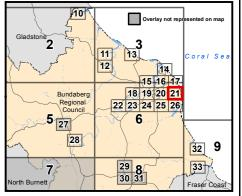
© The State of Queensland (Department of Natural Resources and Mines) 2015.

Based on Cadastral Data provided with the permission of the Department of Natural Resources and Mines 2015. The information contained within this document is given without acceptance of responsibility for its accuracy.

The Bundaberg Regional Council (and its officers, servants and agents), contract and agree to supply information only on that basis. While every care is taken to ensure the accuracy of this data, the Department of Natural Resources and Mines and the Bundaberg Regional Council makes no representation or warranties about its accuracy, reliability, completeness or stability for any particular purpose and disclaims all responsibility and all liability (including without limitation, liability in negligence) for all expenses, losses, damages (including indirect or consequential damage) and costs which you might incur as a result of the data being inaccurate or incomplete in any way and for any reason.



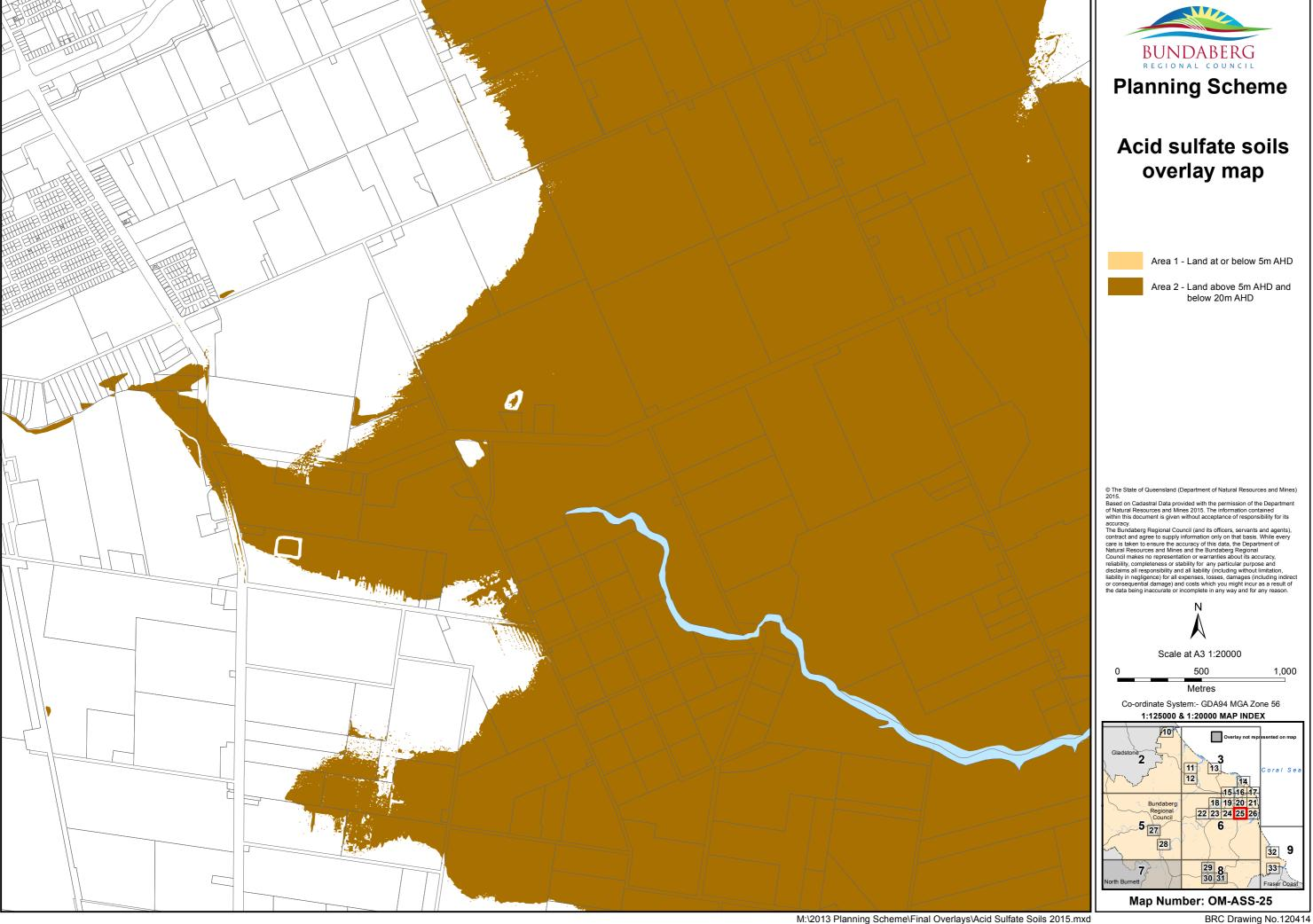
Co-ordinate System:- GDA94 MGA Zone 56 1:125000 & 1:20000 MAP INDEX















Acid sulfate soils overlay map

Area 1 - Land at or below 5m AHD

Area 2 - Land above 5m AHD and below 20m AHD

© The State of Queensland (Department of Natural Resources and Mines) 2015.

Based on Cadastral Data provided with the permission of the Department of Natural Resources and Mines 2015. The information contained within this document is given without acceptance of responsibility for its accuracy.

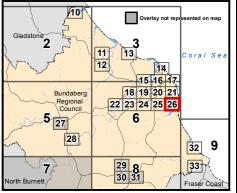
The Bundaberg Regional Council (and its officers, servants and agents), contract and agree to supply information only on that basis. While every care is taken to ensure the accuracy of this data, the Department of Natural Resources and Mines and the Bundaberg Regional Council makes no representation or warranties about its accuracy, reliability, completeness or stability for any particular purpose and disclaims all responsibility and all liability (including without limitation, liability in negligence) for all expenses, losses, damages (including indirect or consequential damage) and costs which you might incur as a result of the data being inaccurate or incomplete in any way and for any reason.

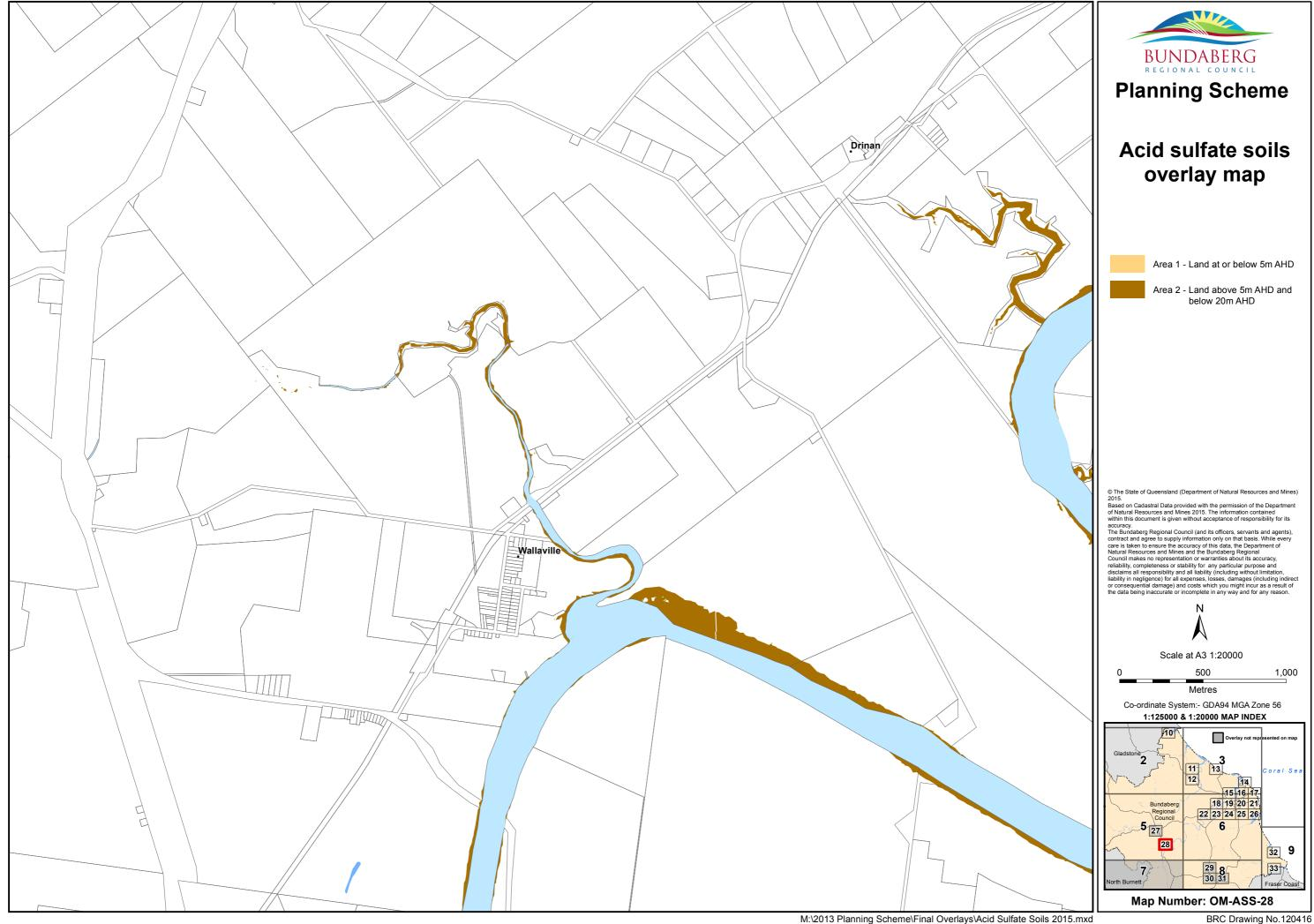


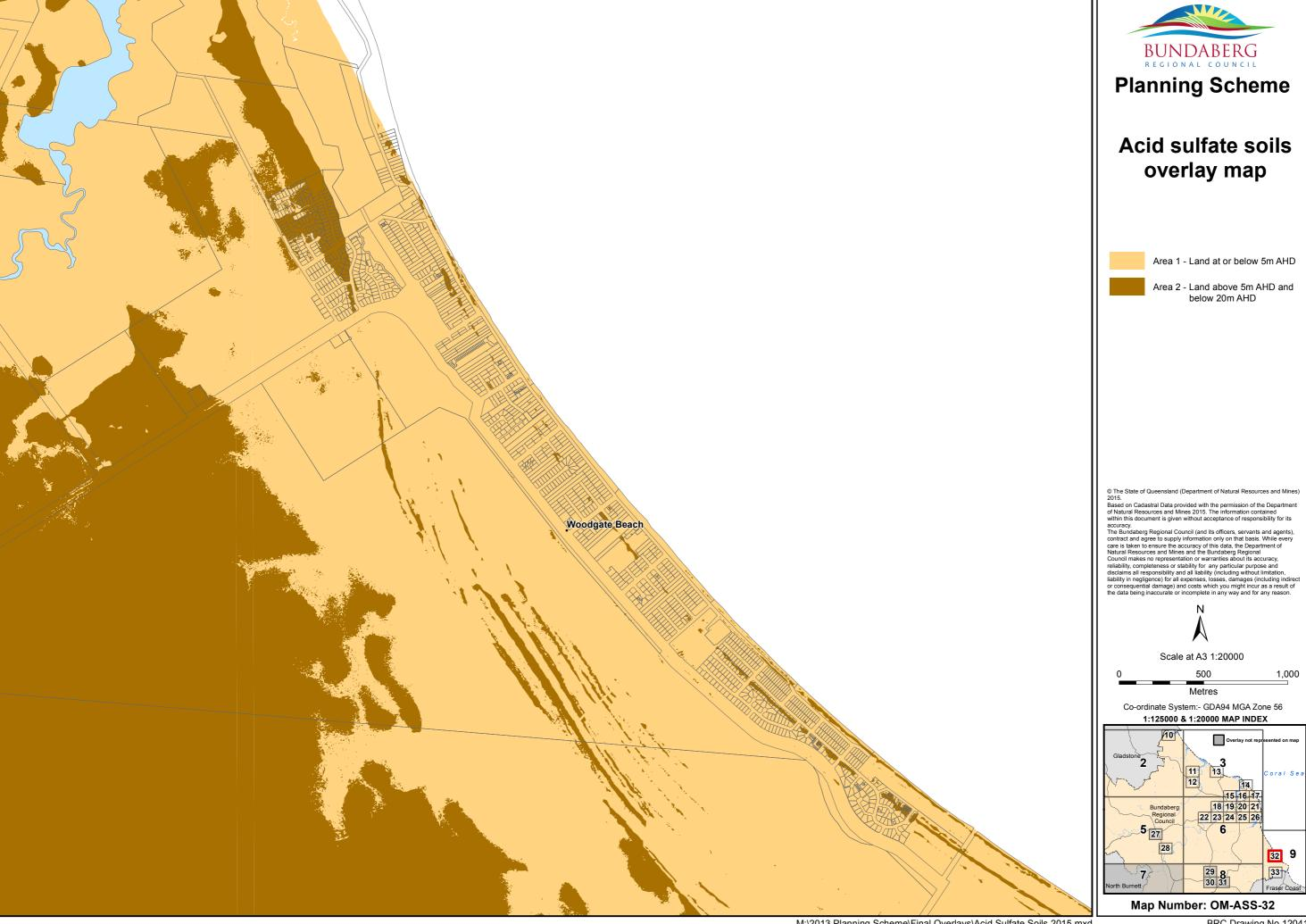
Scale at A3 1:20000

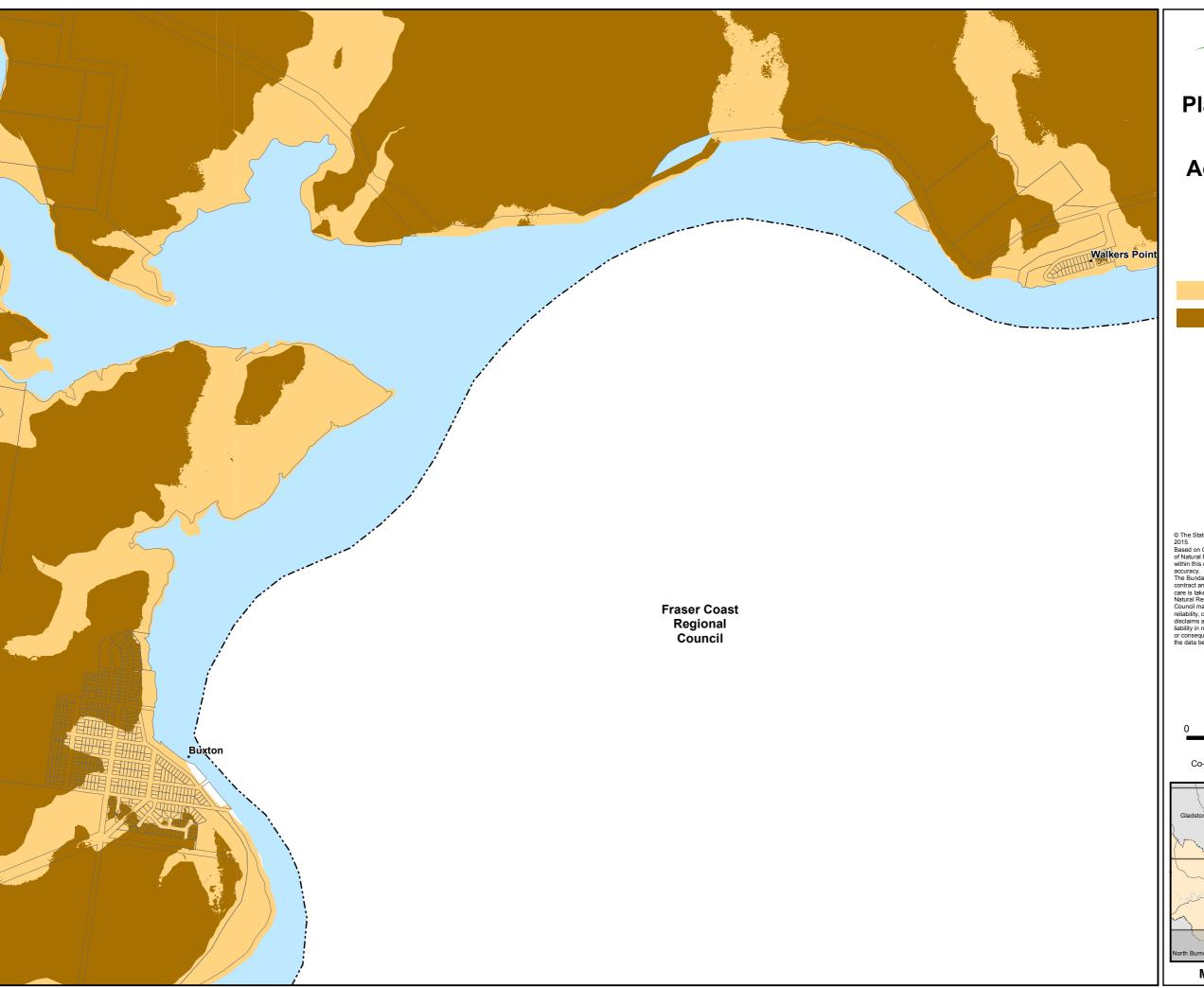
1,000 Metres

Co-ordinate System:- GDA94 MGA Zone 56 1:125000 & 1:20000 MAP INDEX











Area 1 - Land at or below 5m AHD

Area 2 - Land above 5m AHD and below 20m AHD

© The State of Queensland (Department of Natural Resources and Mines) 2015.

Based on Cadastral Data provided with the permission of the Department of Natural Resources and Mines 2015. The information contained within this document is given without acceptance of responsibility for its accuracy.

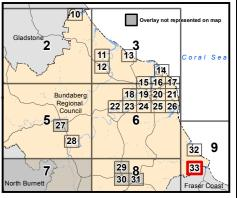
The Bundaberg Regional Council (and its officers, servants and agents), contract and agree to supply information only on that basis. While every care is taken to ensure the accuracy of this data, the Department of Natural Resources and Mines and the Bundaberg Regional Council makes no representation or warranties about its accuracy, reliability, completeness or stability for any particular purpose and disclaims all responsibility and all liability (including without limitation, liability in negligence) for all expenses, losses, damages (including indirect or consequential damage) and costs which you might incur as a result of the data being inaccurate or incomplete in any way and for any reason.

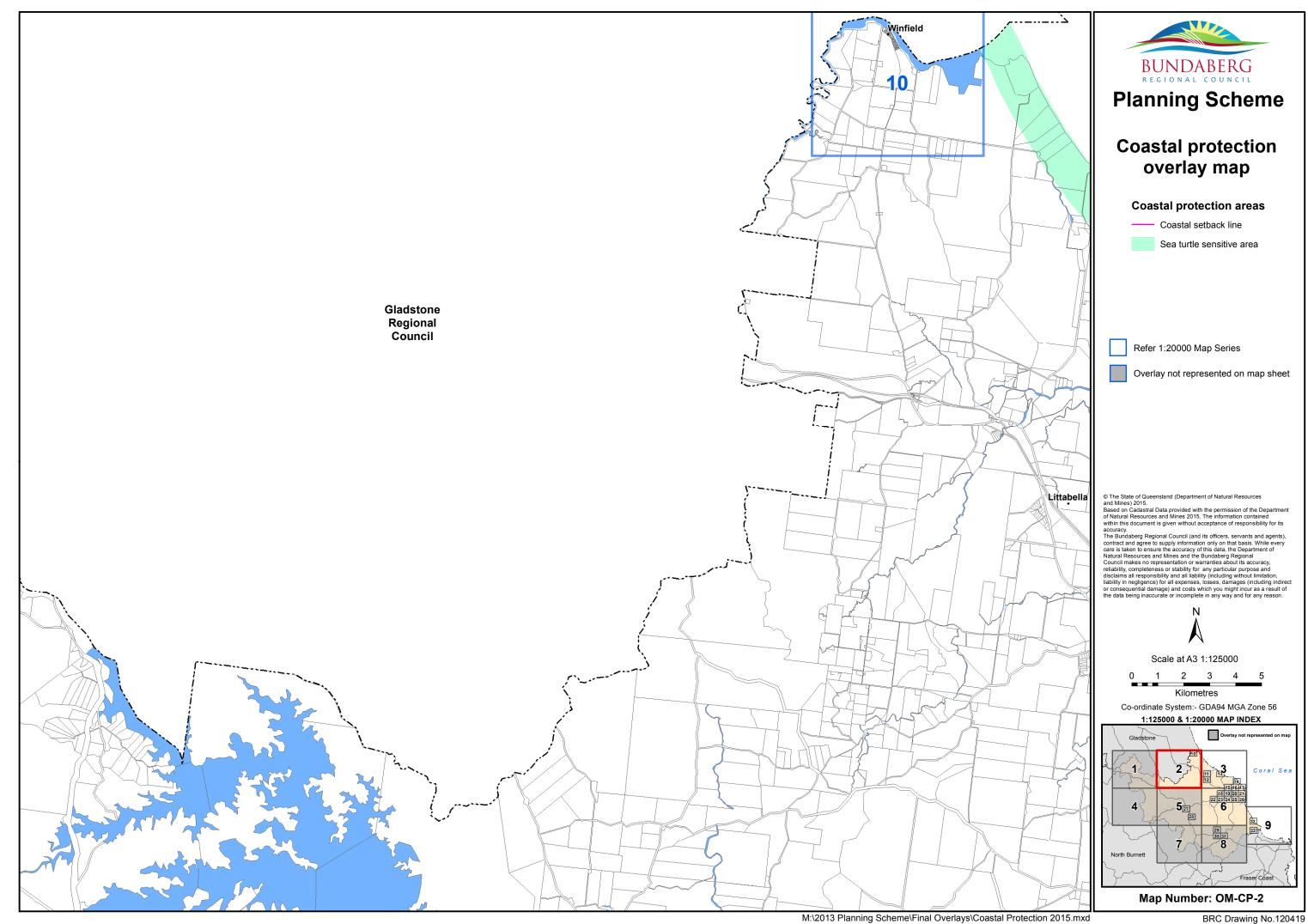


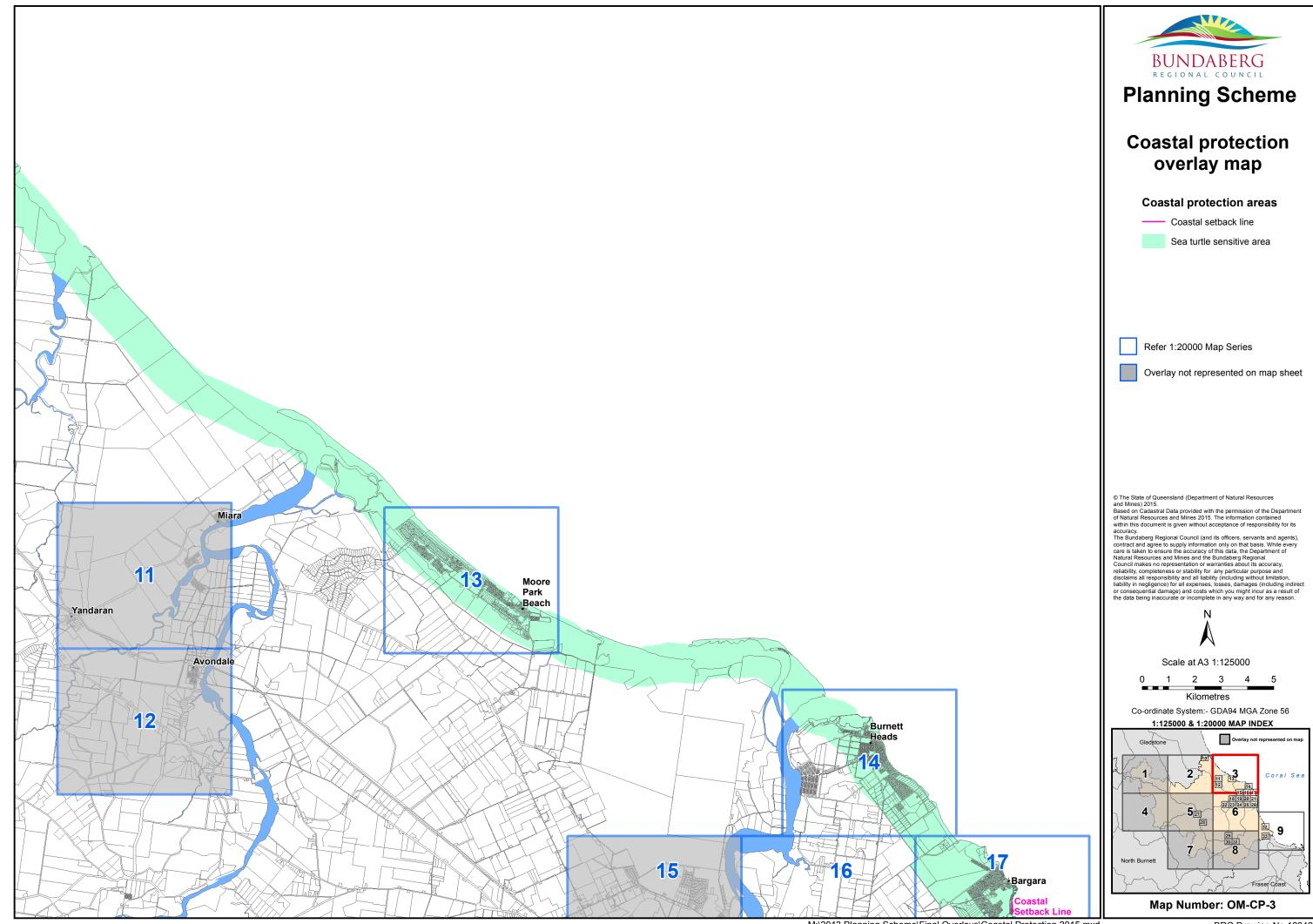
Scale at A3 1:20000

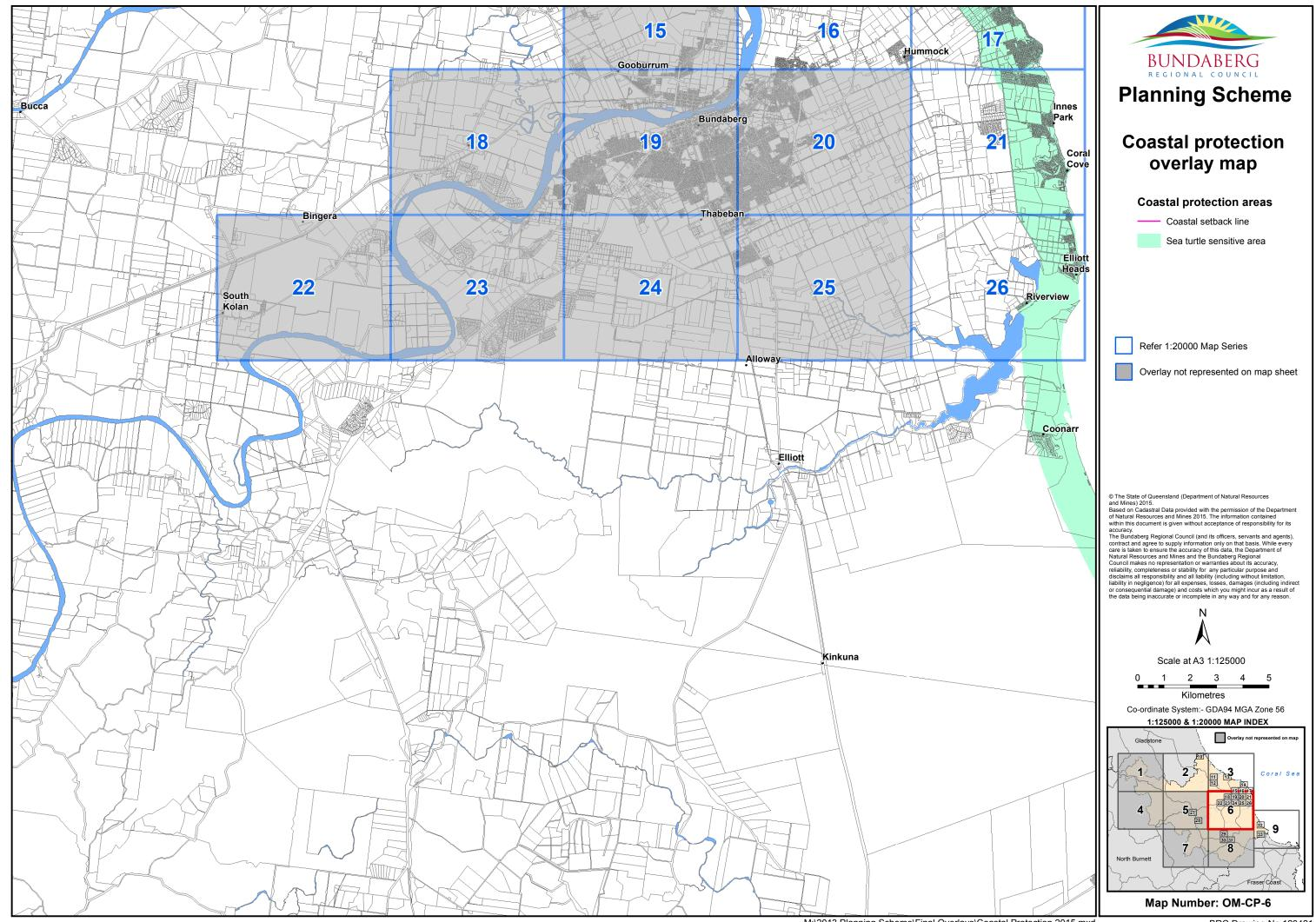
500 1,000 Metres

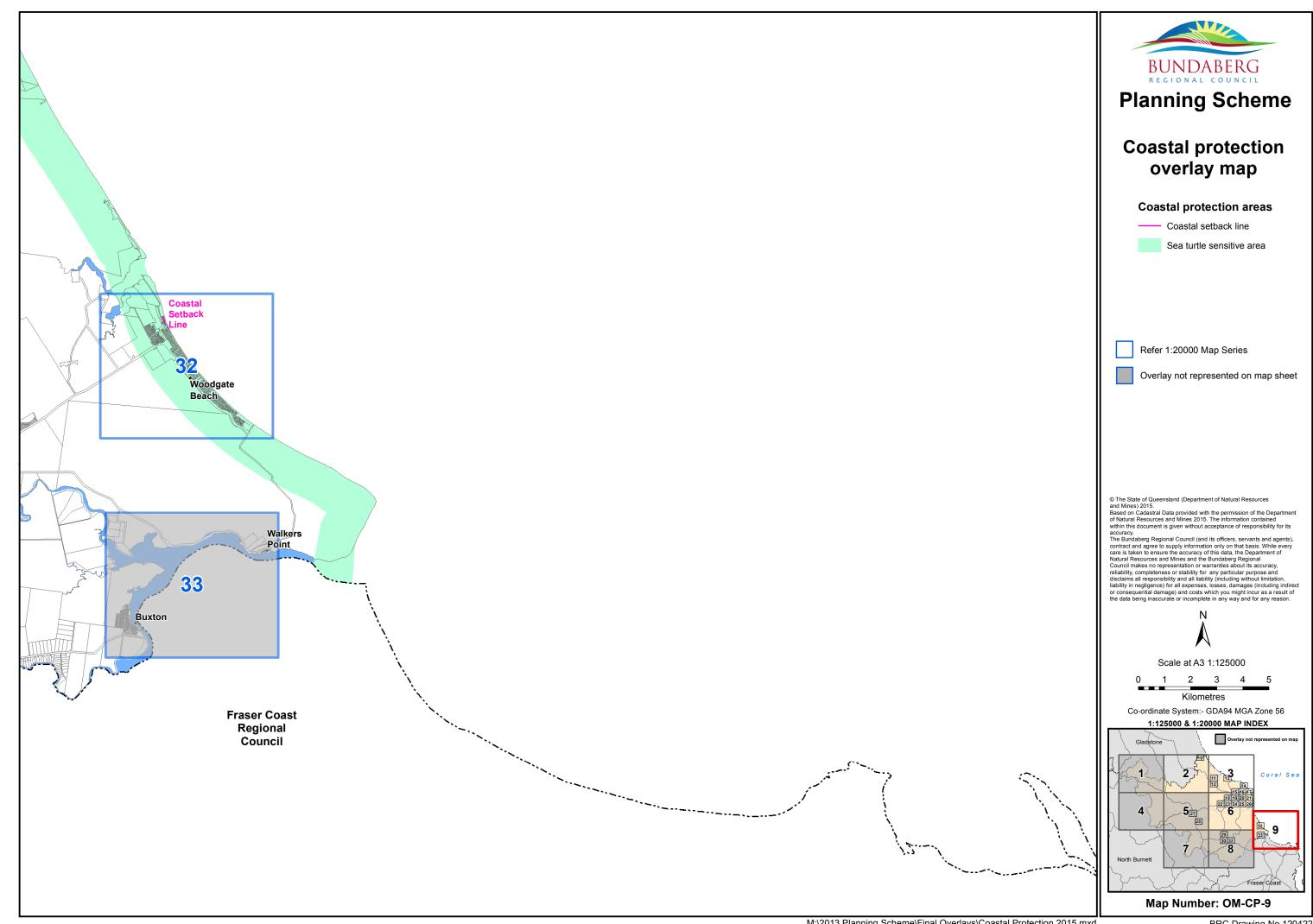
Co-ordinate System:- GDA94 MGA Zone 56 1:125000 & 1:20000 MAP INDEX



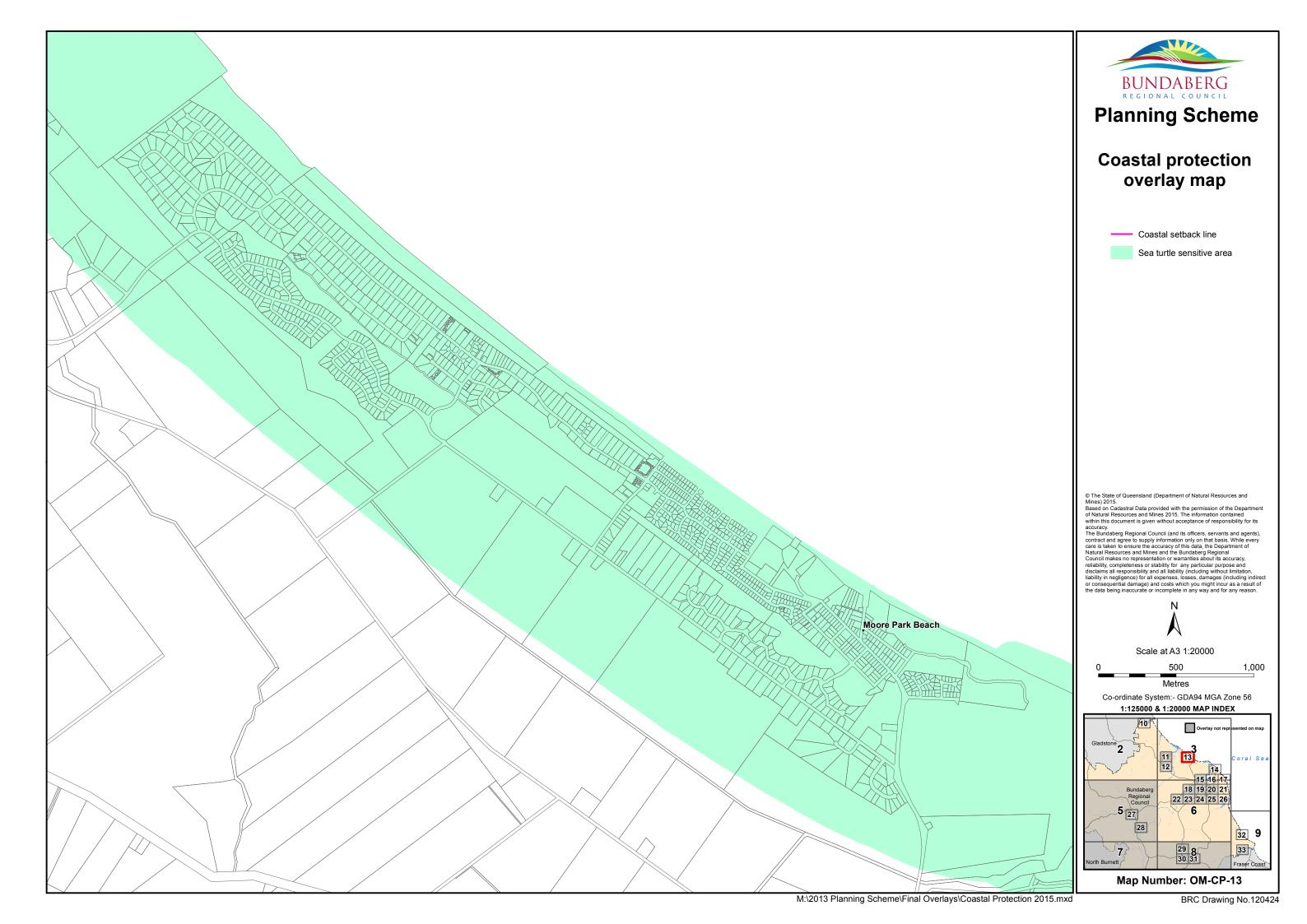


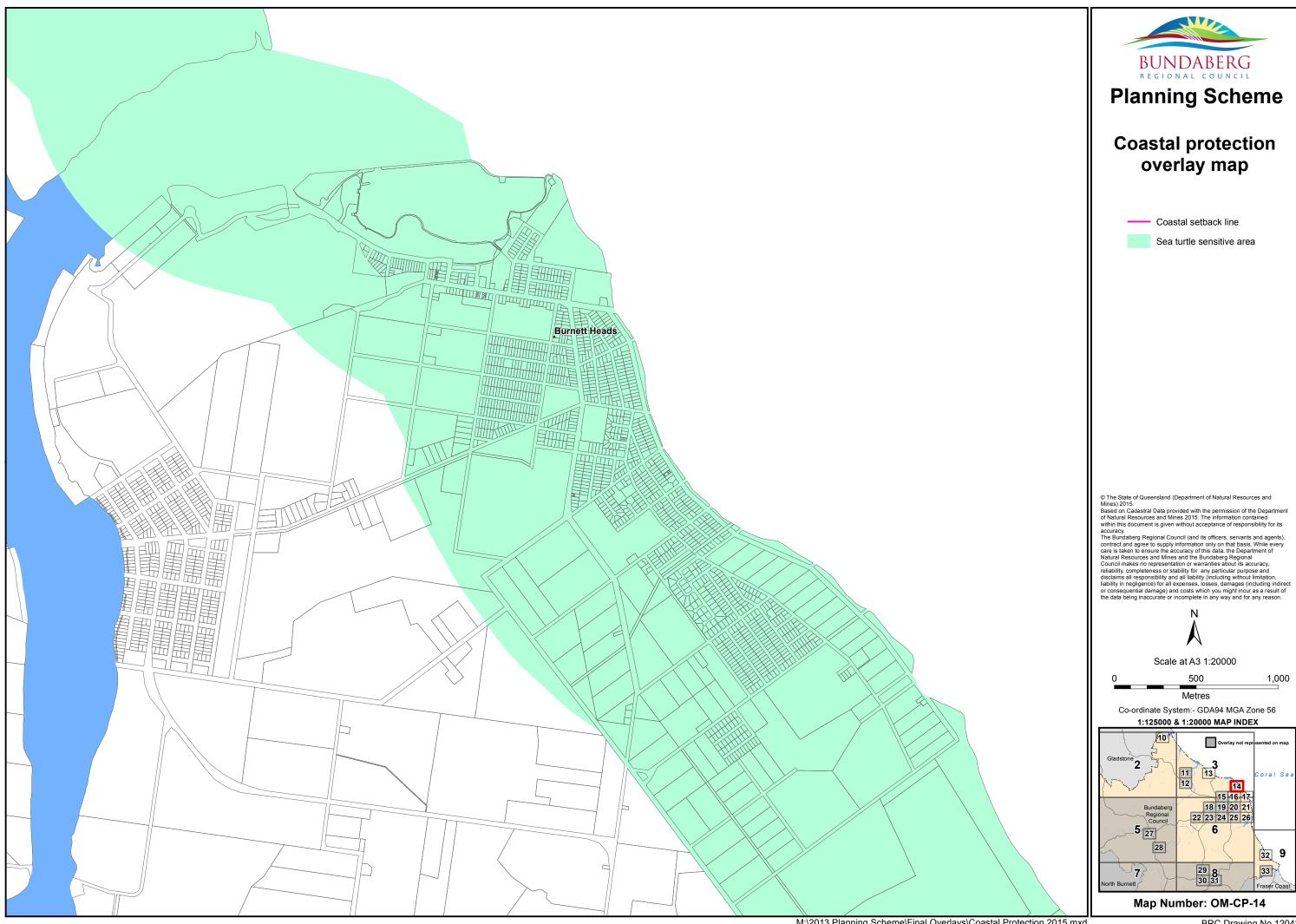




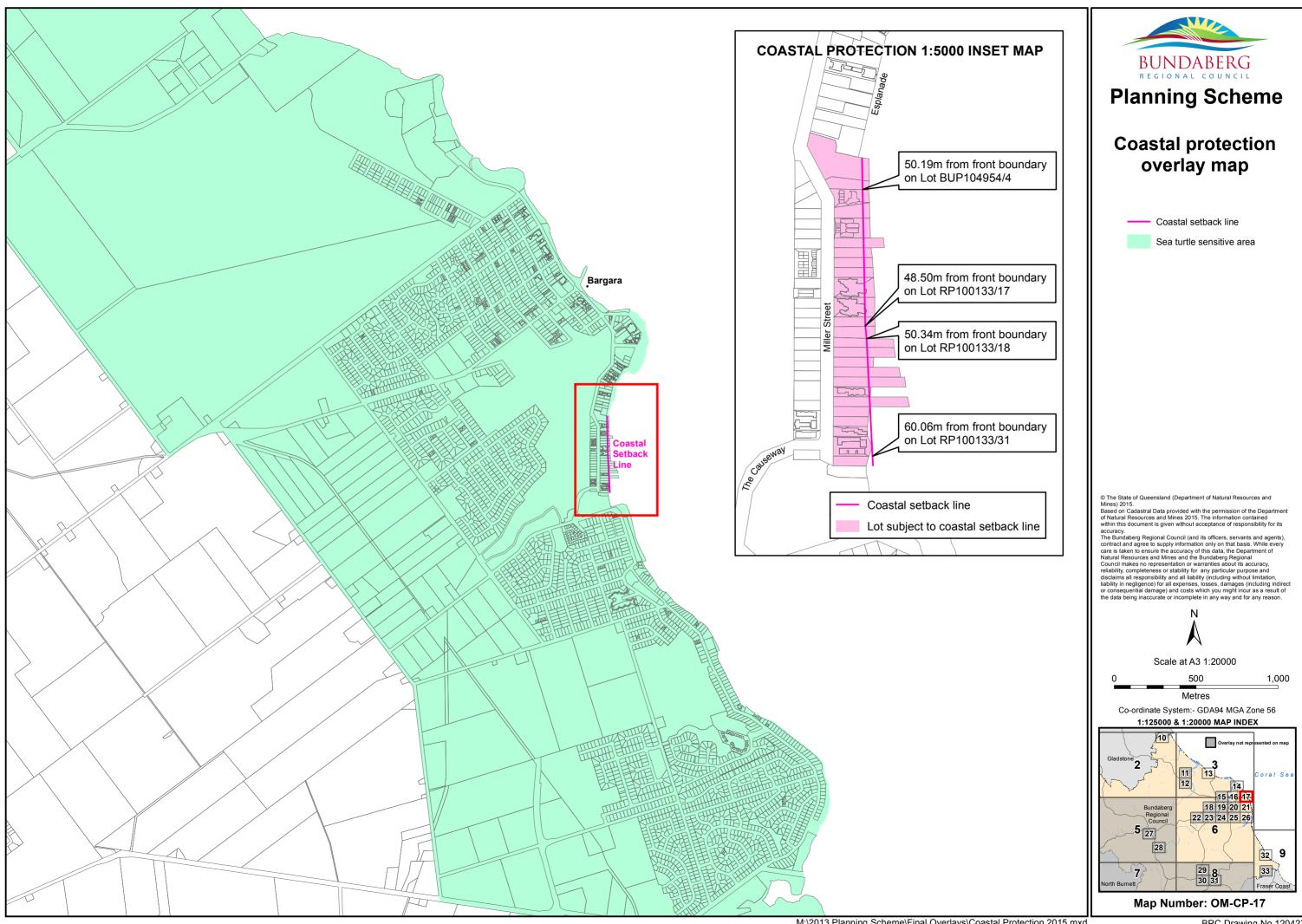




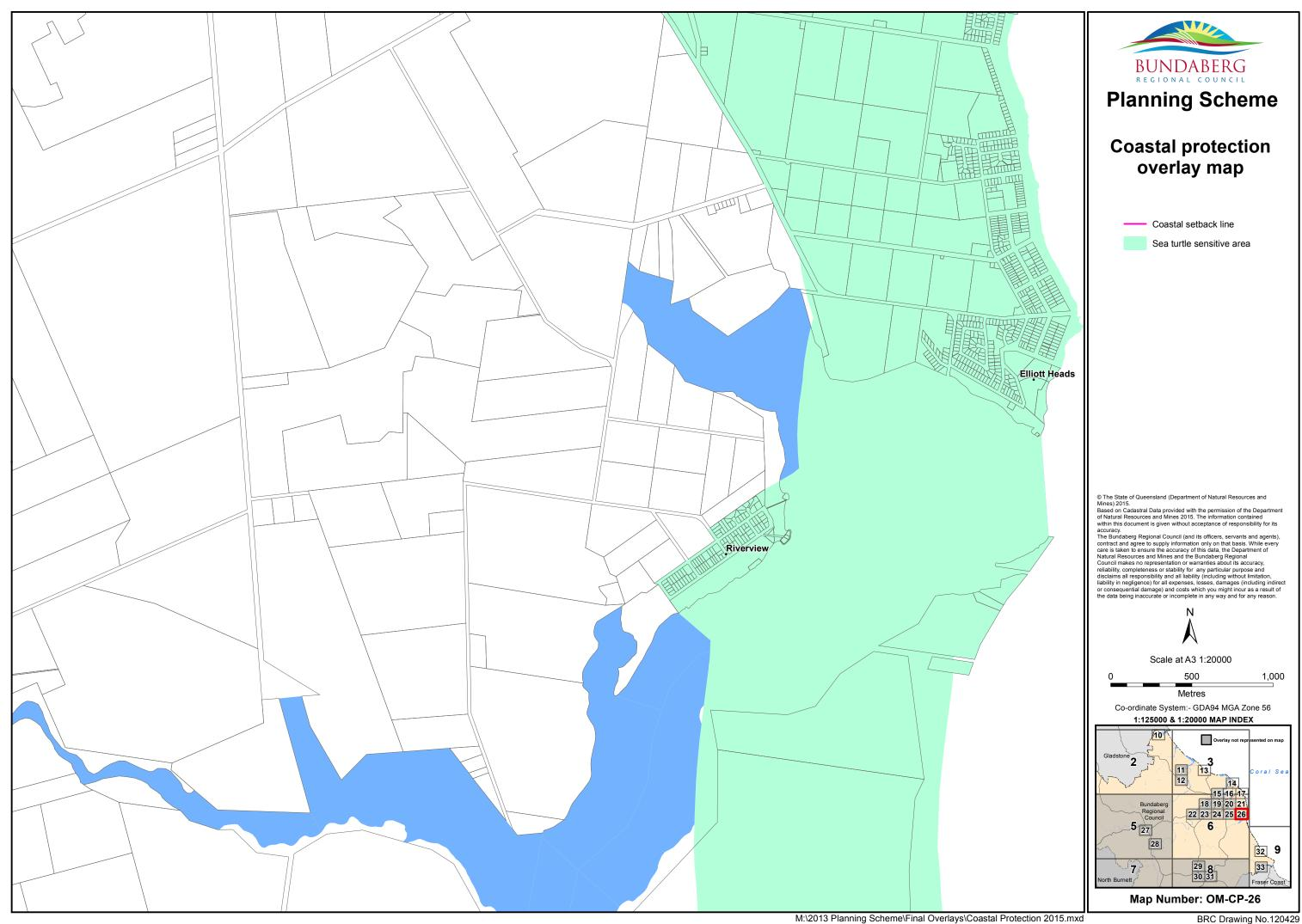




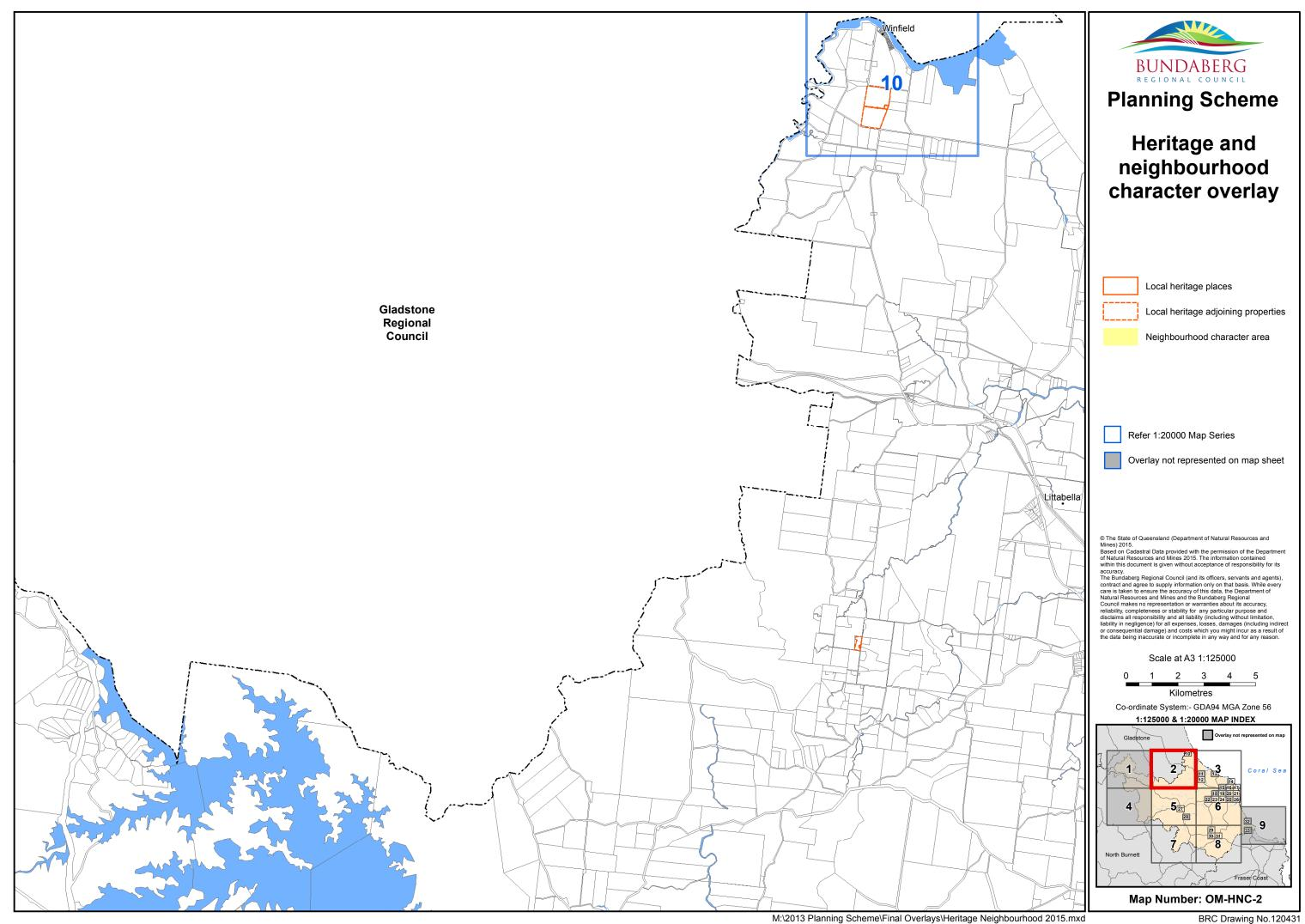




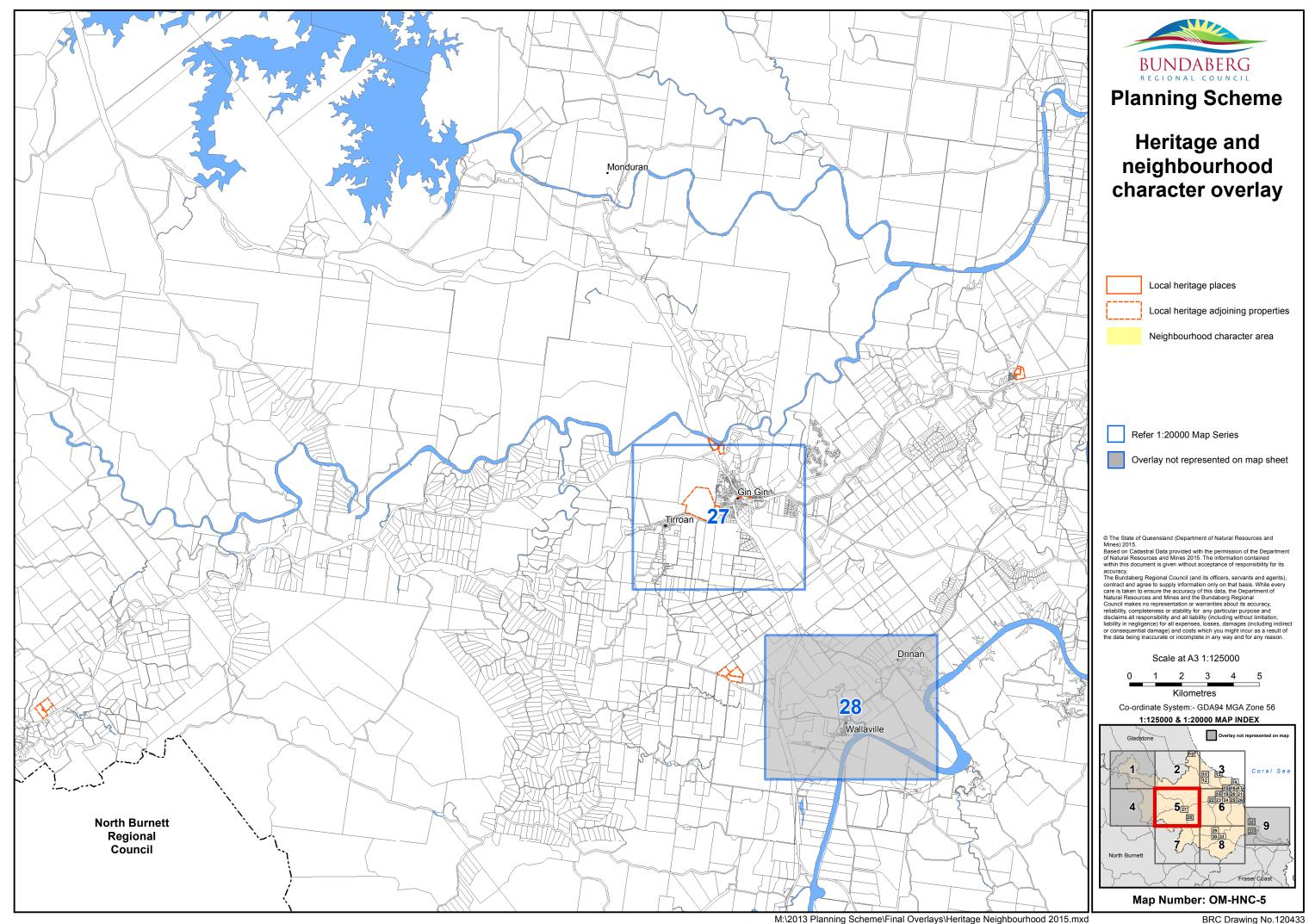


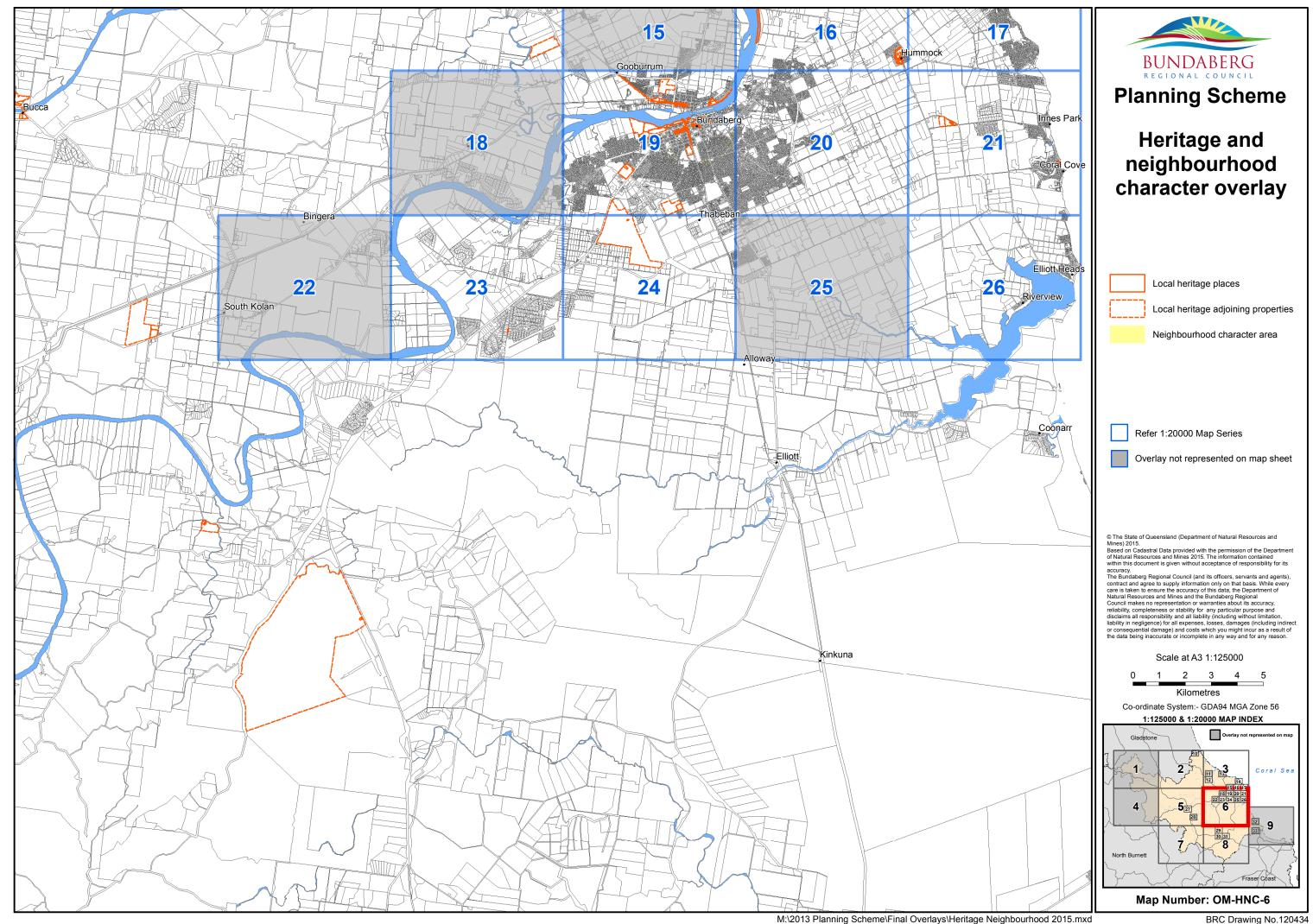


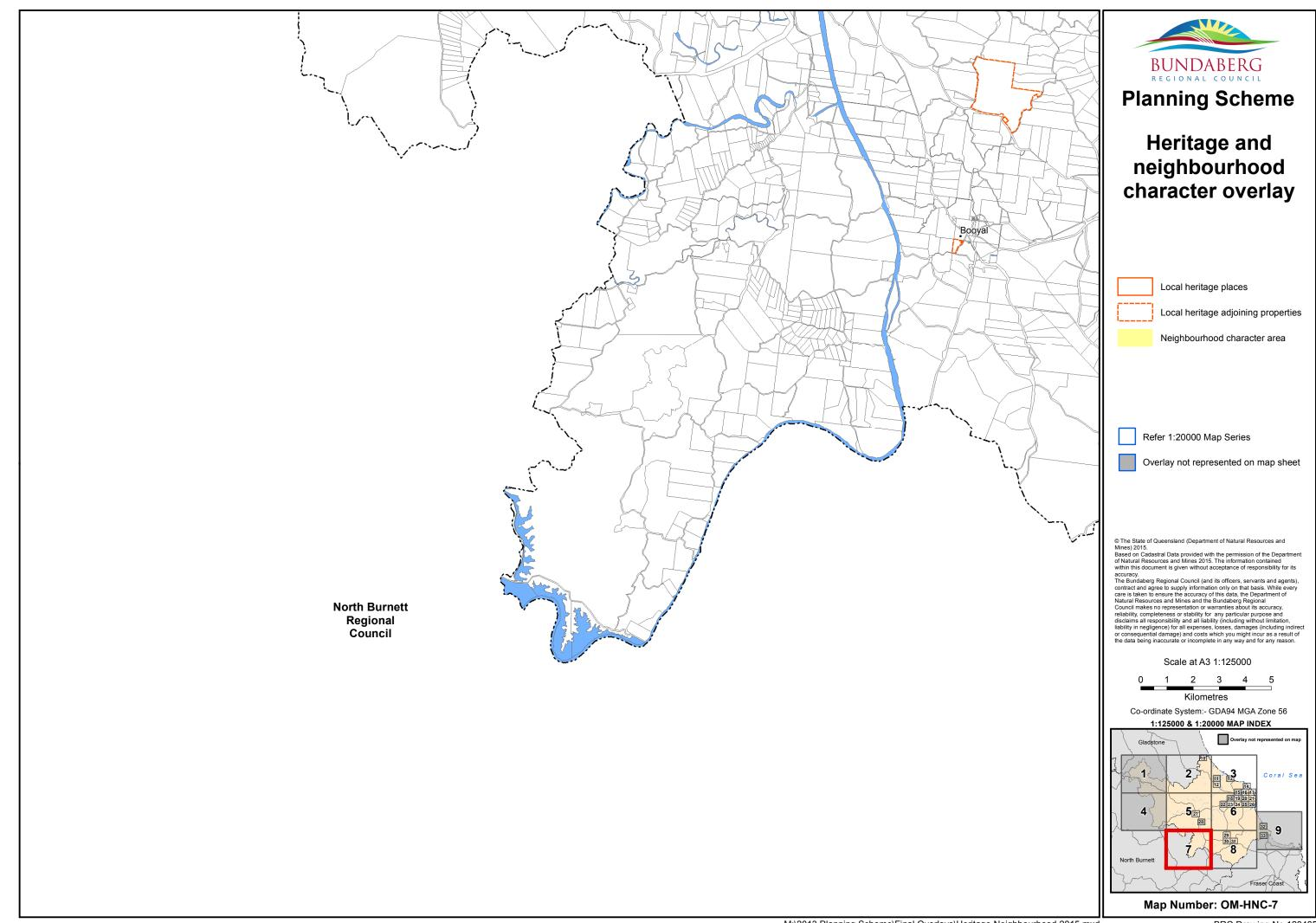


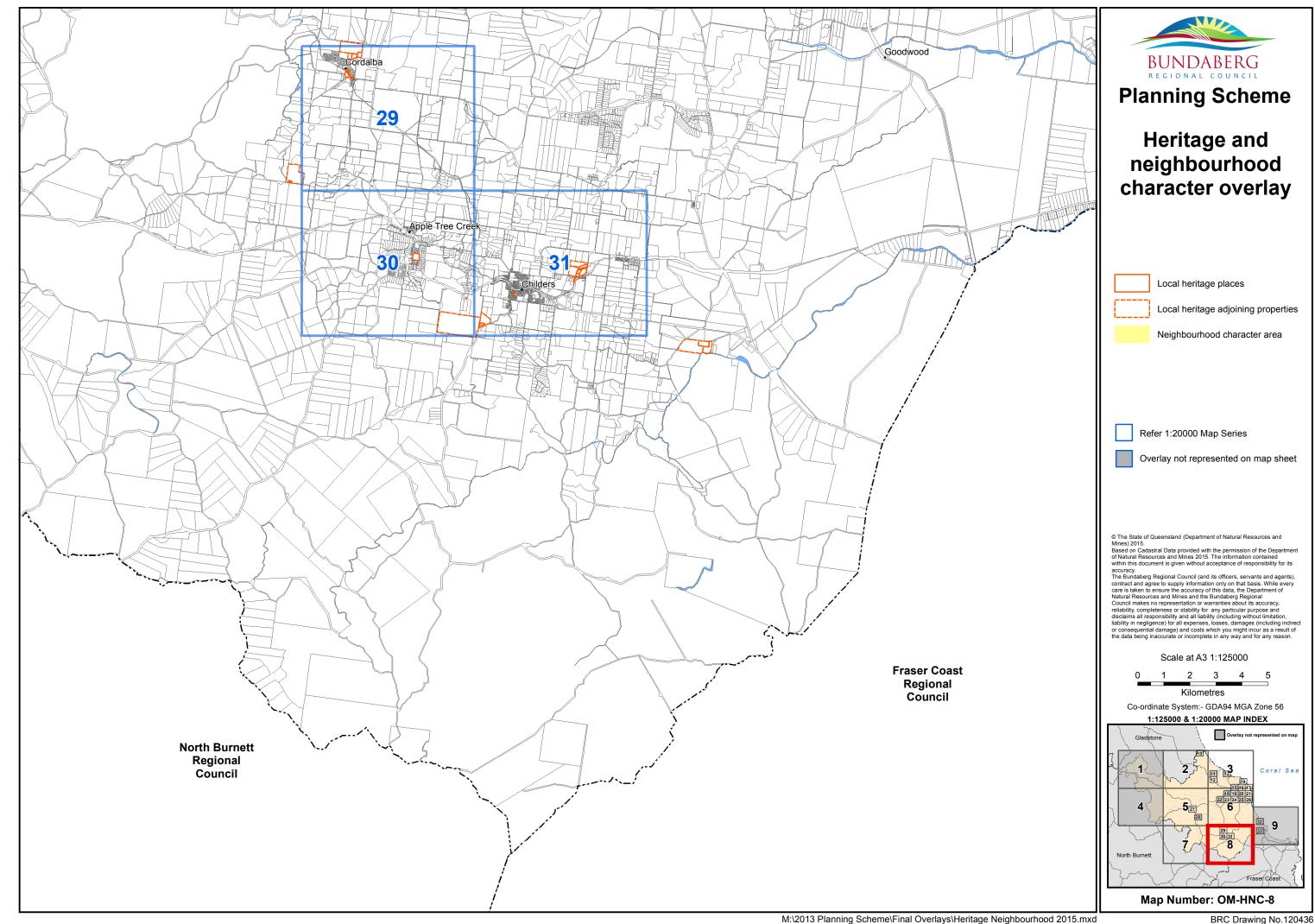




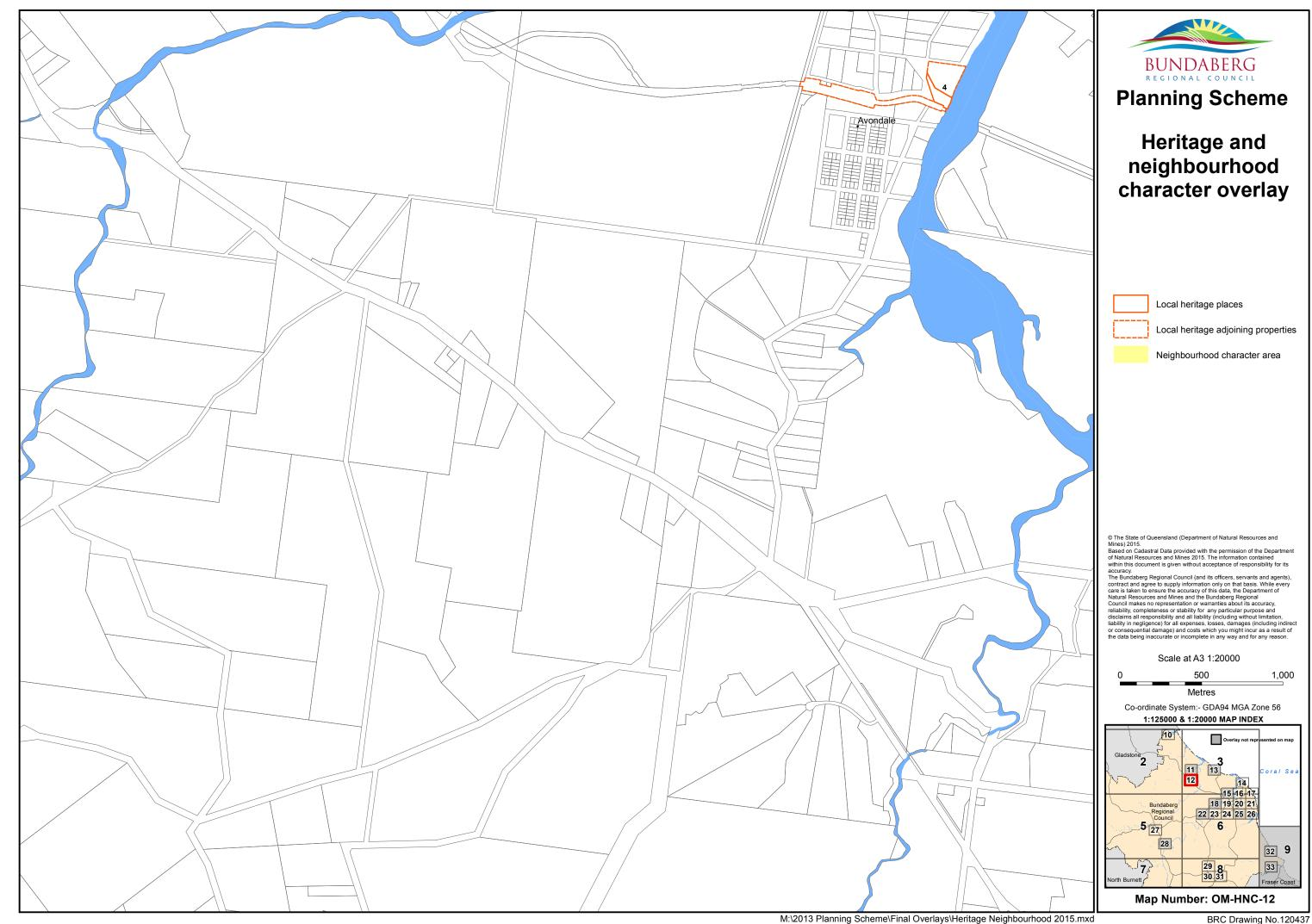












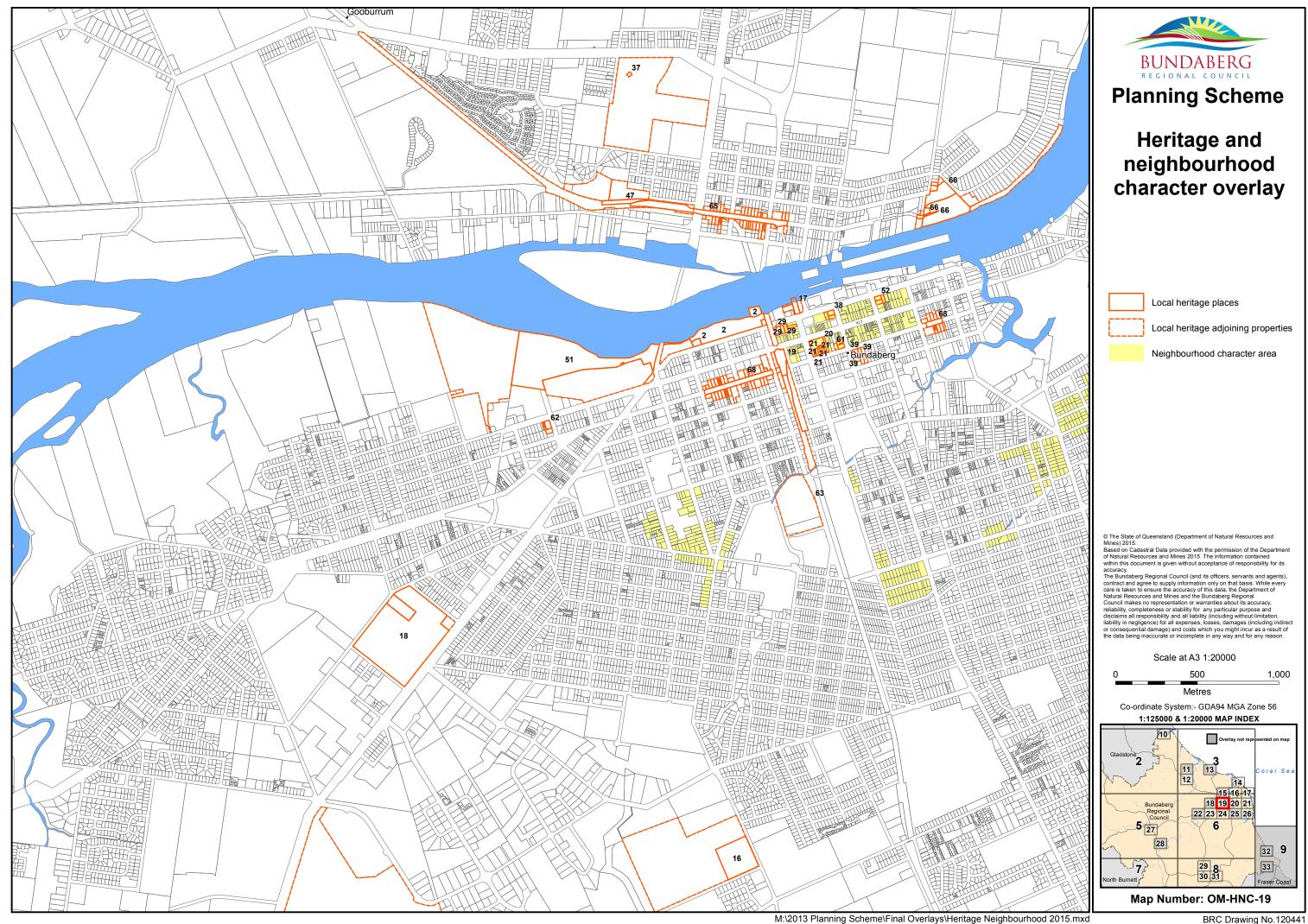


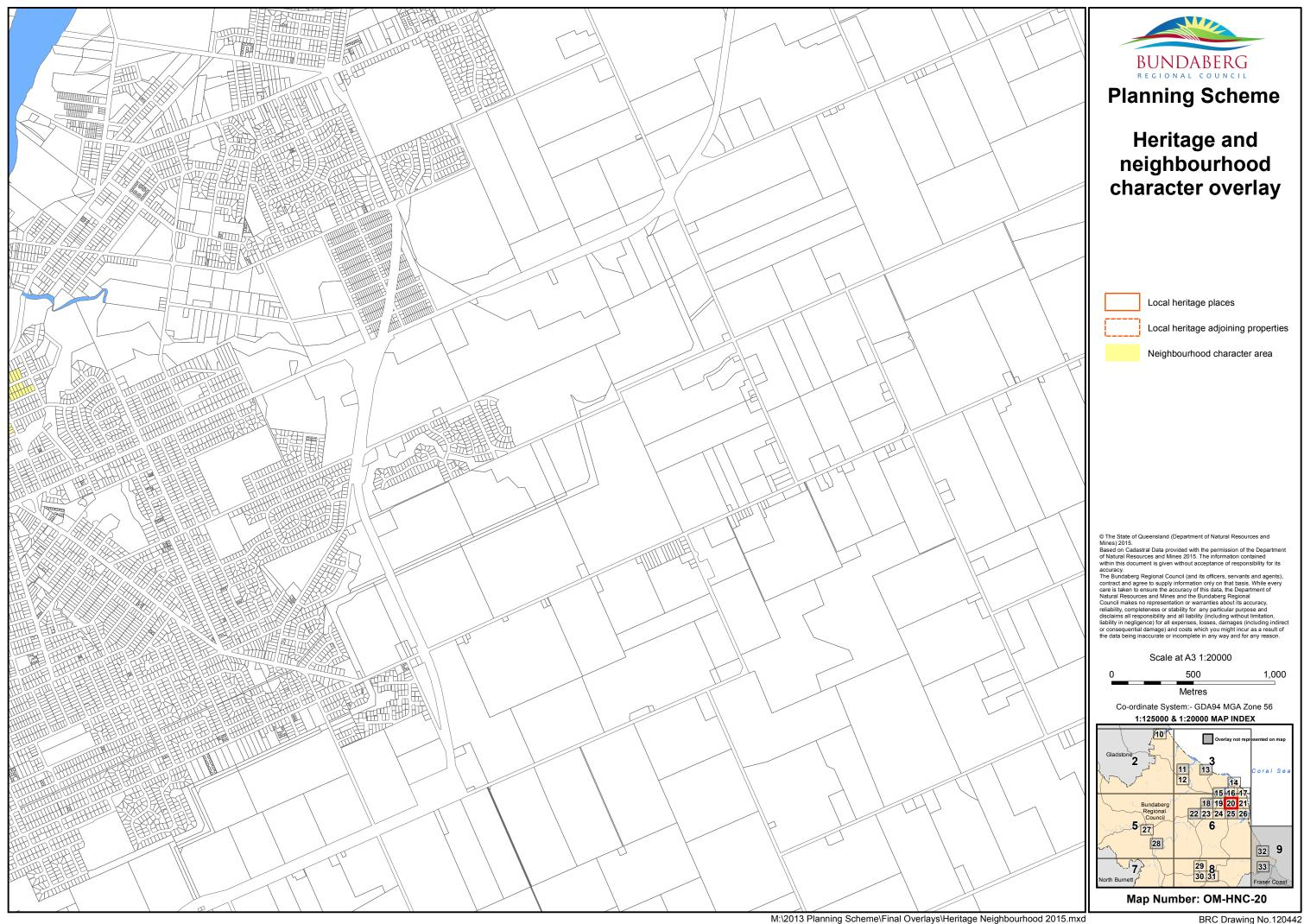




32 9

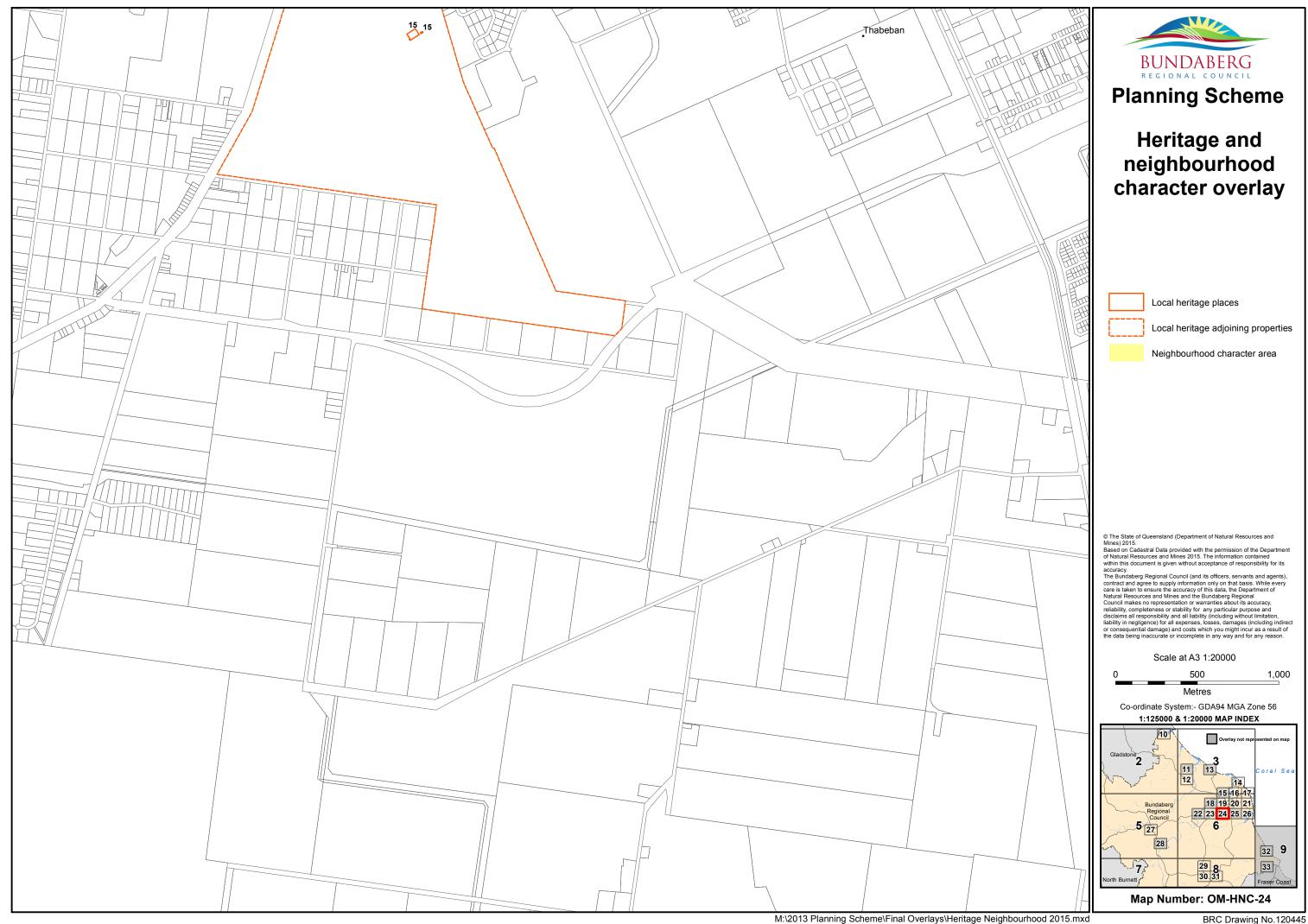
1,000











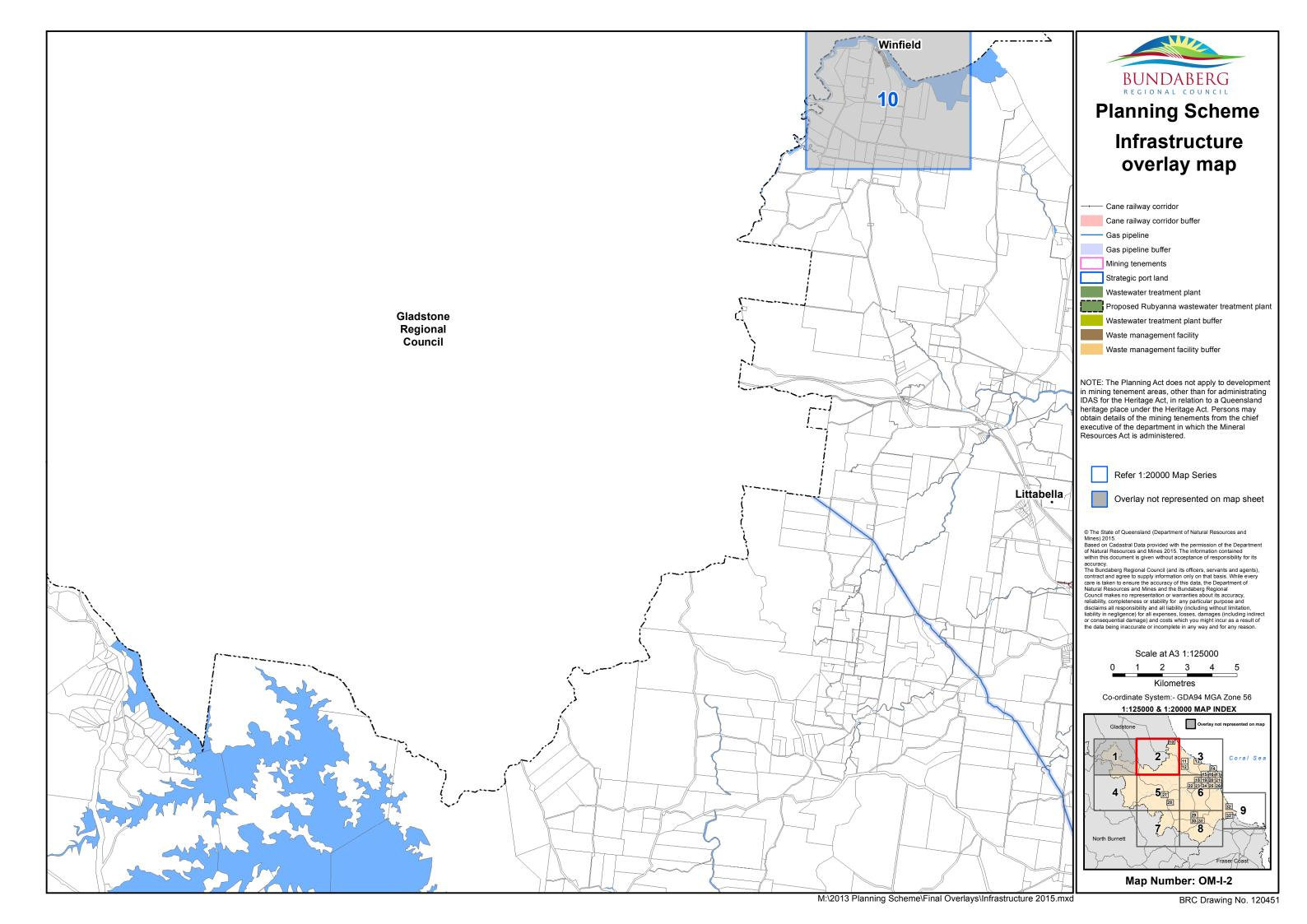


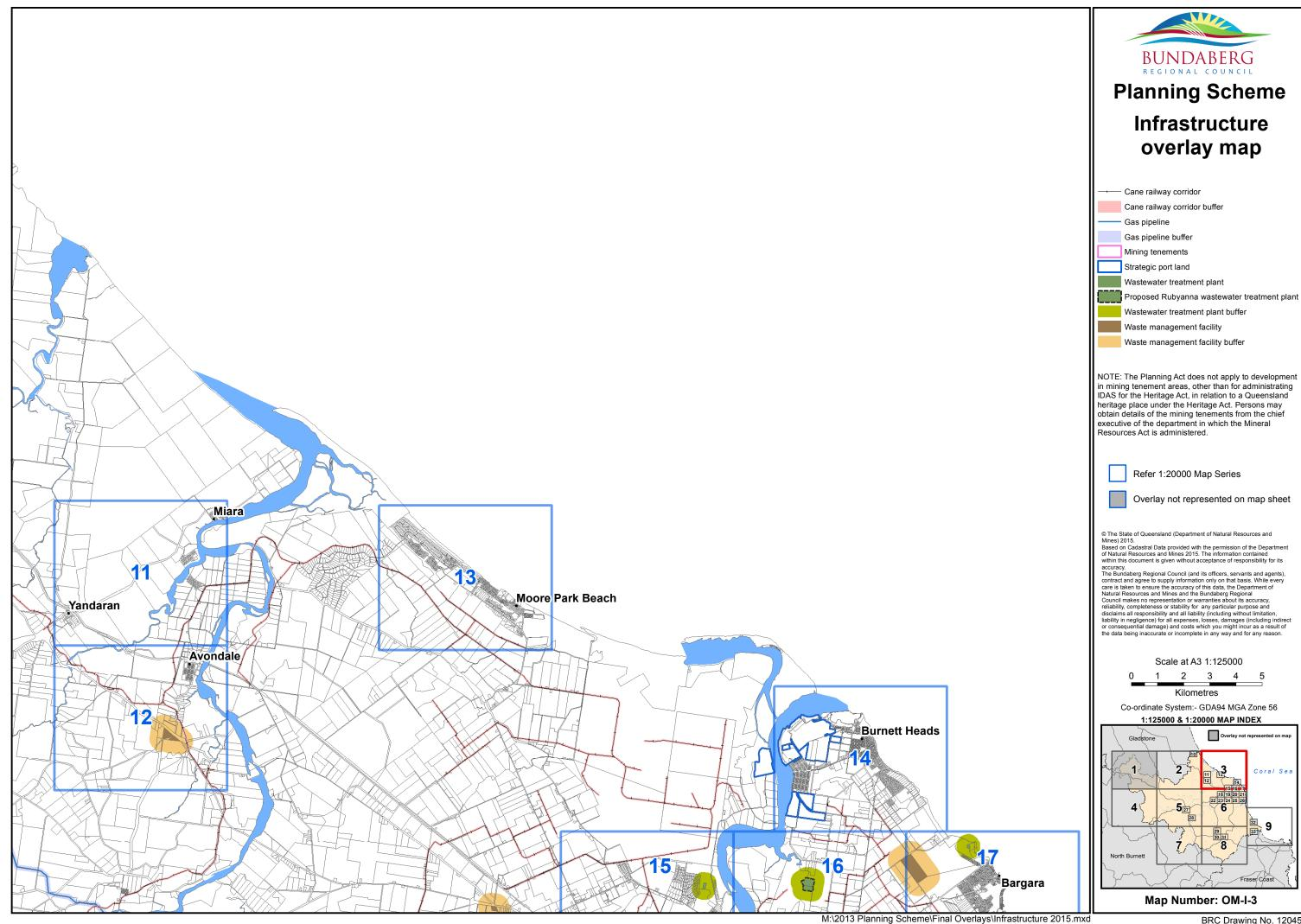


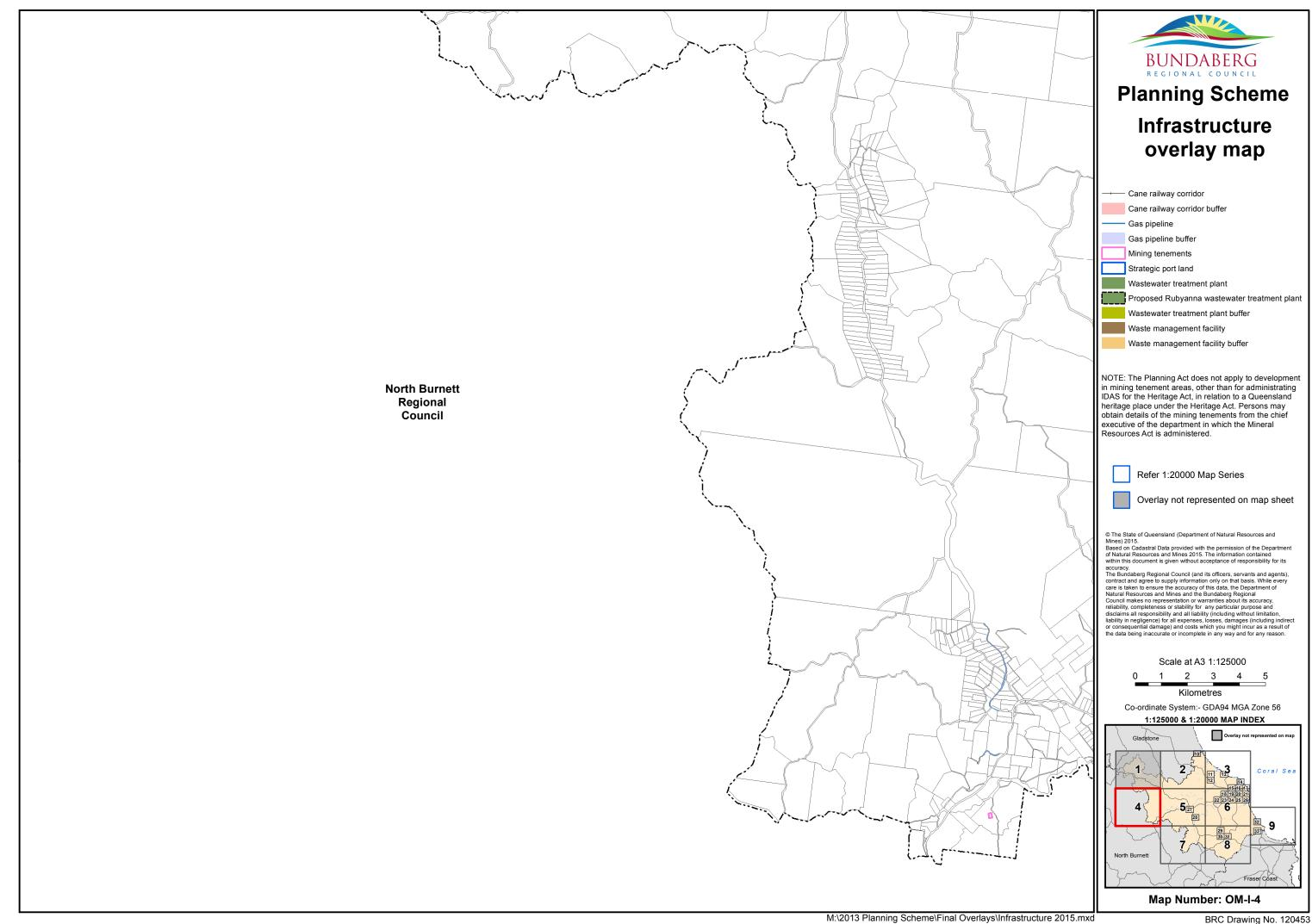


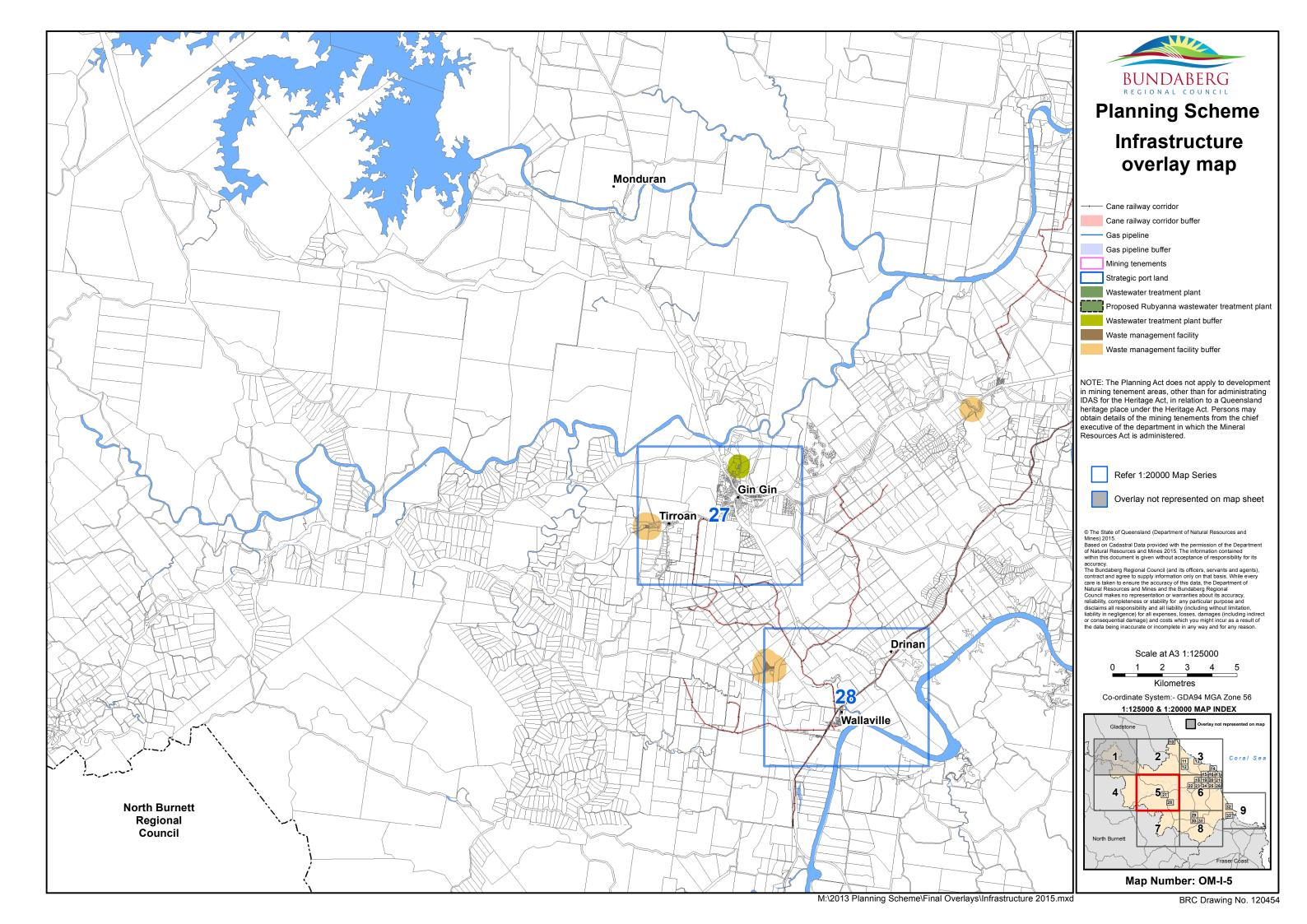


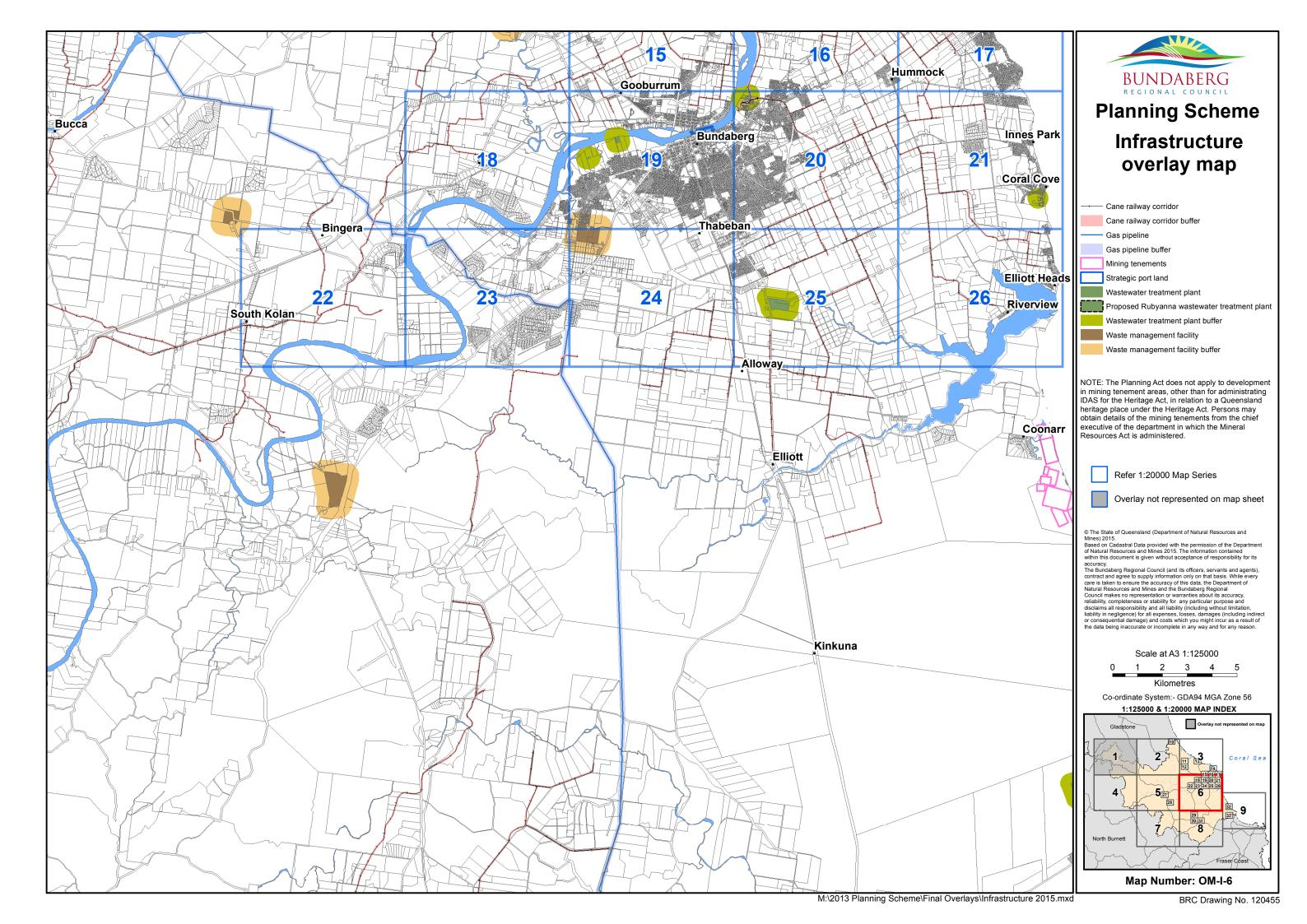


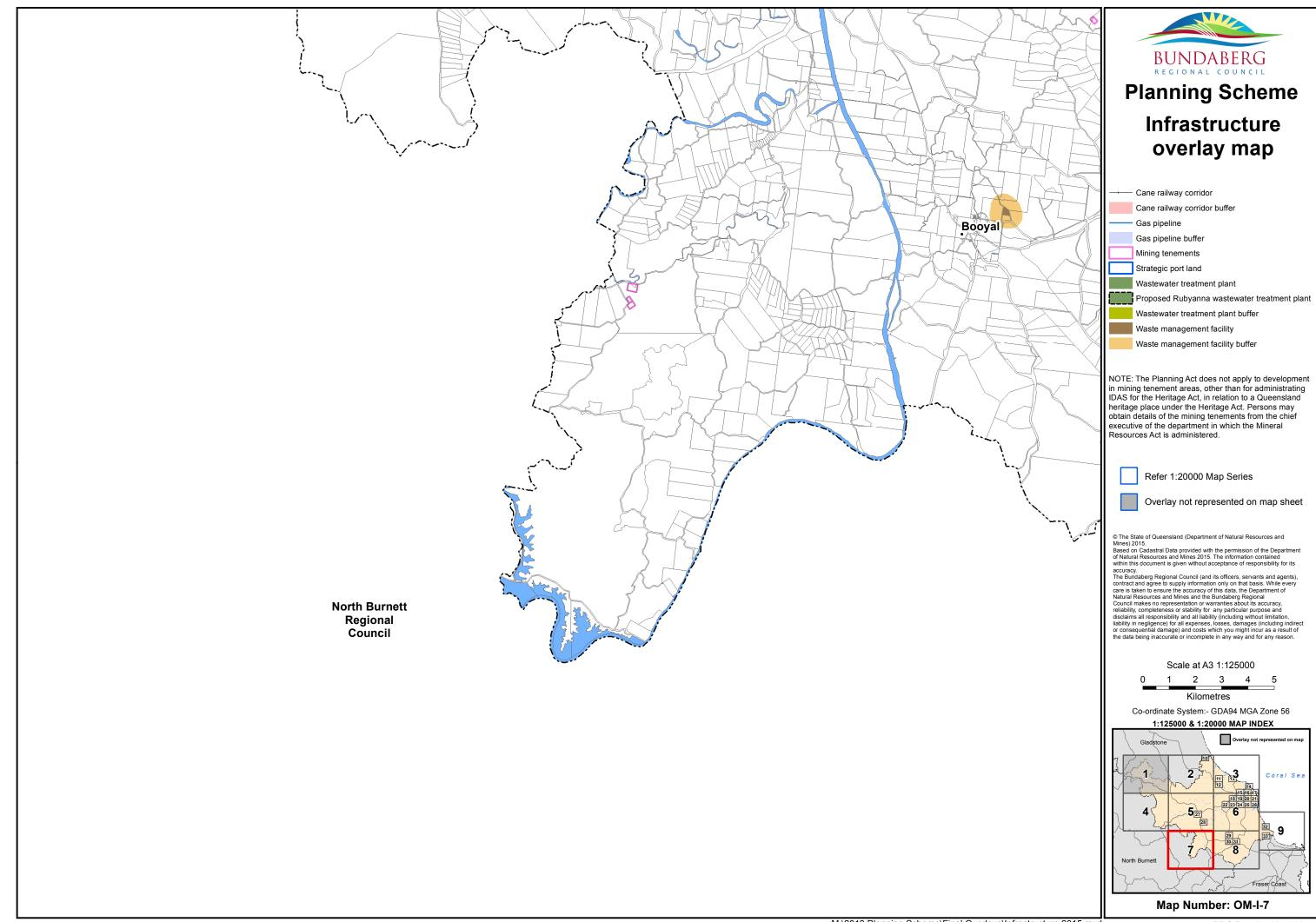


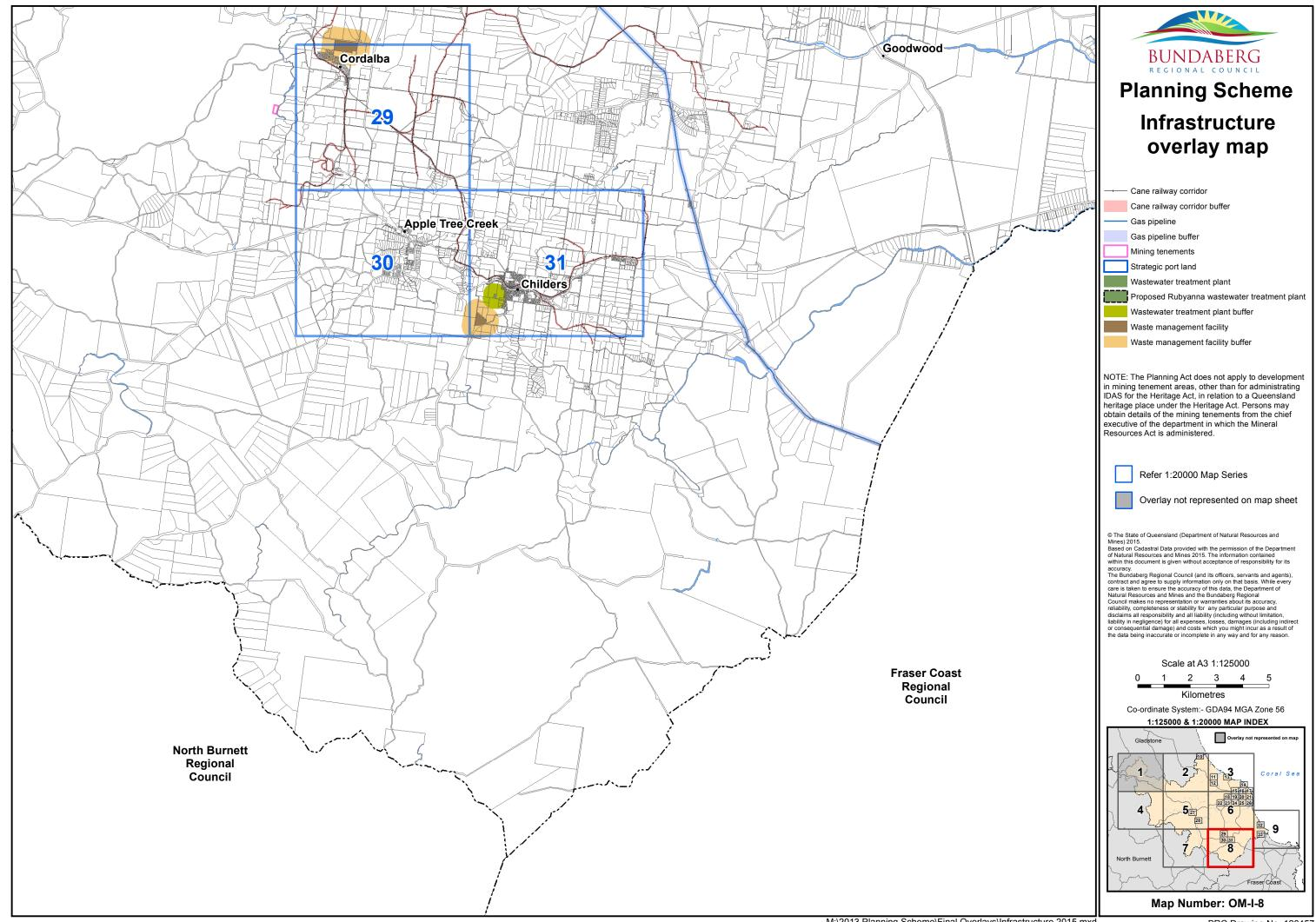




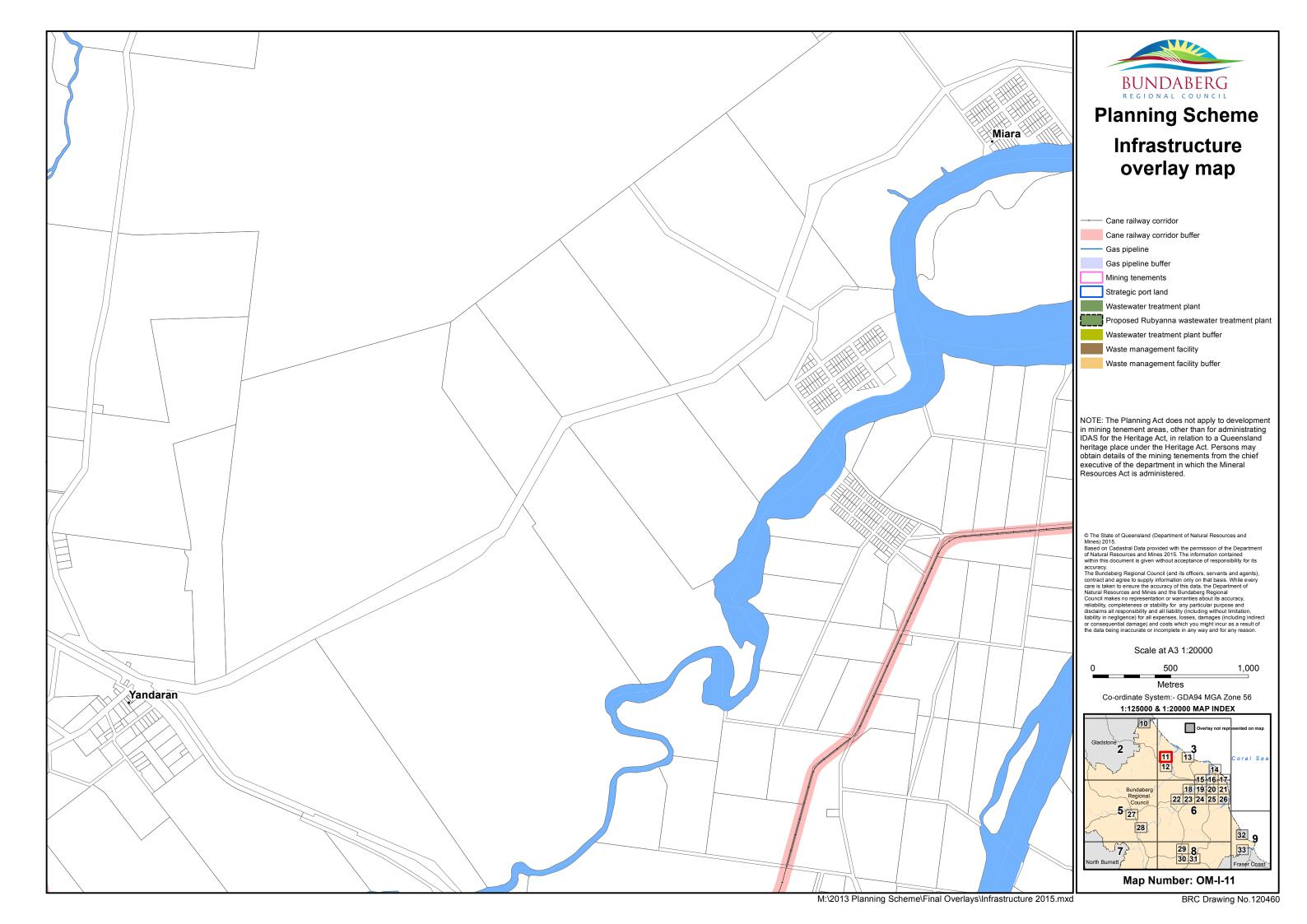


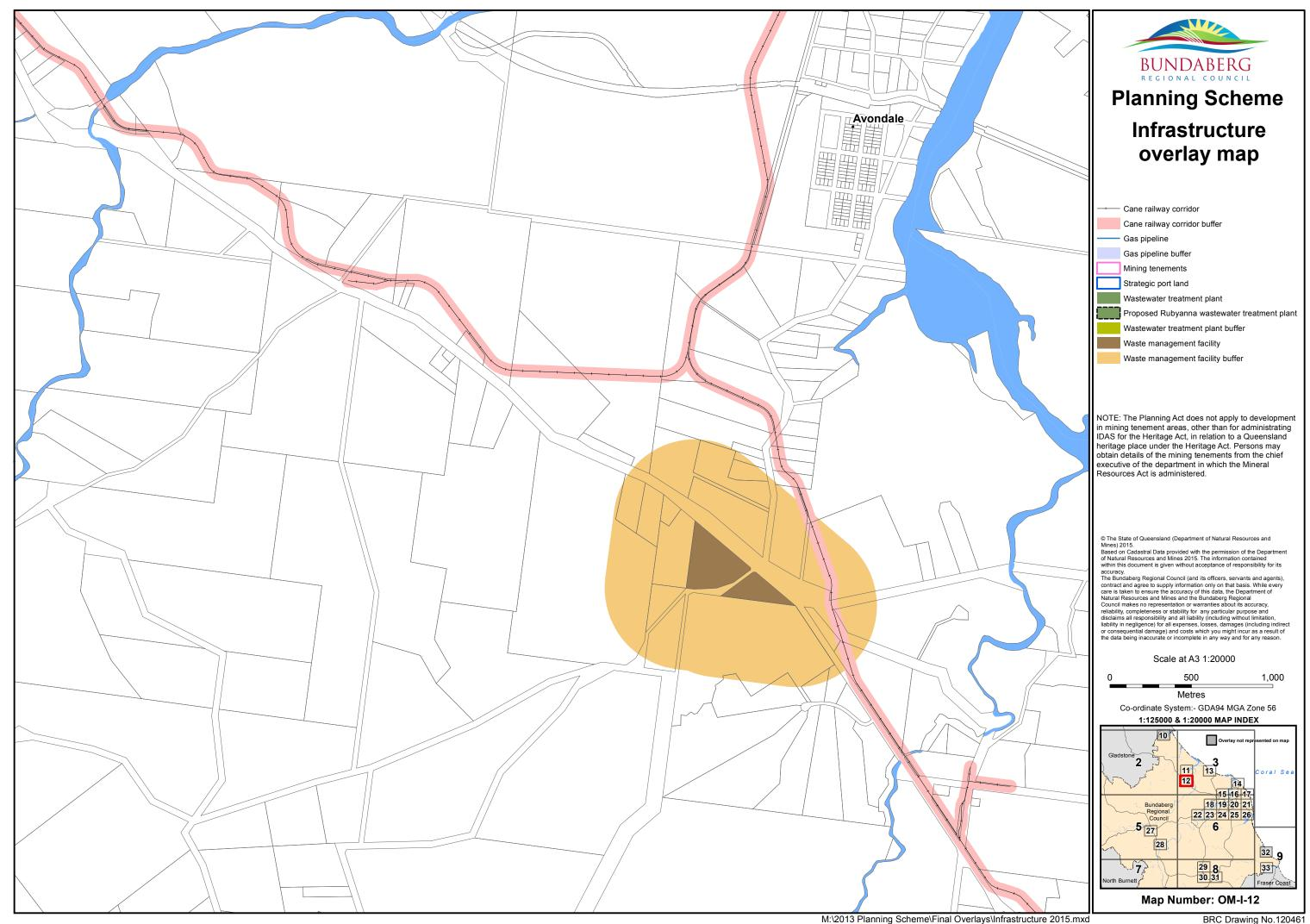


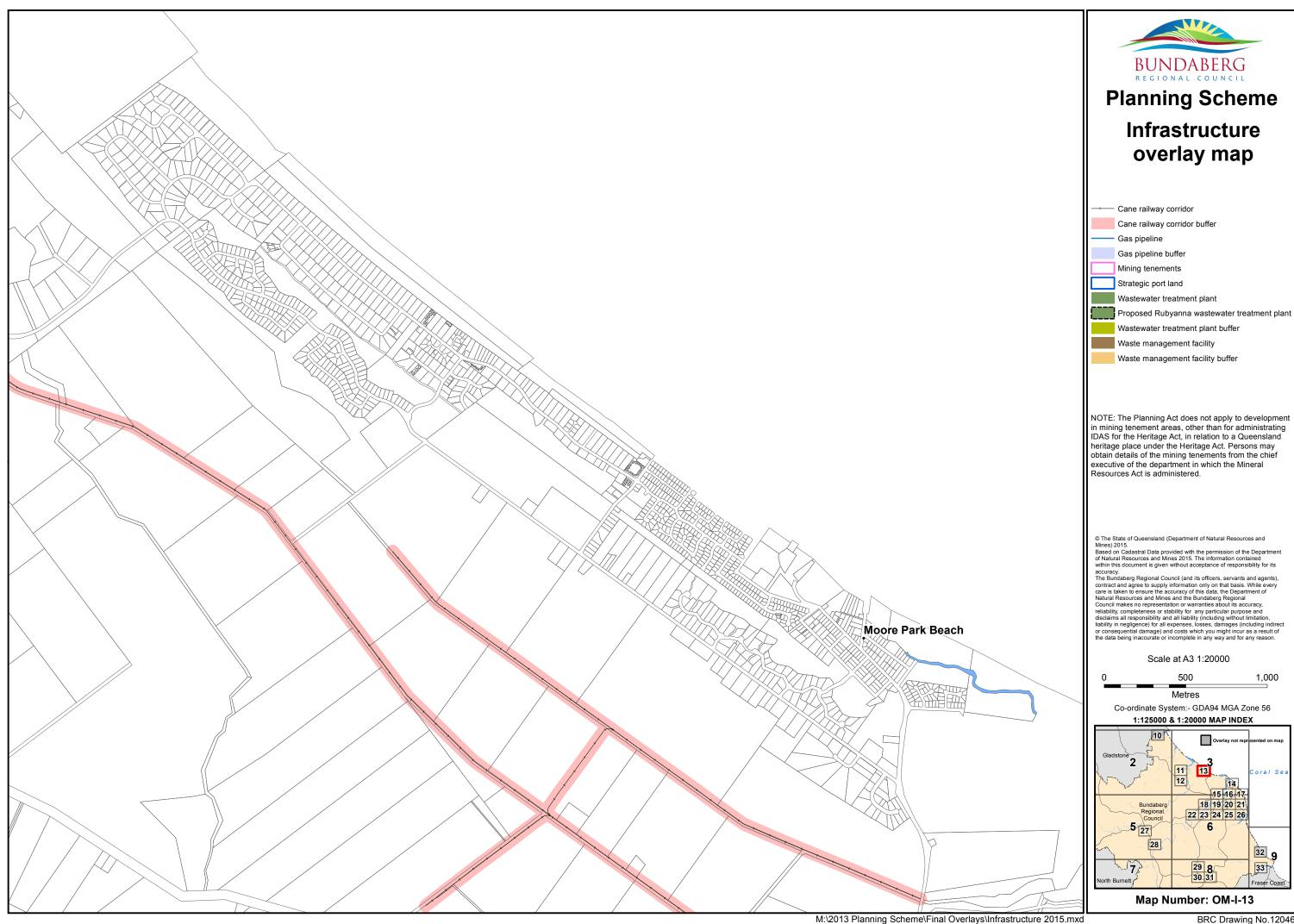


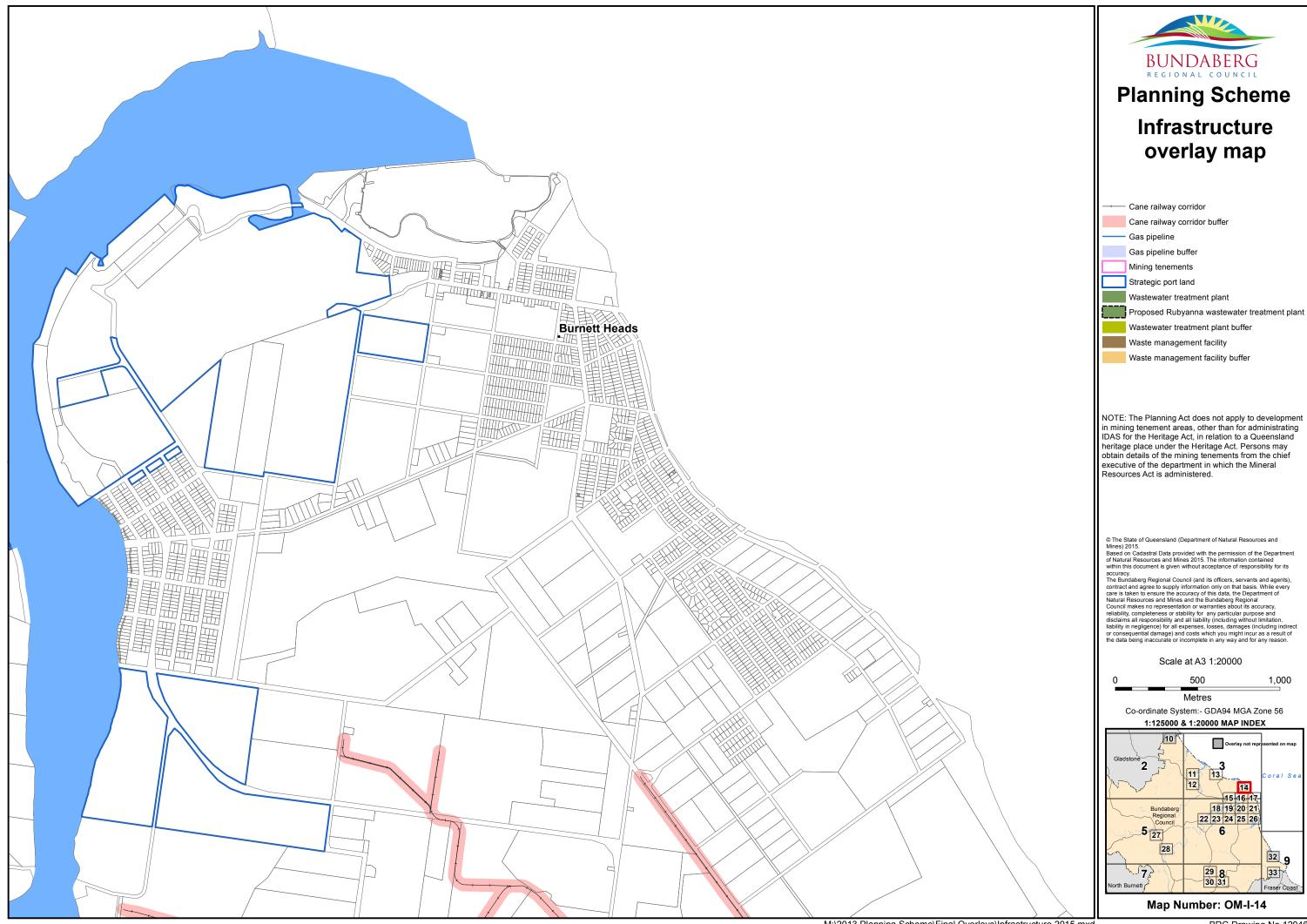


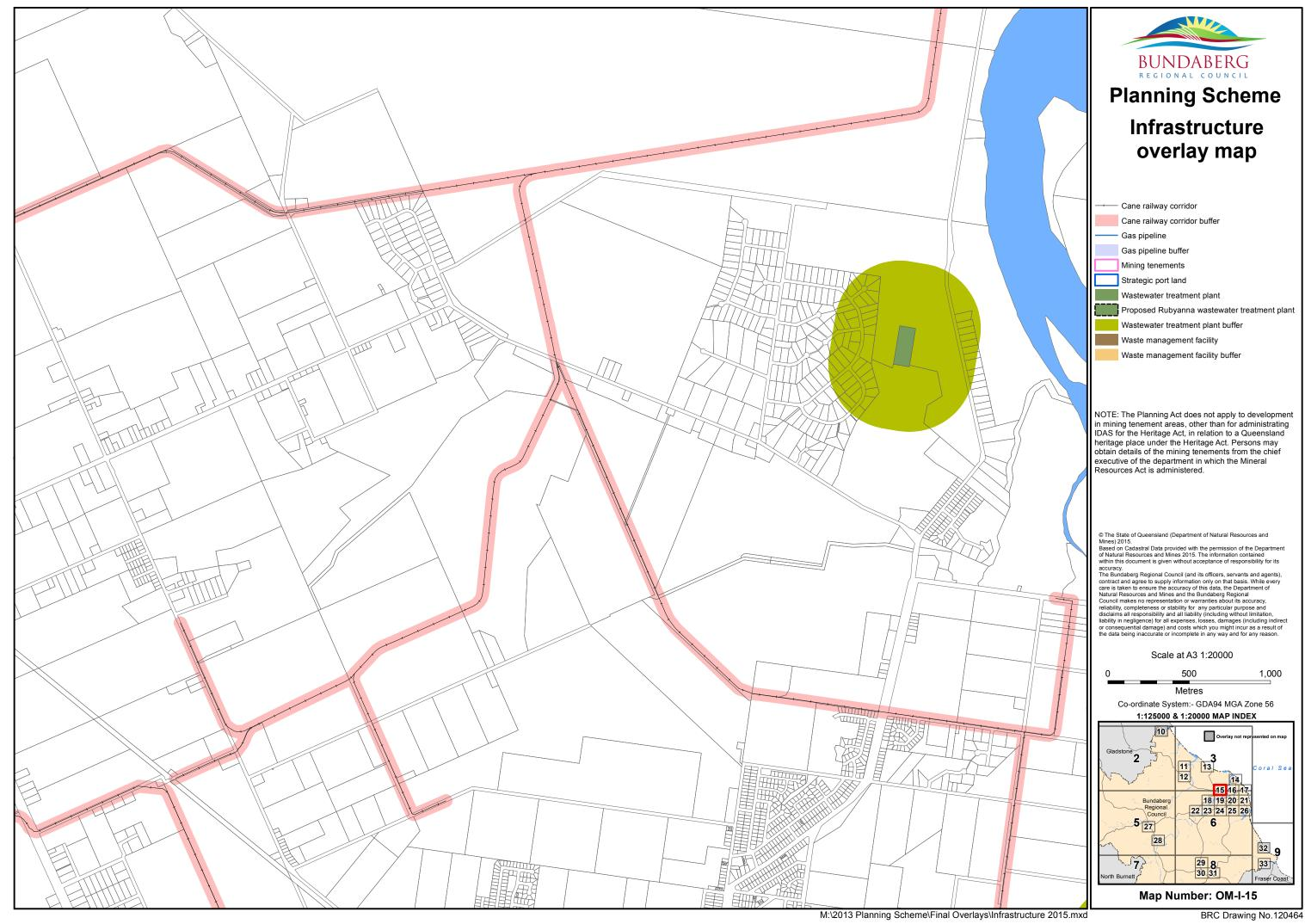


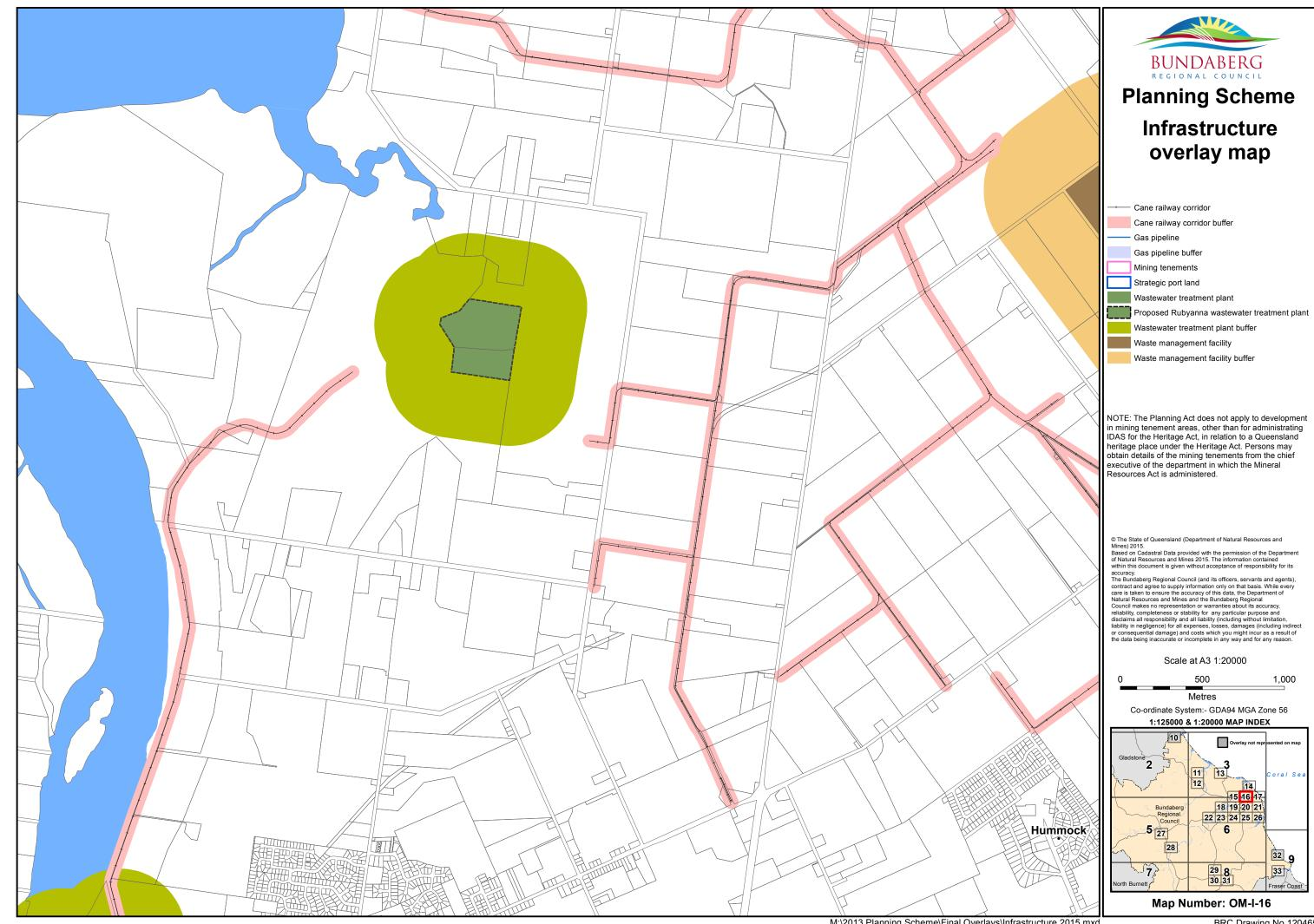


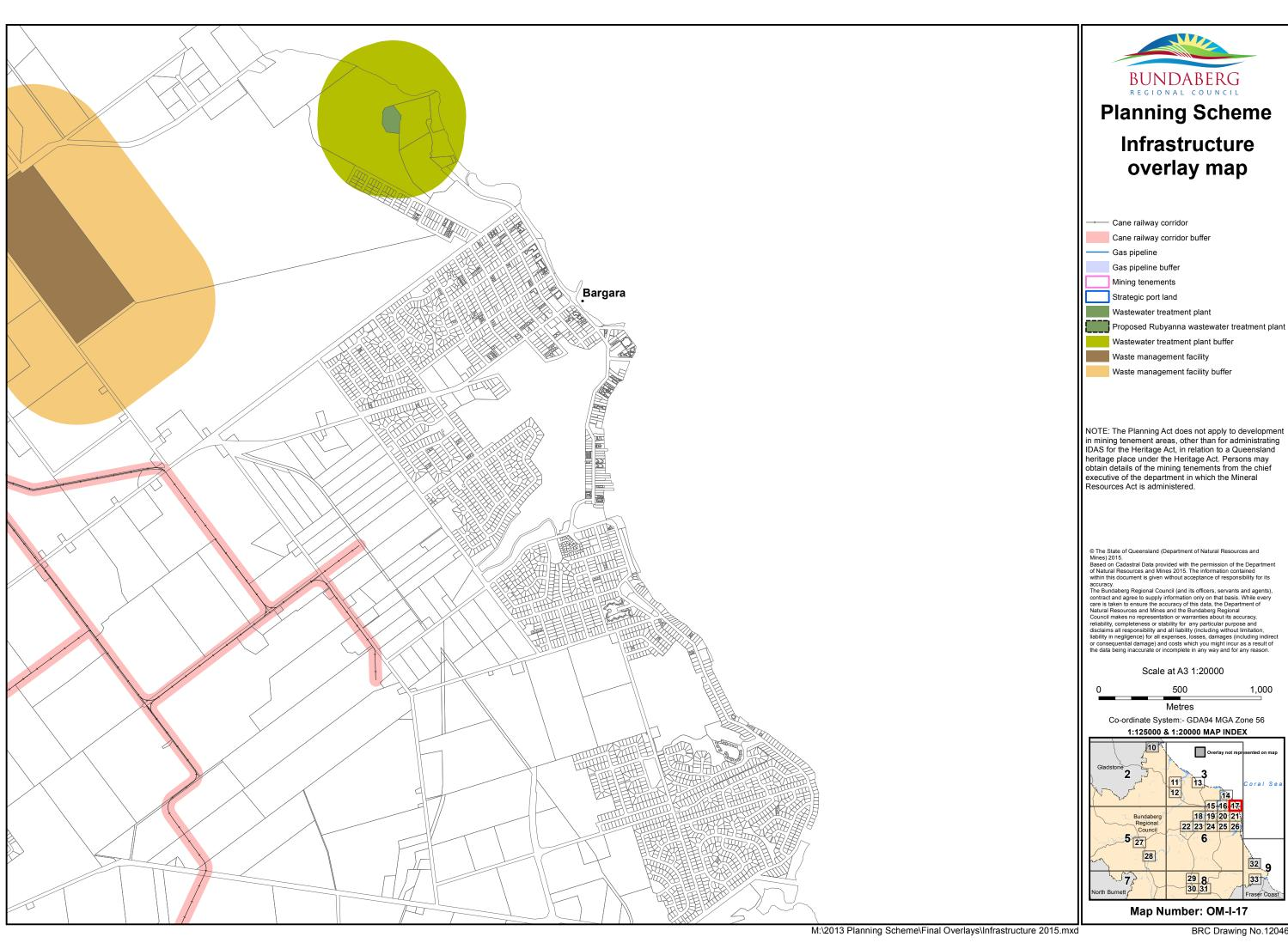






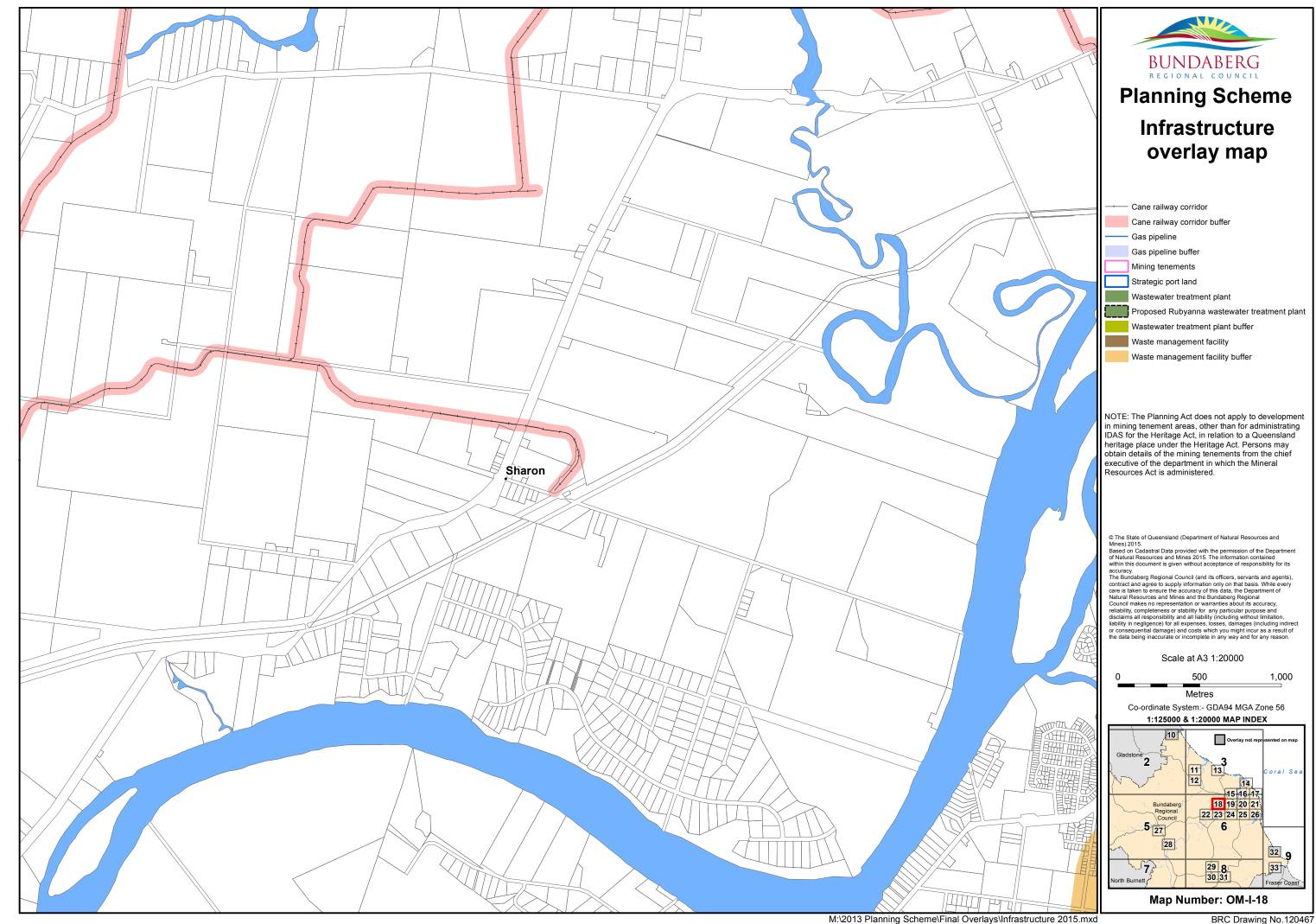


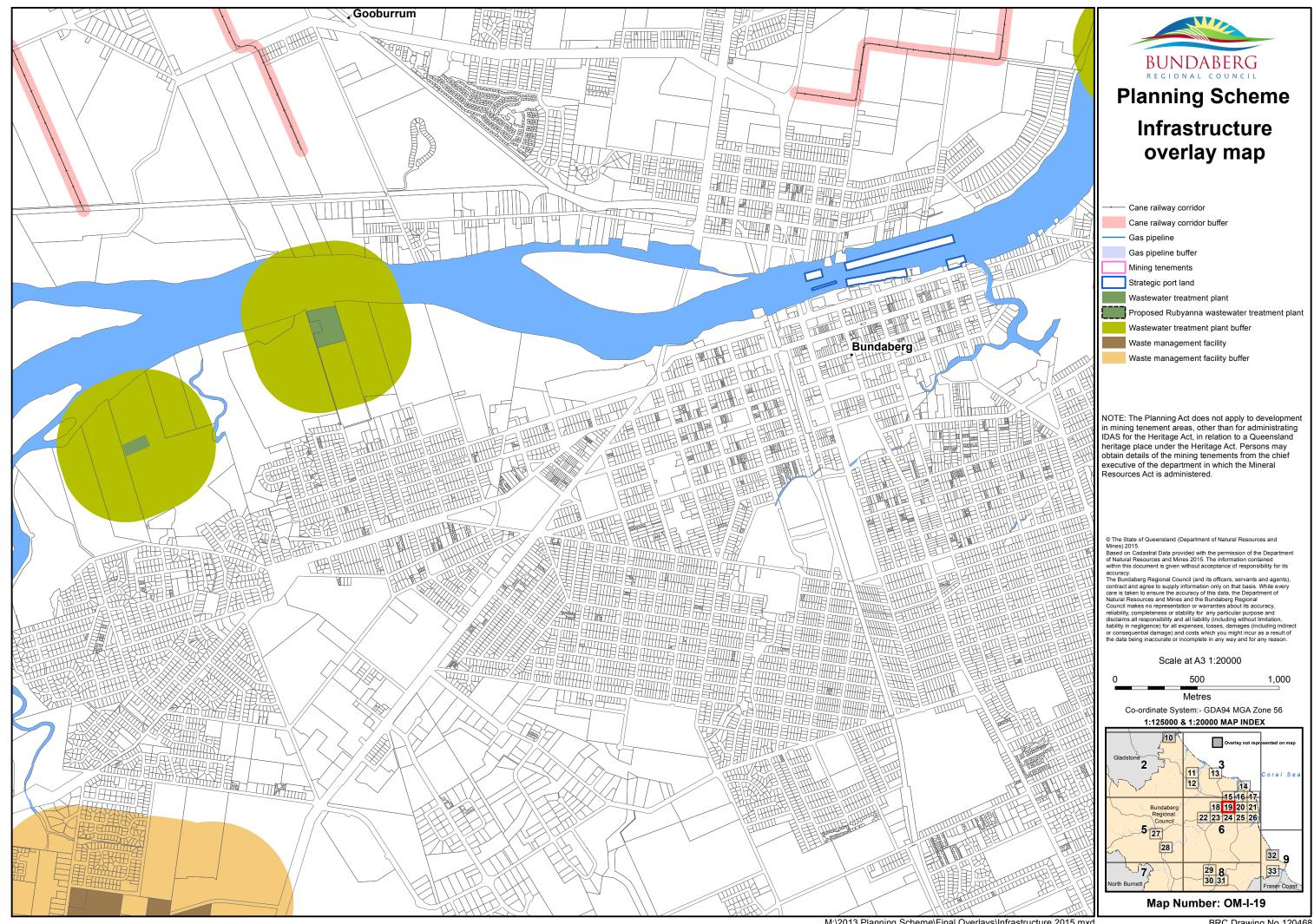


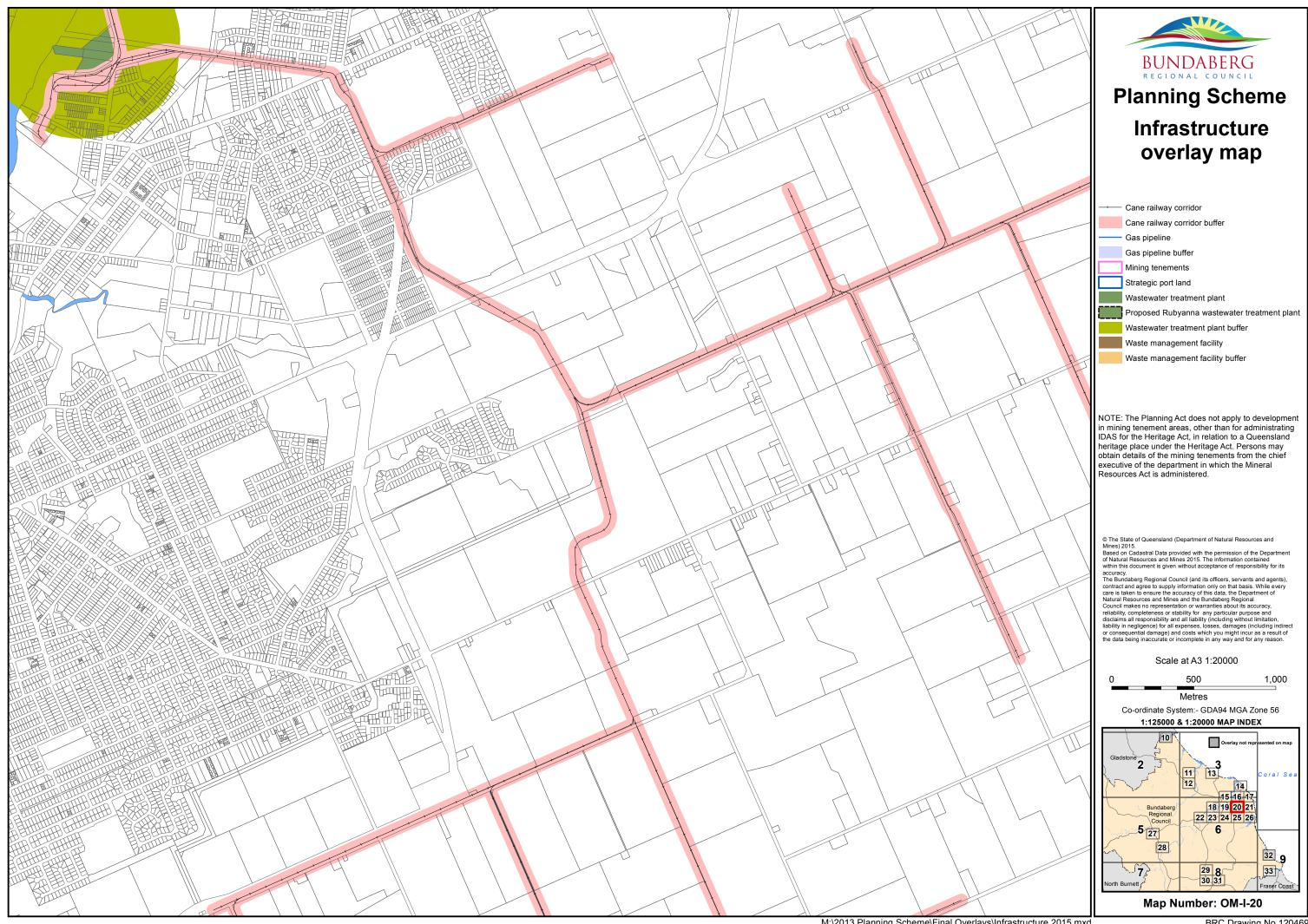


32 9

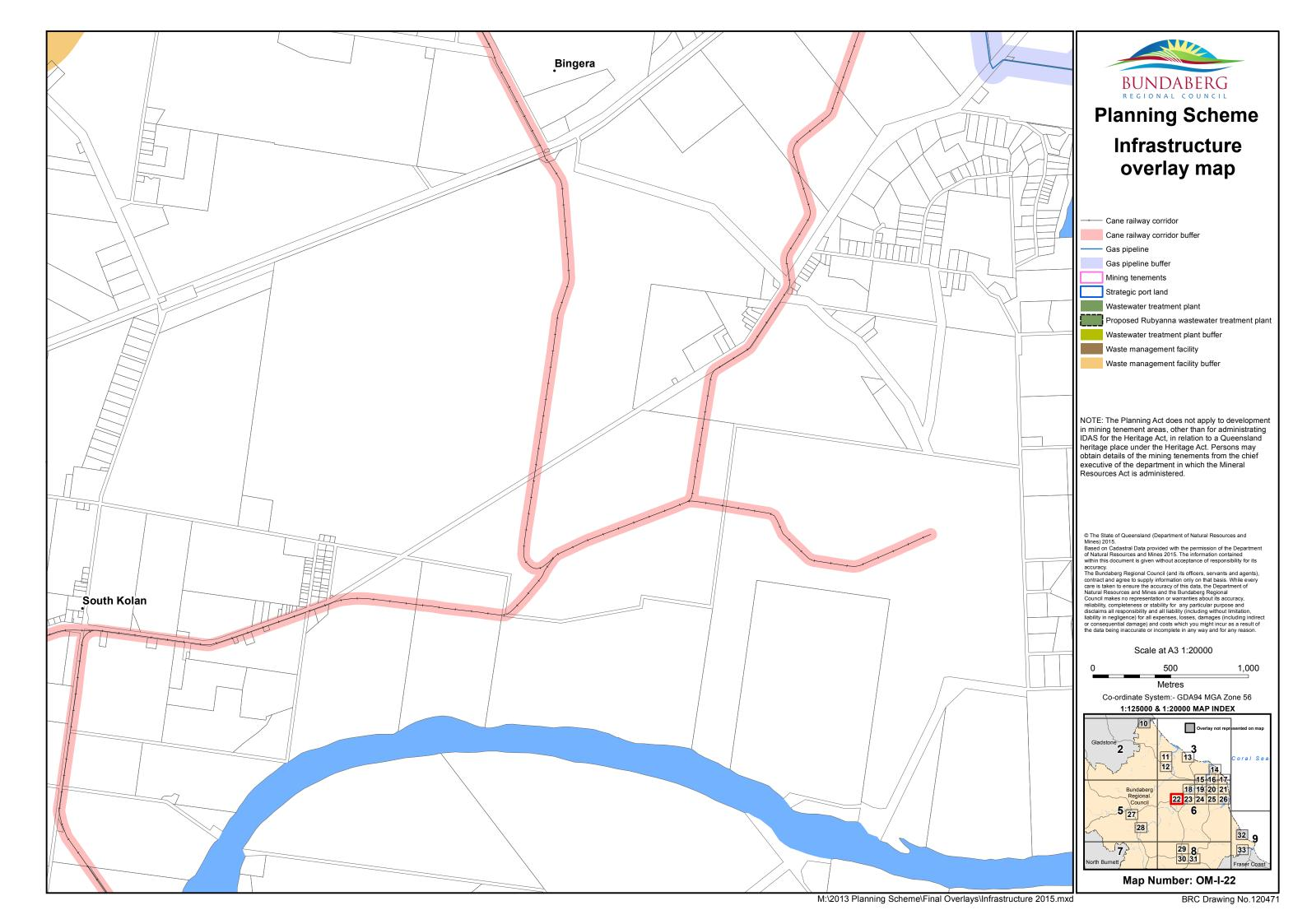
1,000

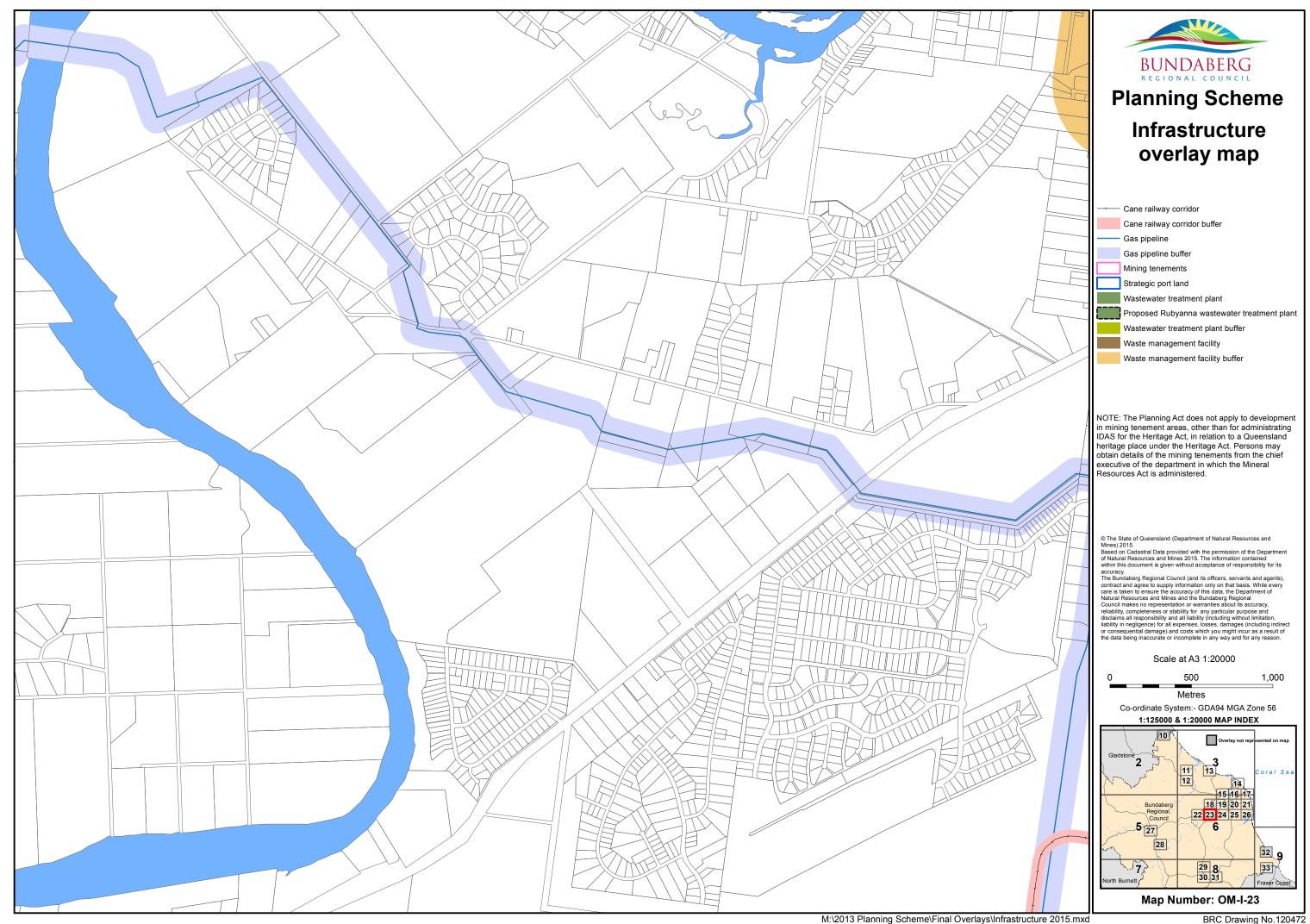




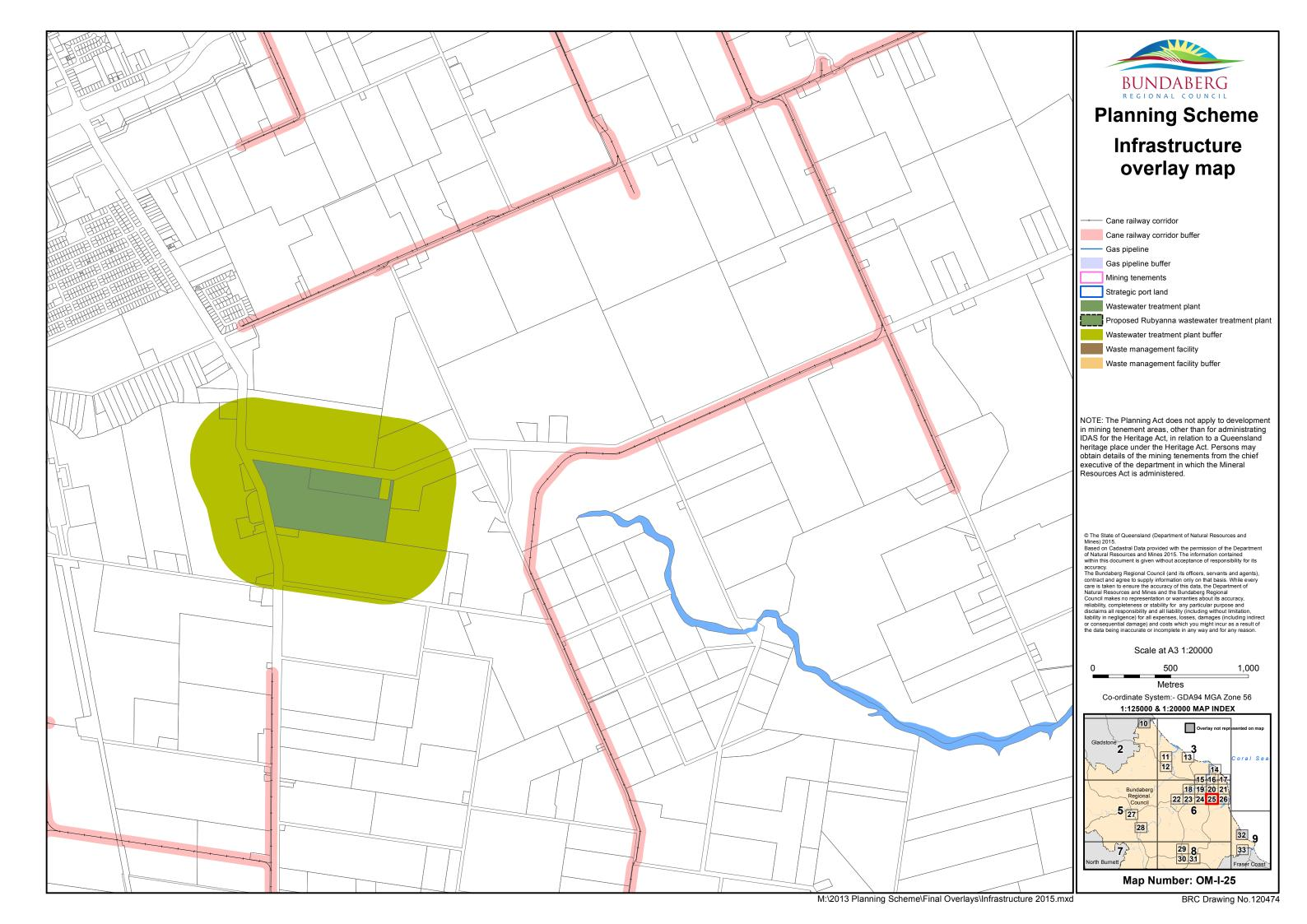


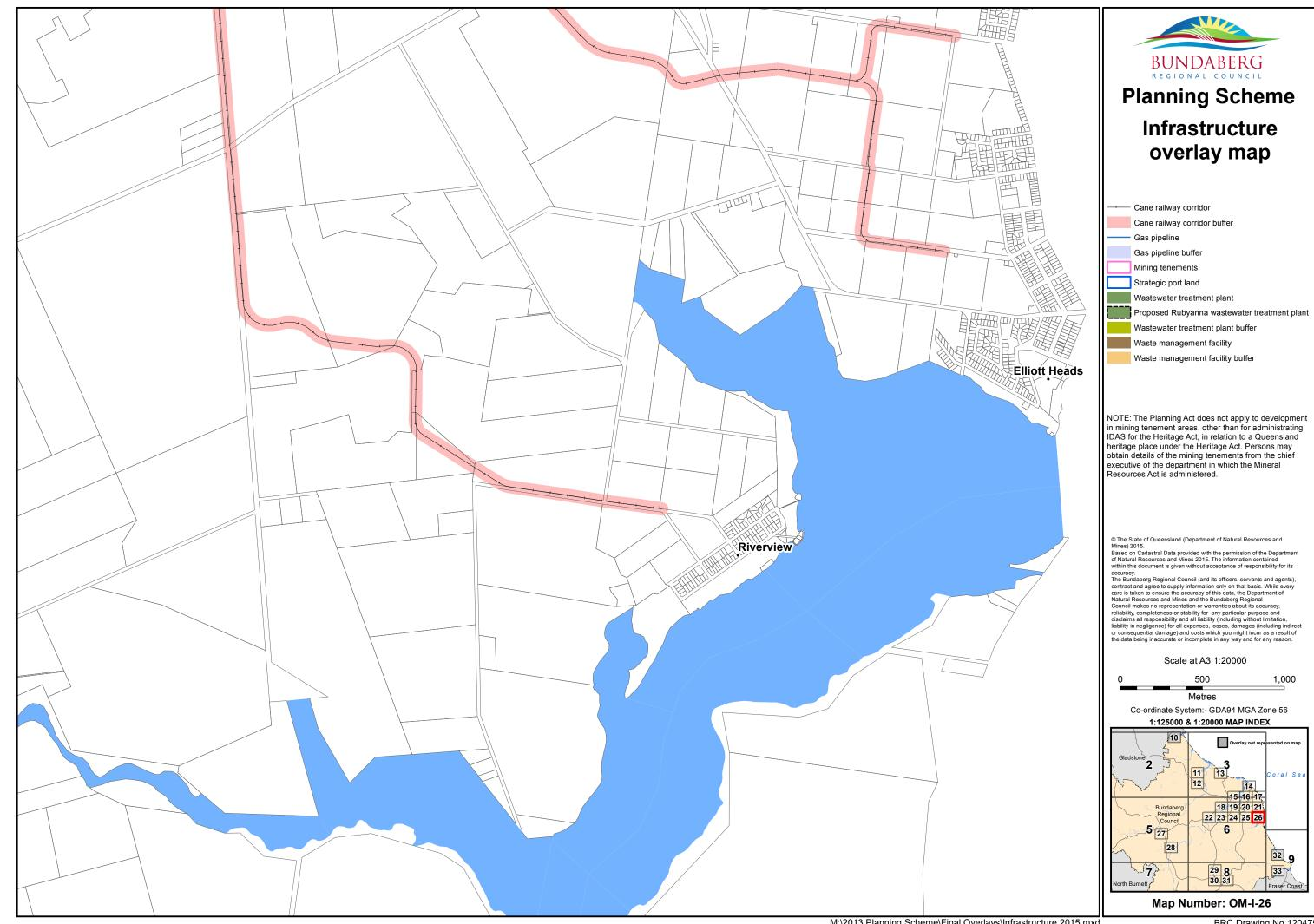




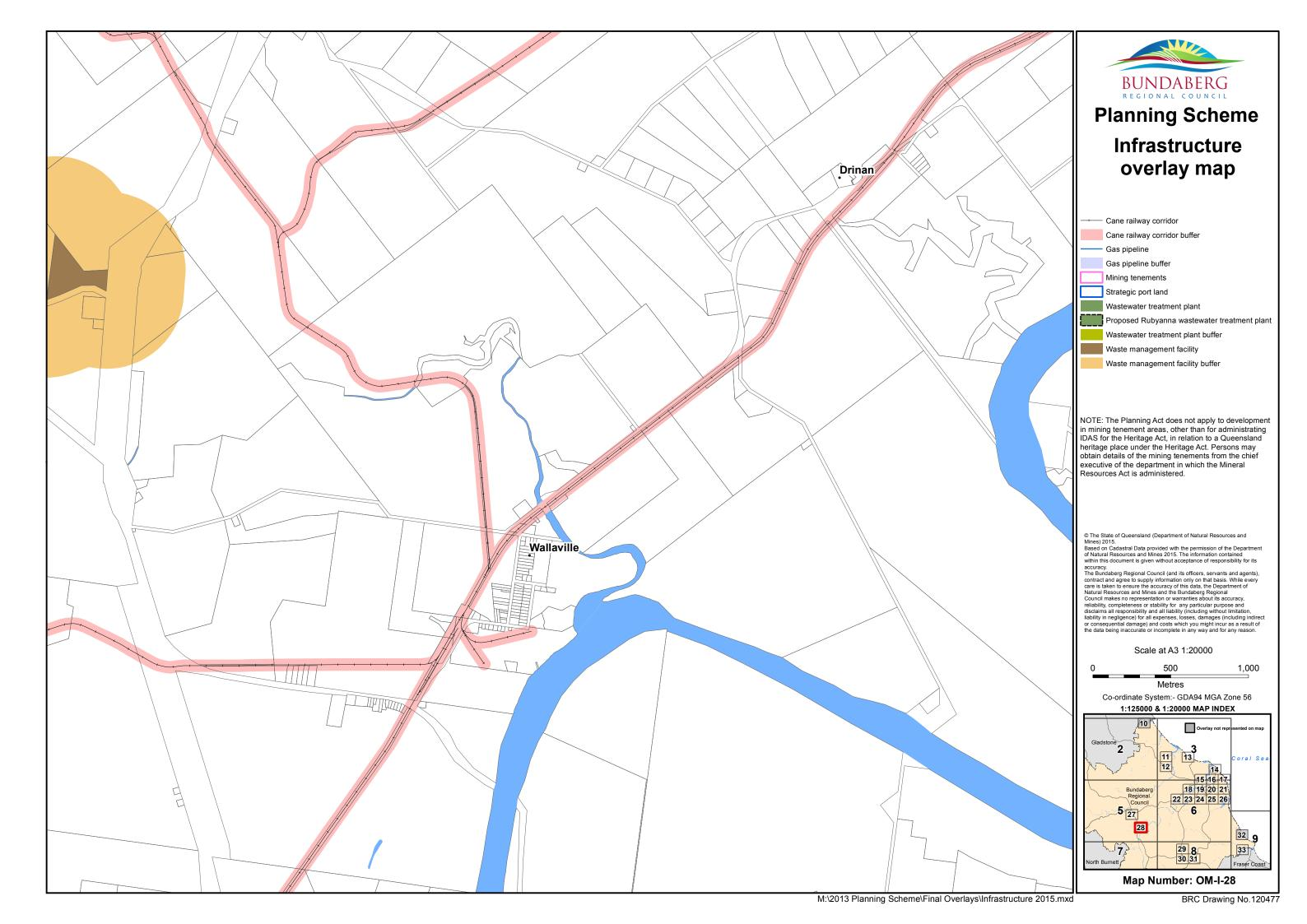


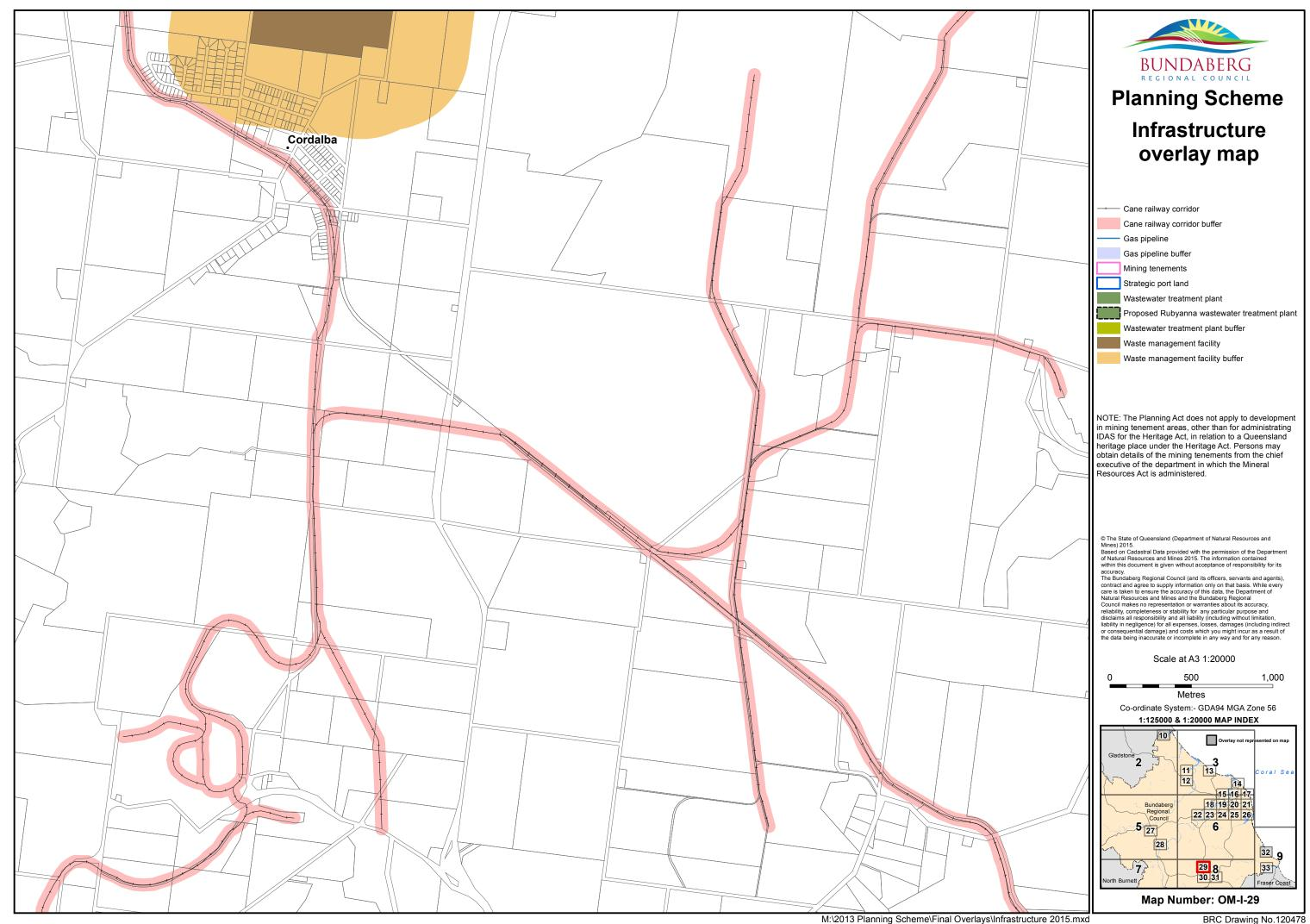






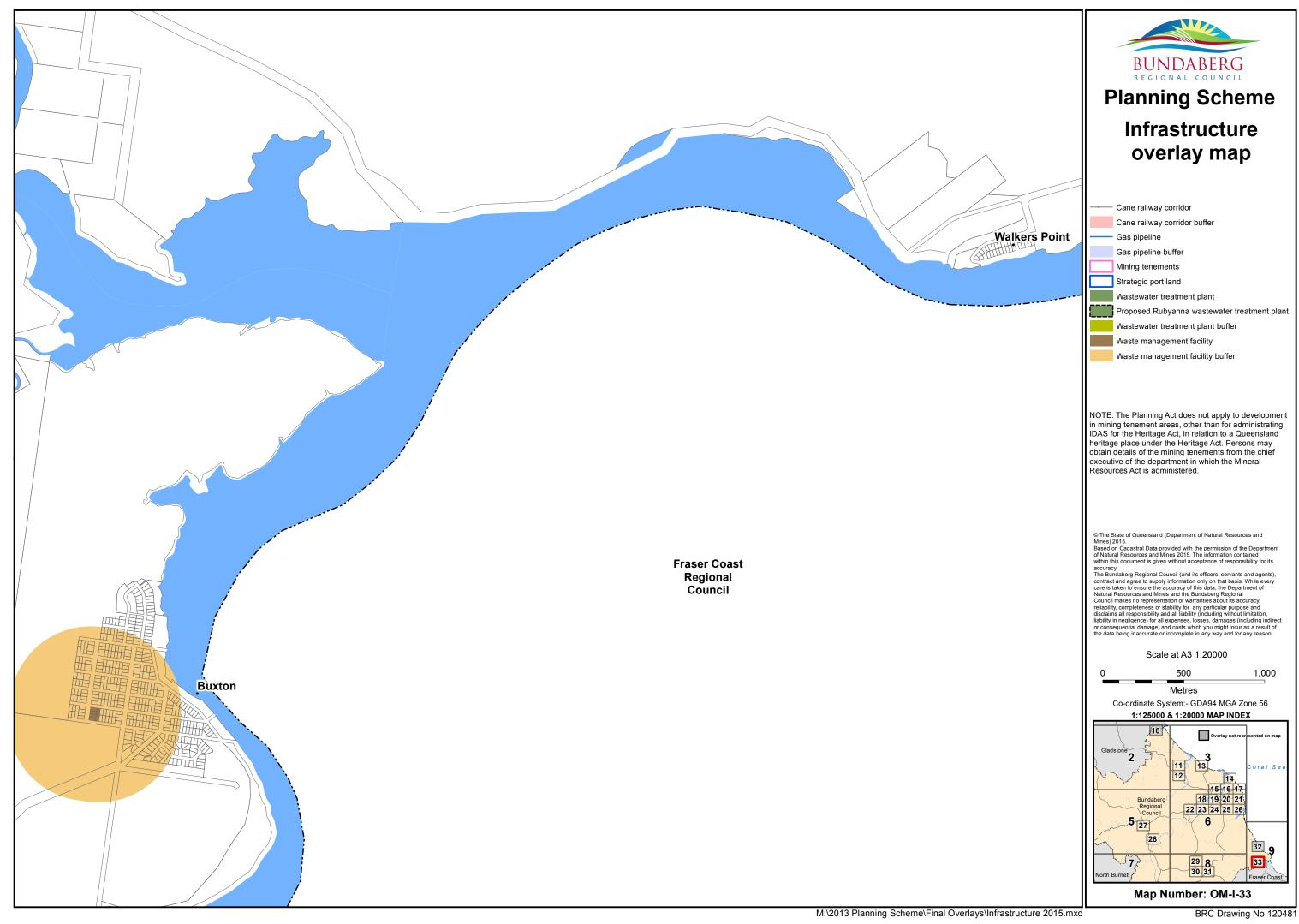


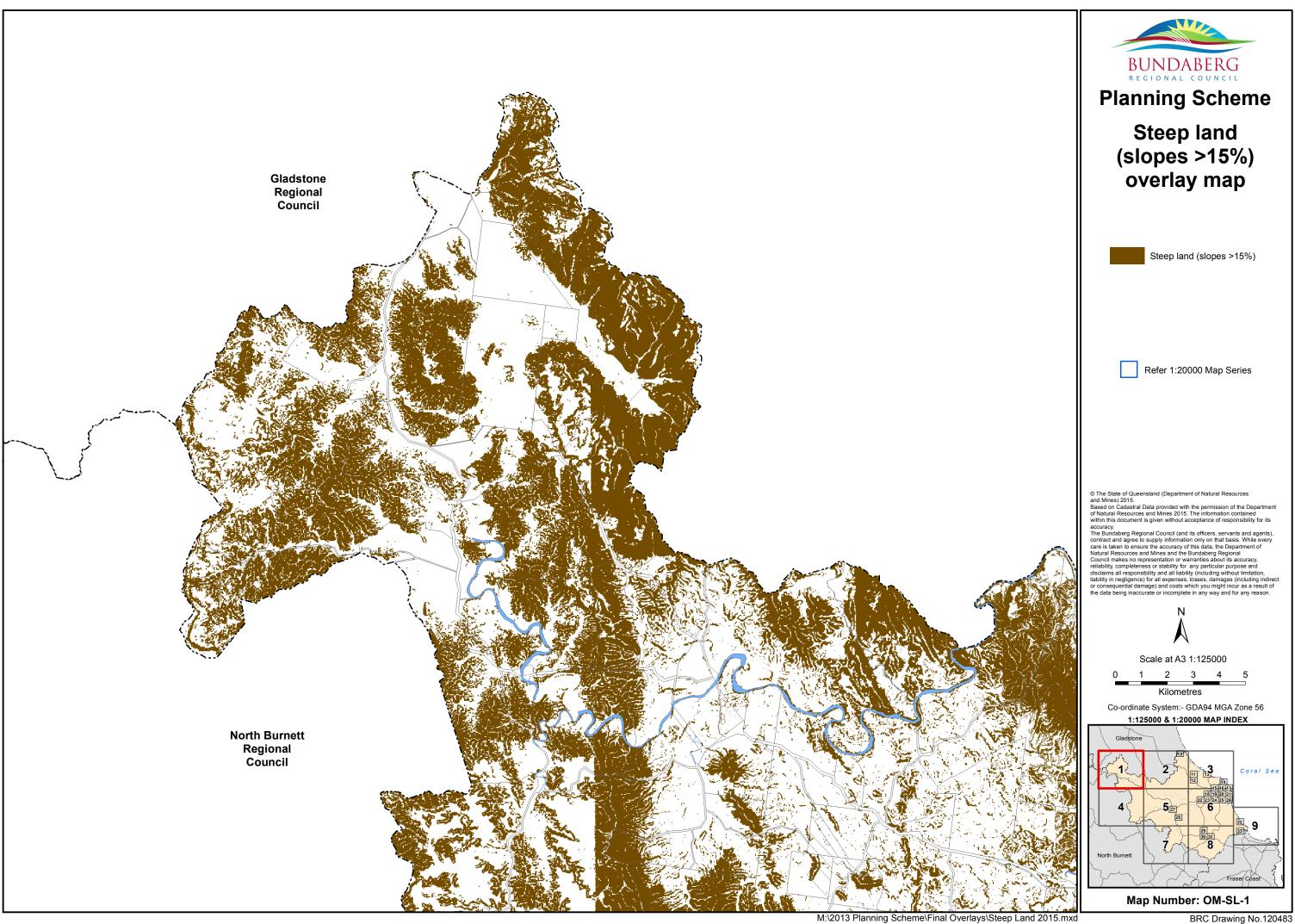


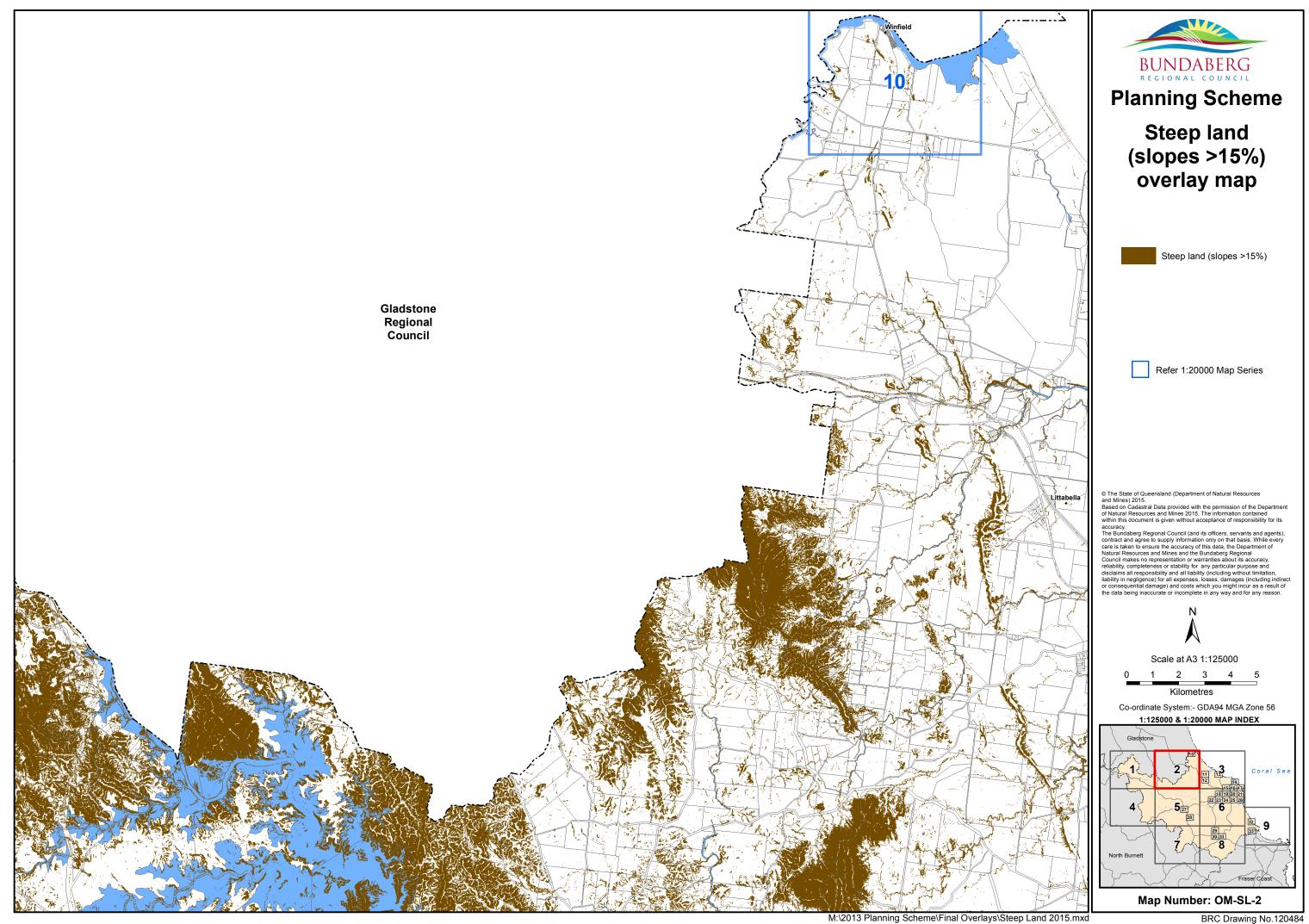


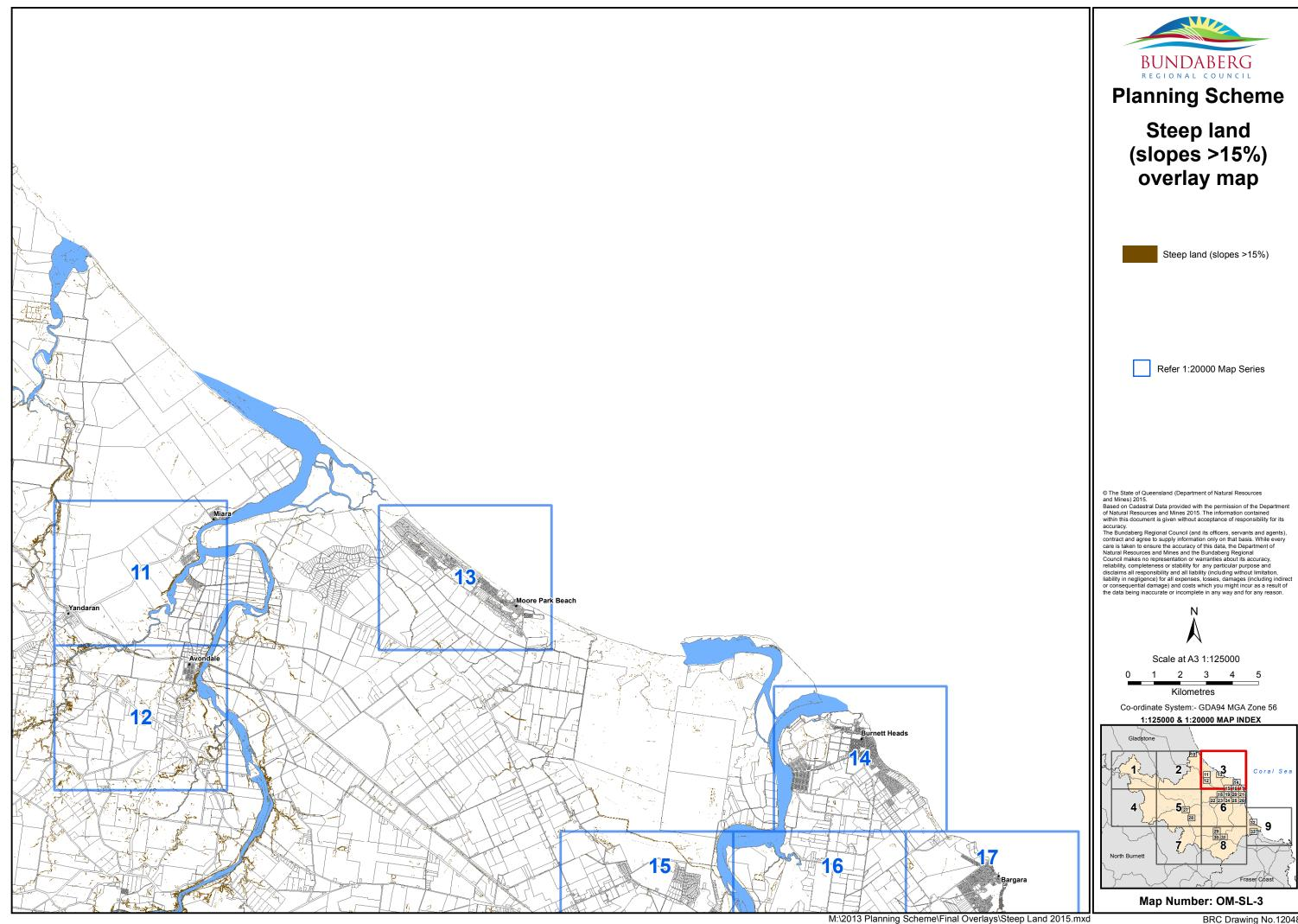


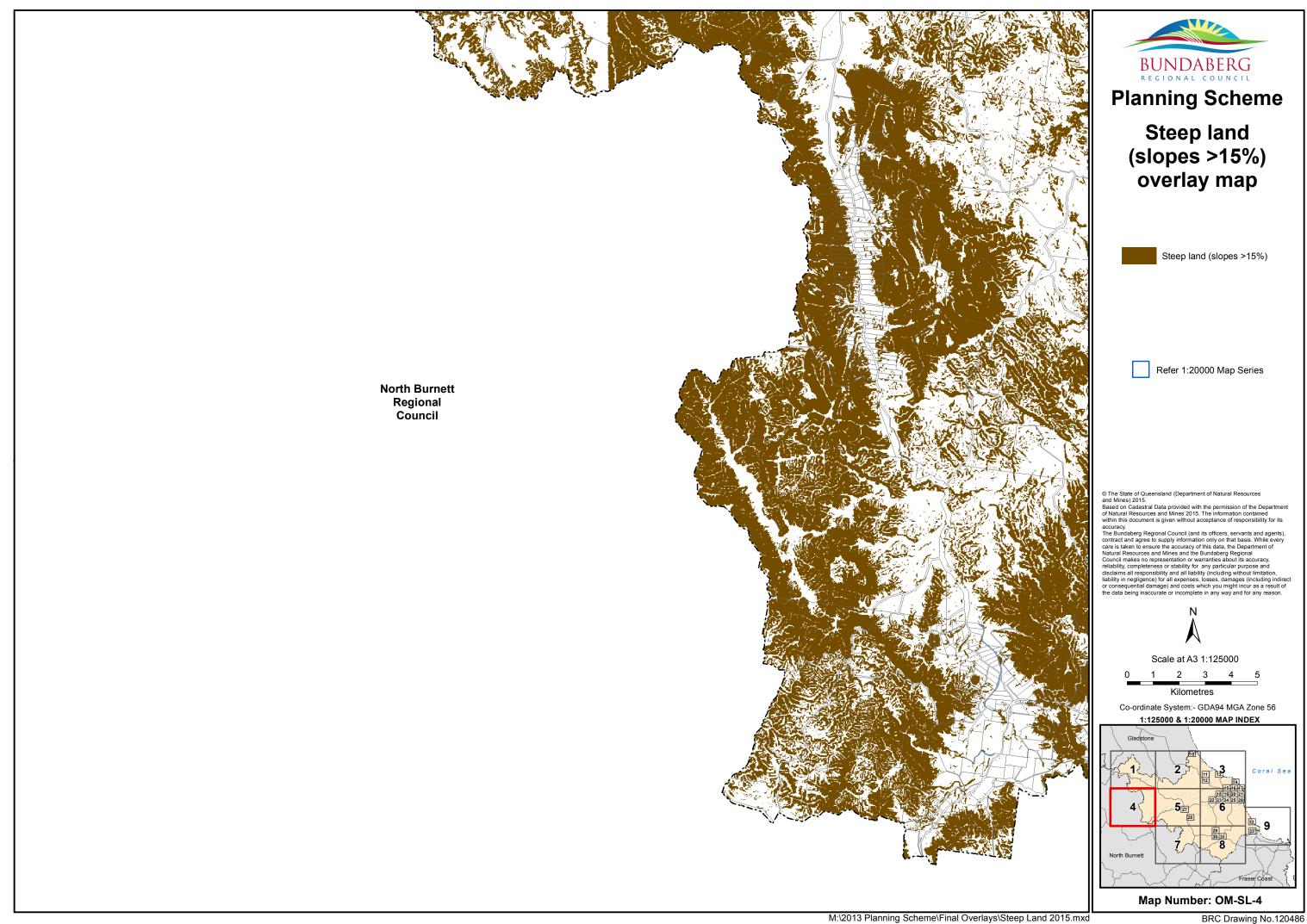


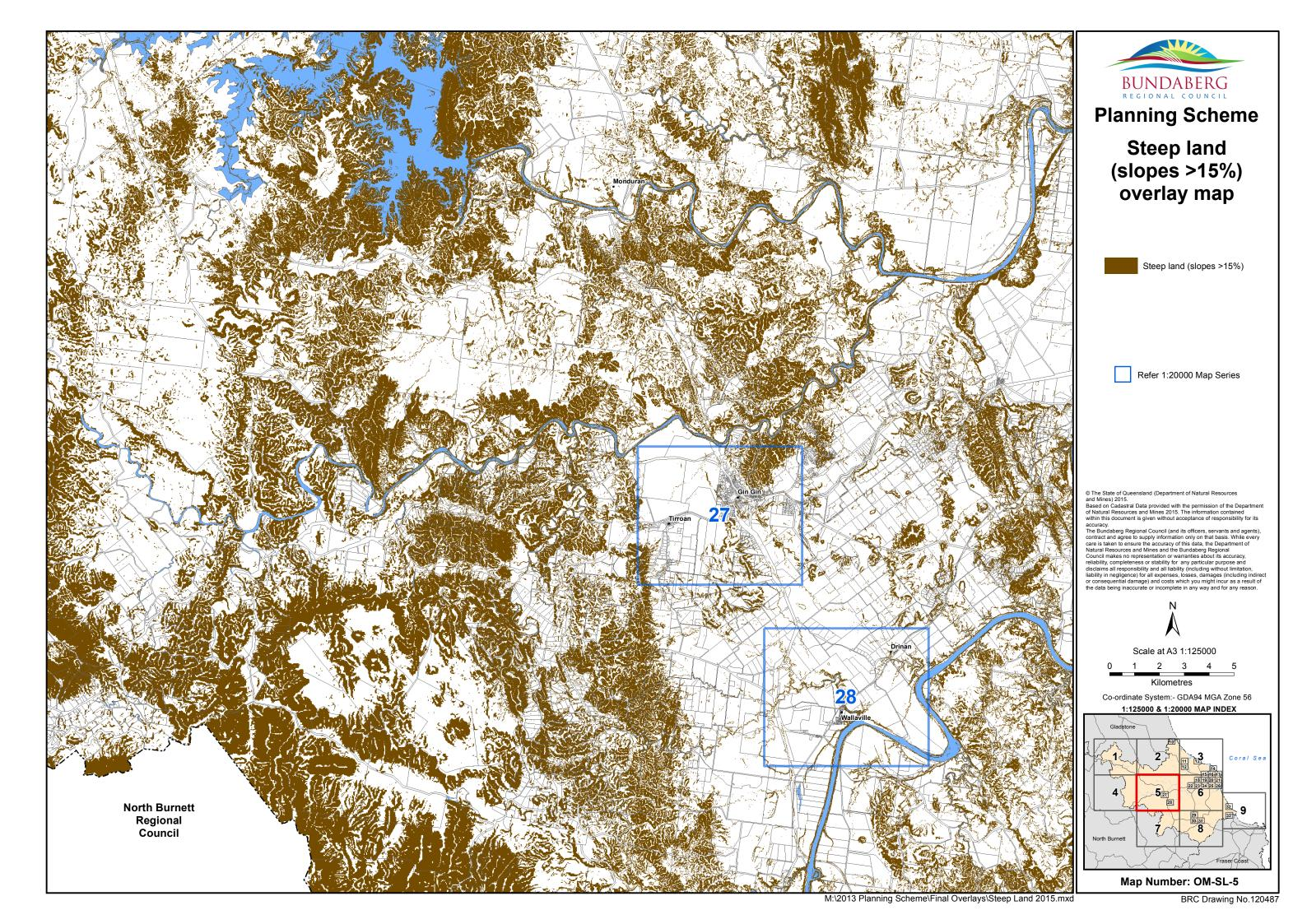


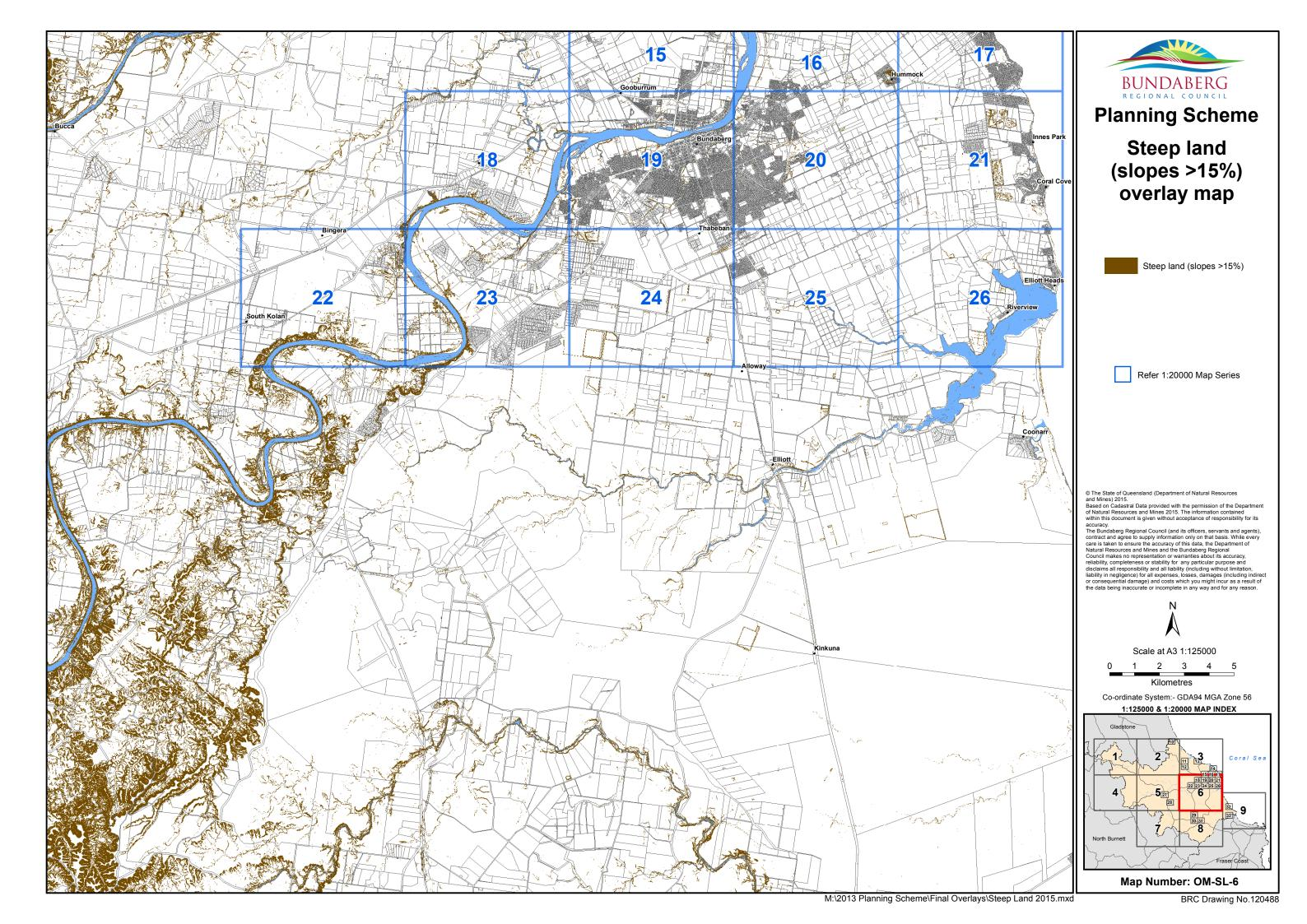


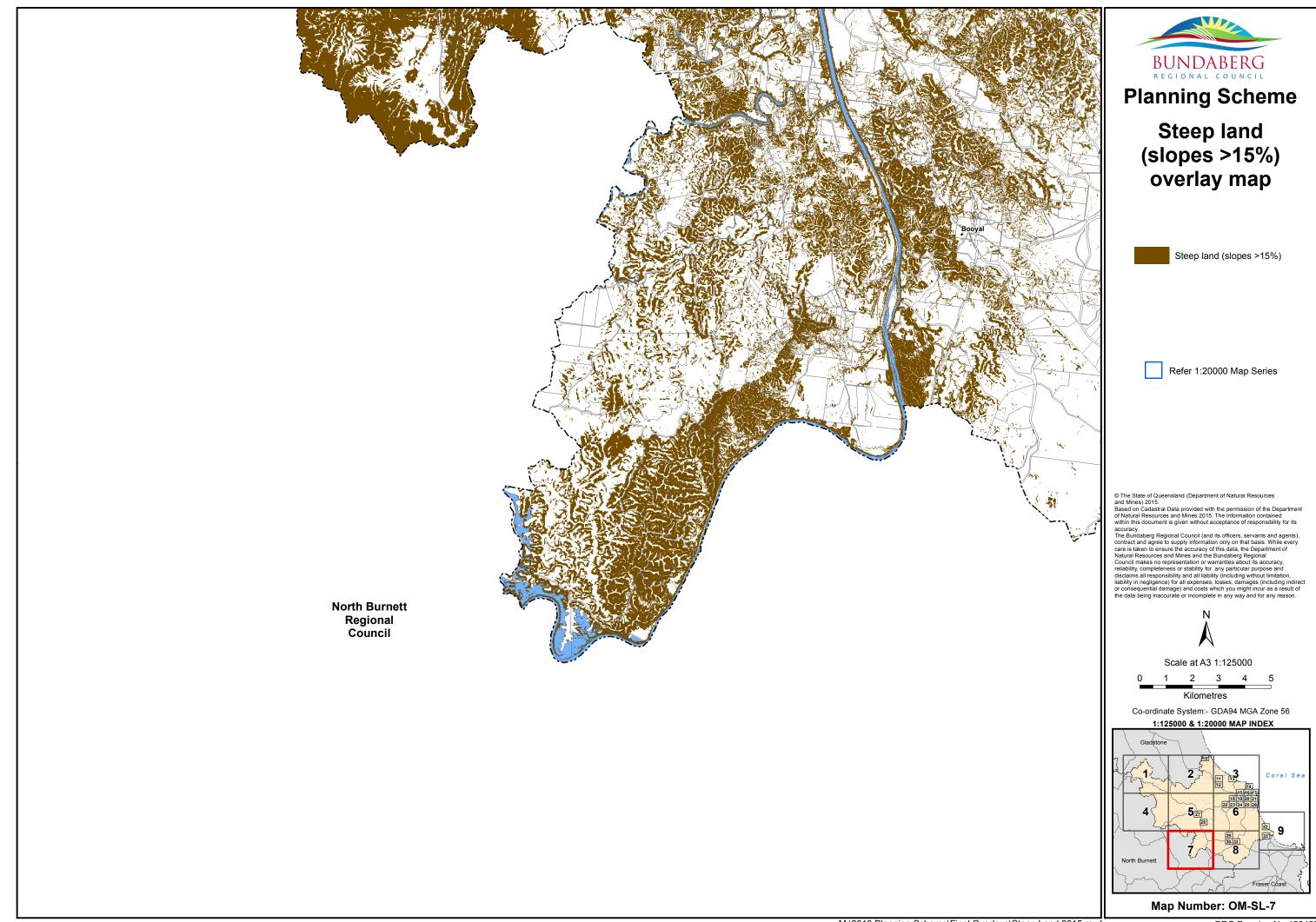


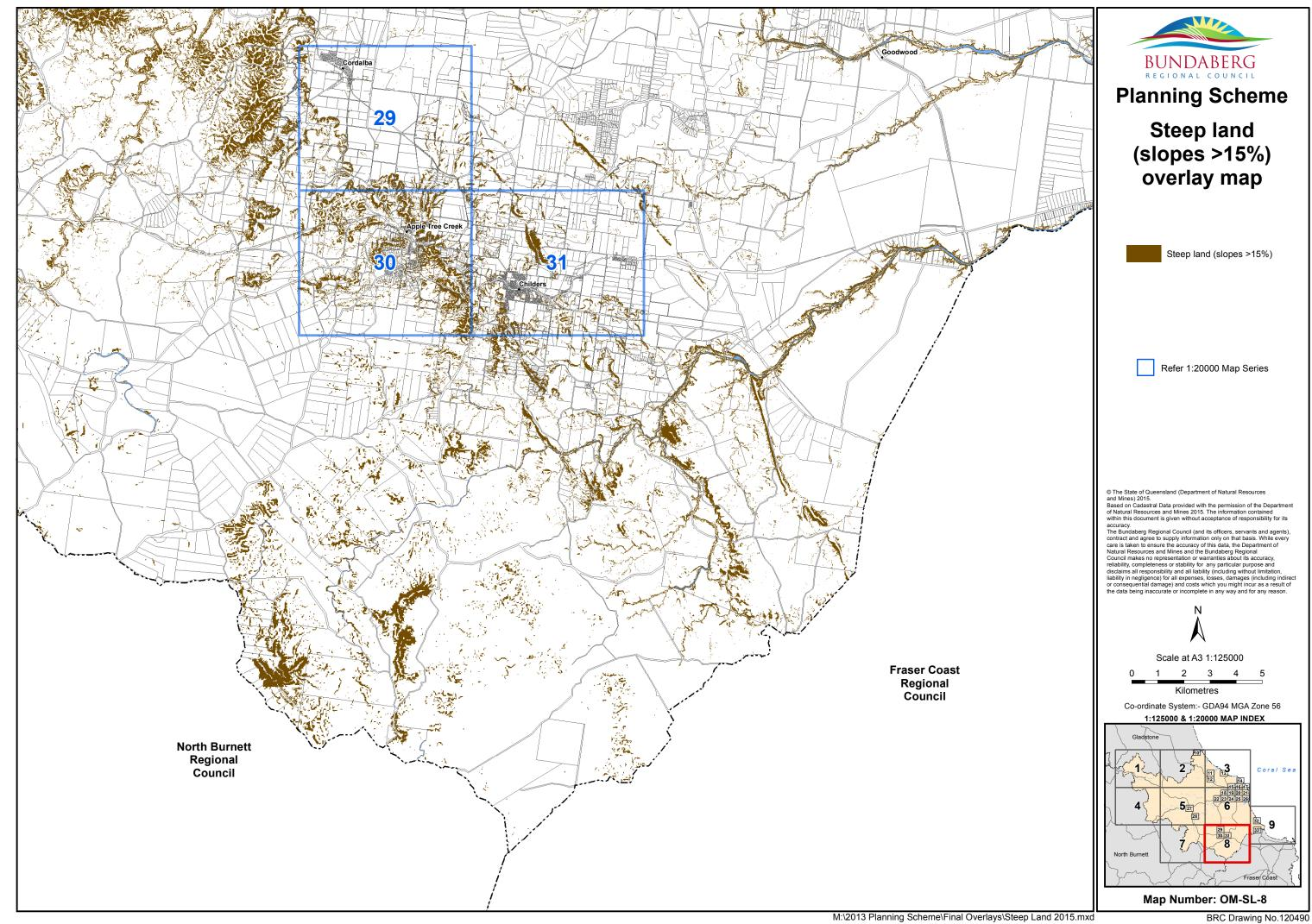


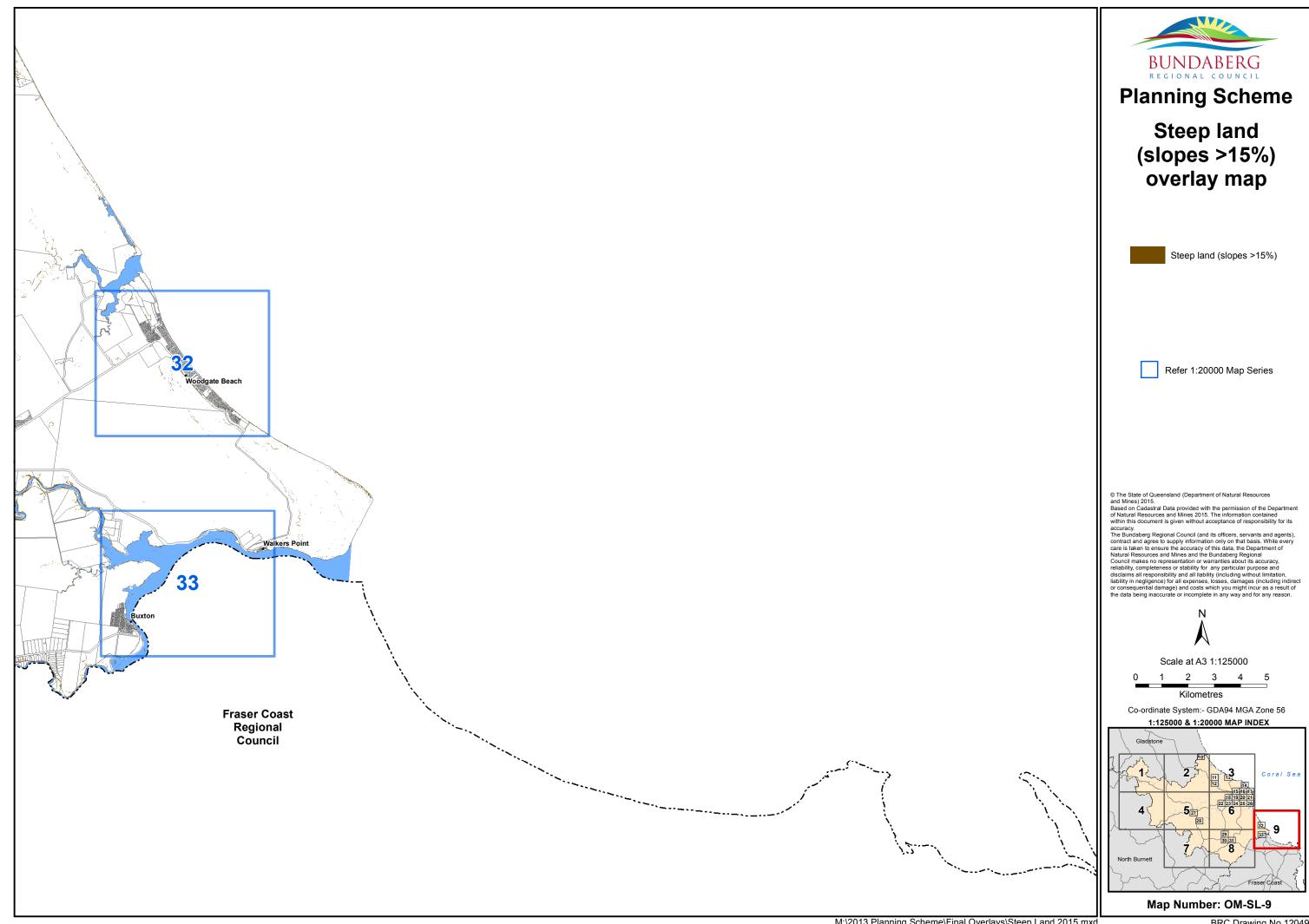
















Planning Scheme

Steep land (slopes >15%) overlay map



Steep land (slopes >15%)

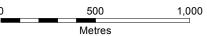
© The State of Queensland (Department of Natural Resources and Mines) 2015.

Based on Cadastral Data provided with the permission of the Department of Natural Resources and Mines 2015. The information contained within this document is given without acceptance of responsibility for its accuracy.

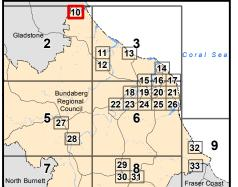
The Bundaberg Regional Council (and its officers, servants and agents), contract and agree to supply information only on that basis. While every care is taken to ensure the accuracy of this data, the Department of Natural Resources and Mines and the Bundaberg Regional Council makes no representation or warranties about its accuracy, reliability, completeness or stability for any particular purpose and disclaims all responsibility and all liability (including without limitation, liability in negligence) for all expenses, losses, damages (including indirect or consequential damage) and costs which you might incur as a result of



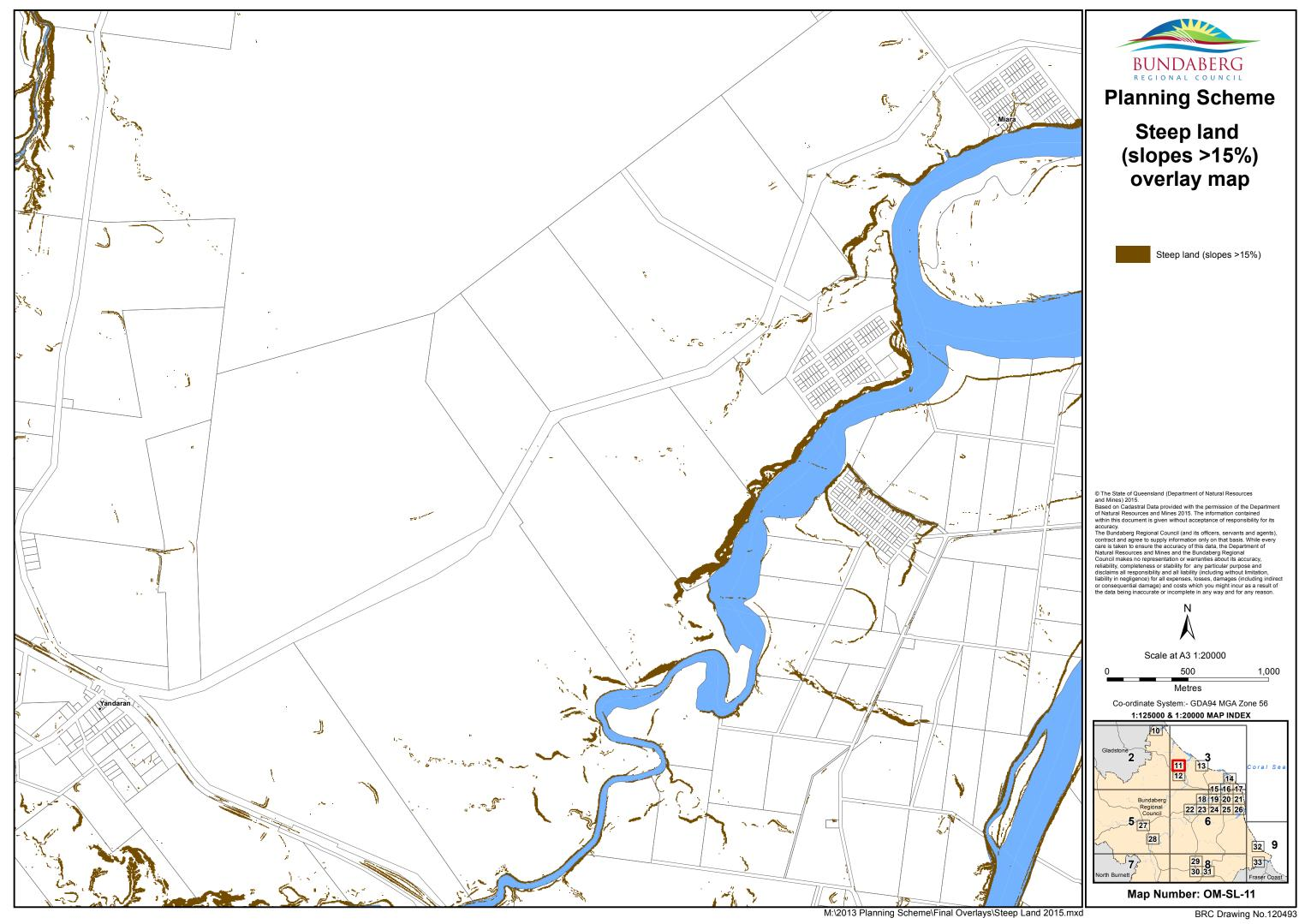
Scale at A3 1:20000

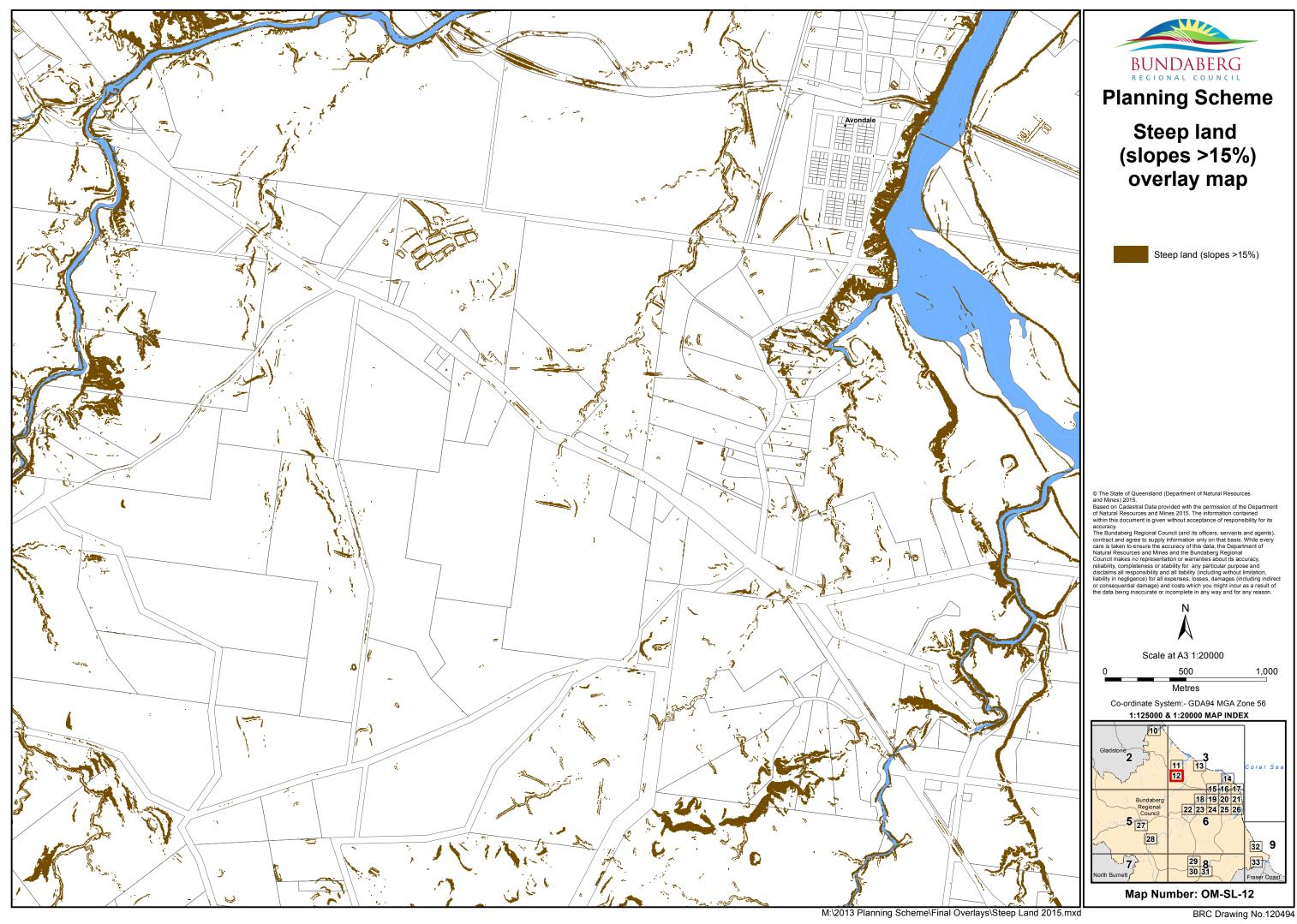


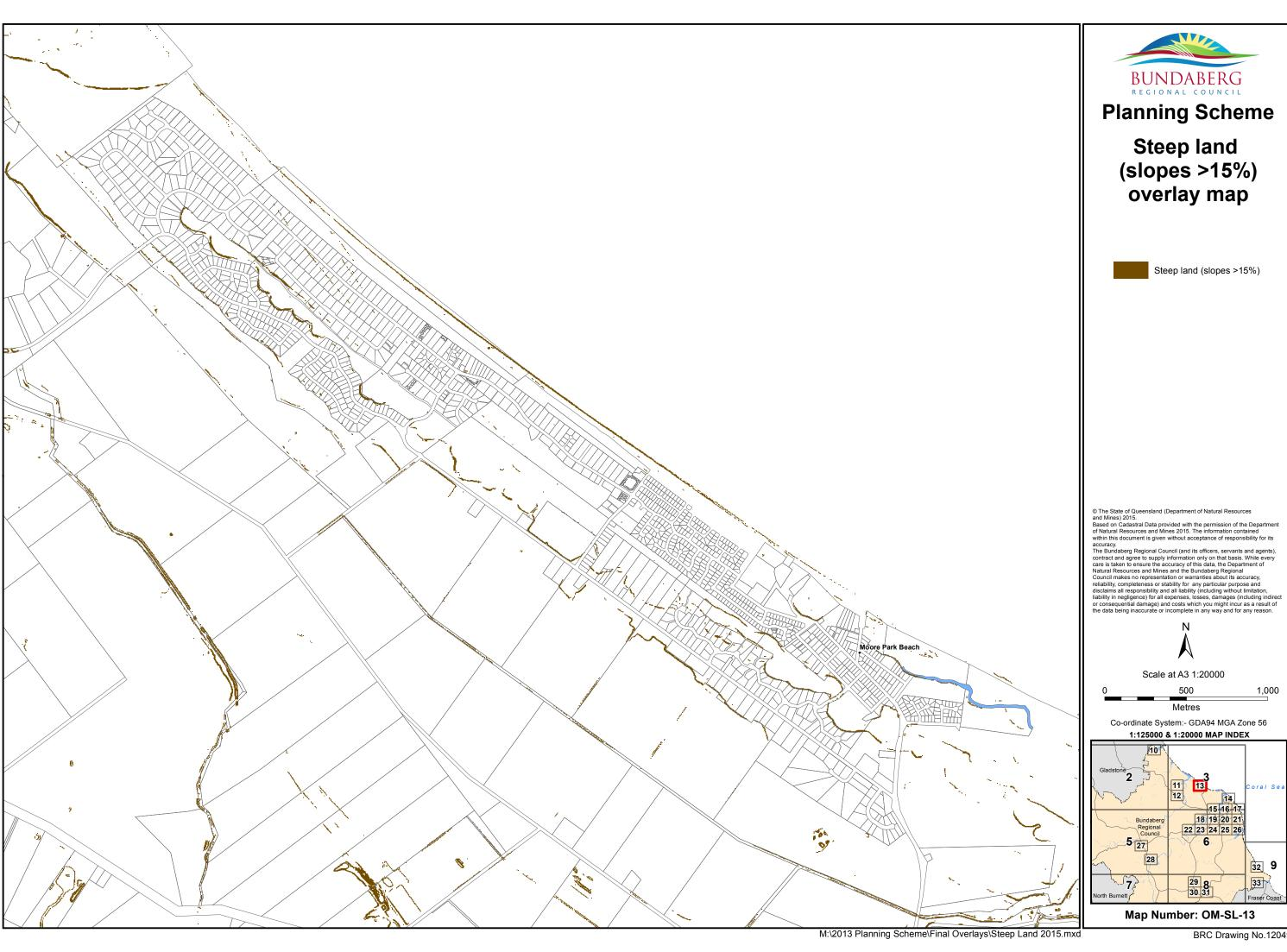
Co-ordinate System:- GDA94 MGA Zone 56 1:125000 & 1:20000 MAP INDEX



Map Number: OM-SL-10



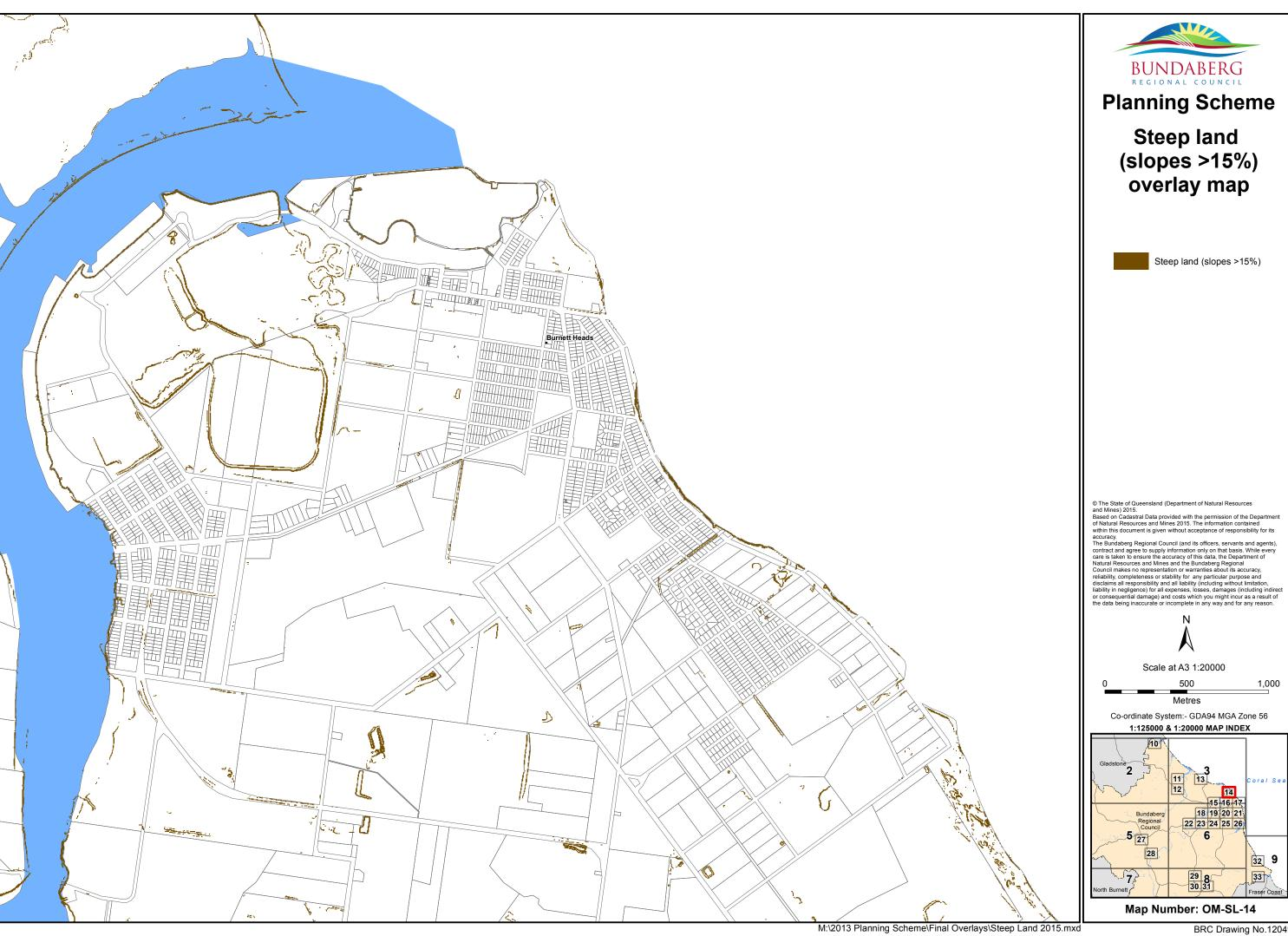




32 9


33

1,000

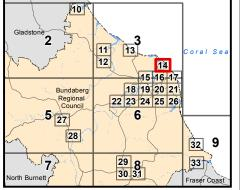


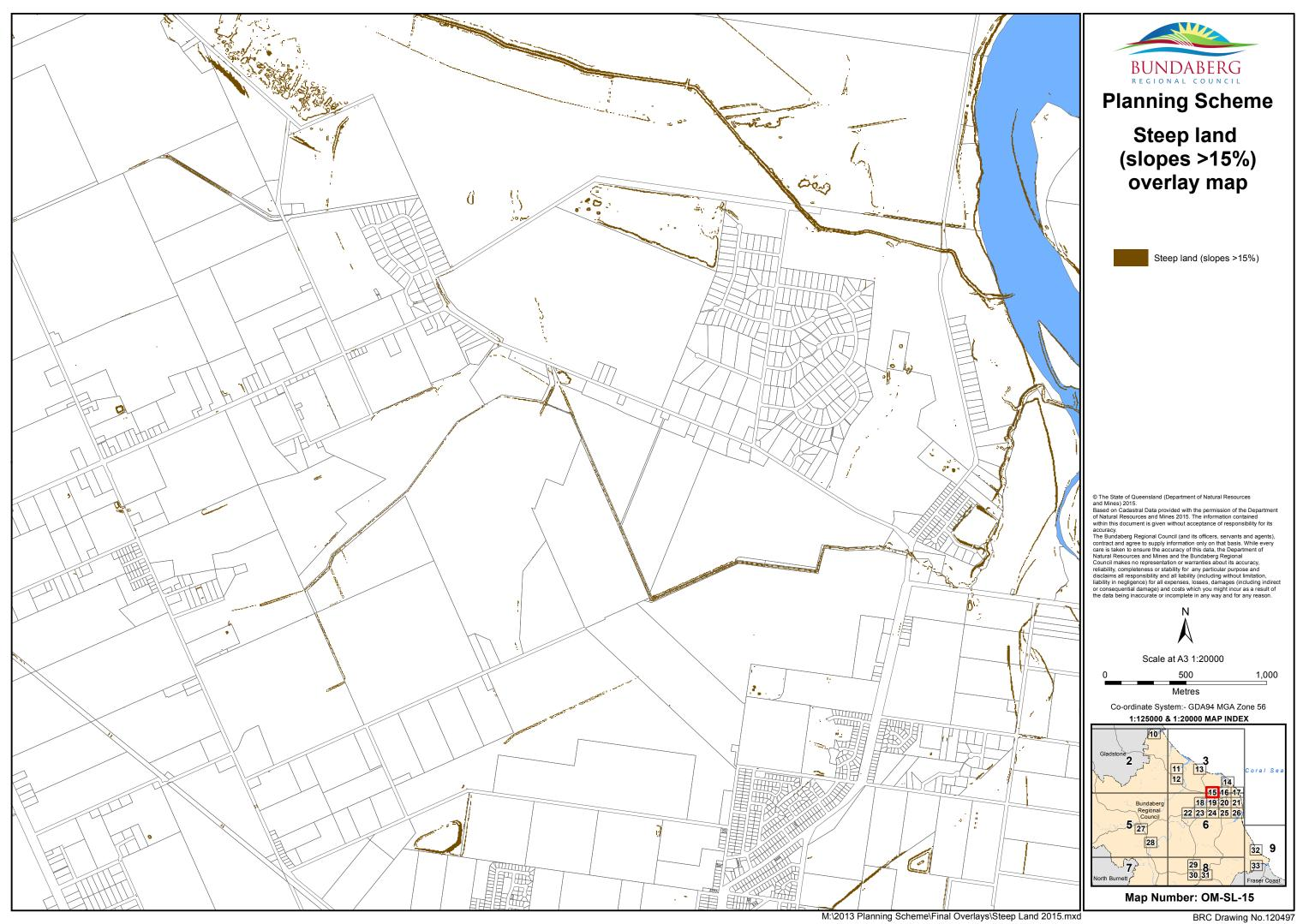


Steep land (slopes >15%) overlay map



Co-ordinate System:- GDA94 MGA Zone 56











Steep land (slopes >15%) overlay map


Steep land (slopes >15%)

within this document is given without acceptance of responsibility for its accuracy.

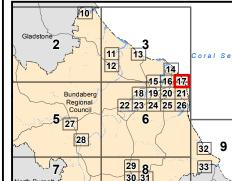
The Bundaberg Regional Council (and its officers, servants and agents), contract and agree to supply information only on that basis. While every care is taken to ensure the accuracy of this data, the Department of Natural Resources and Mines and the Bundaberg Regional Council makes no representation or warranties about its accuracy, reliability, completeness or stability for any particular purpose and disclaims all responsibility and all liability (including without limitation, liability in negligence) for all expenses, losses, damages (including indirect or consequential damage) and costs which you might incur as a result of the data being inaccurate or incomplete in any way and for any reason.

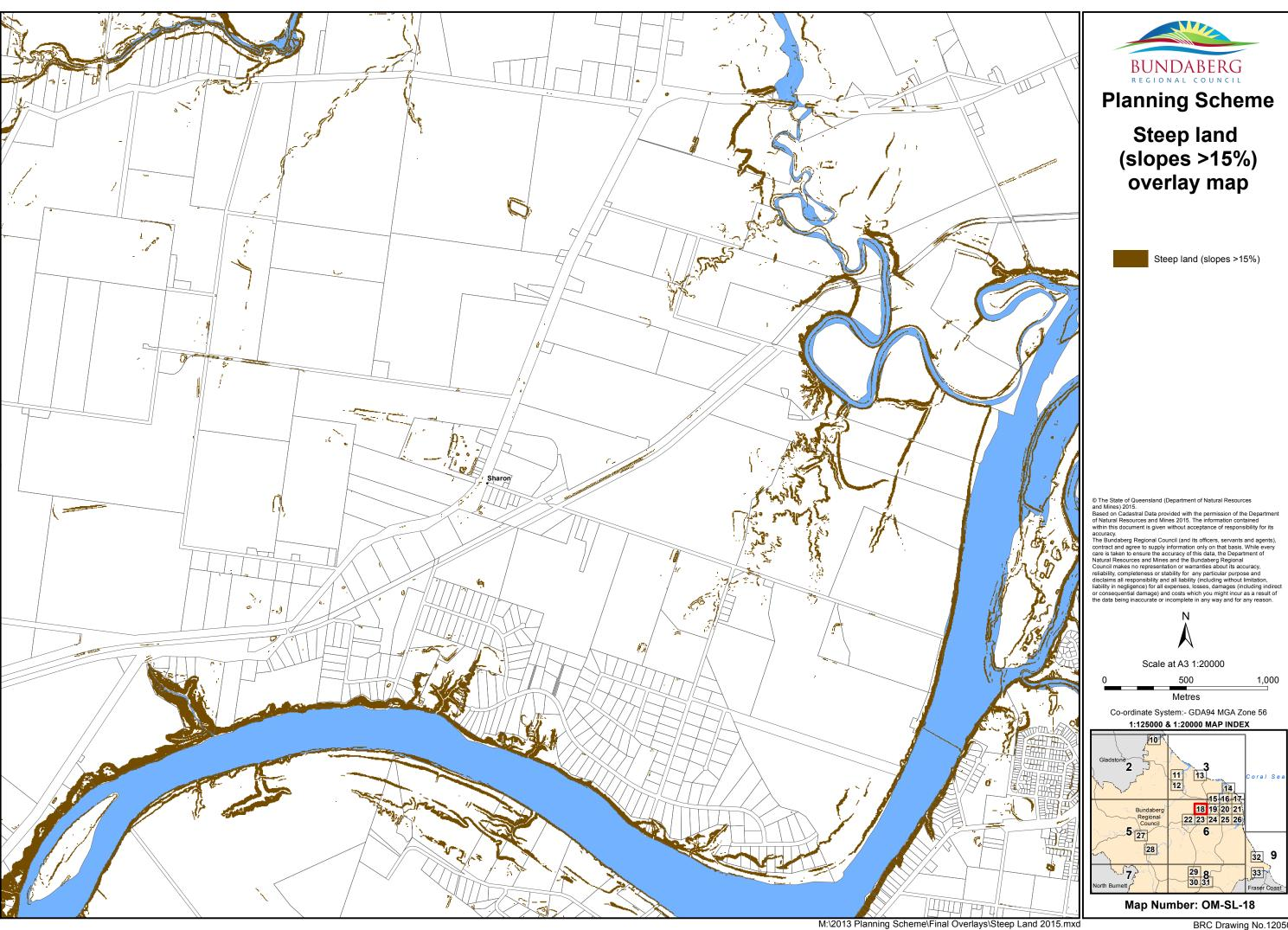


Scale at A3 1:20000



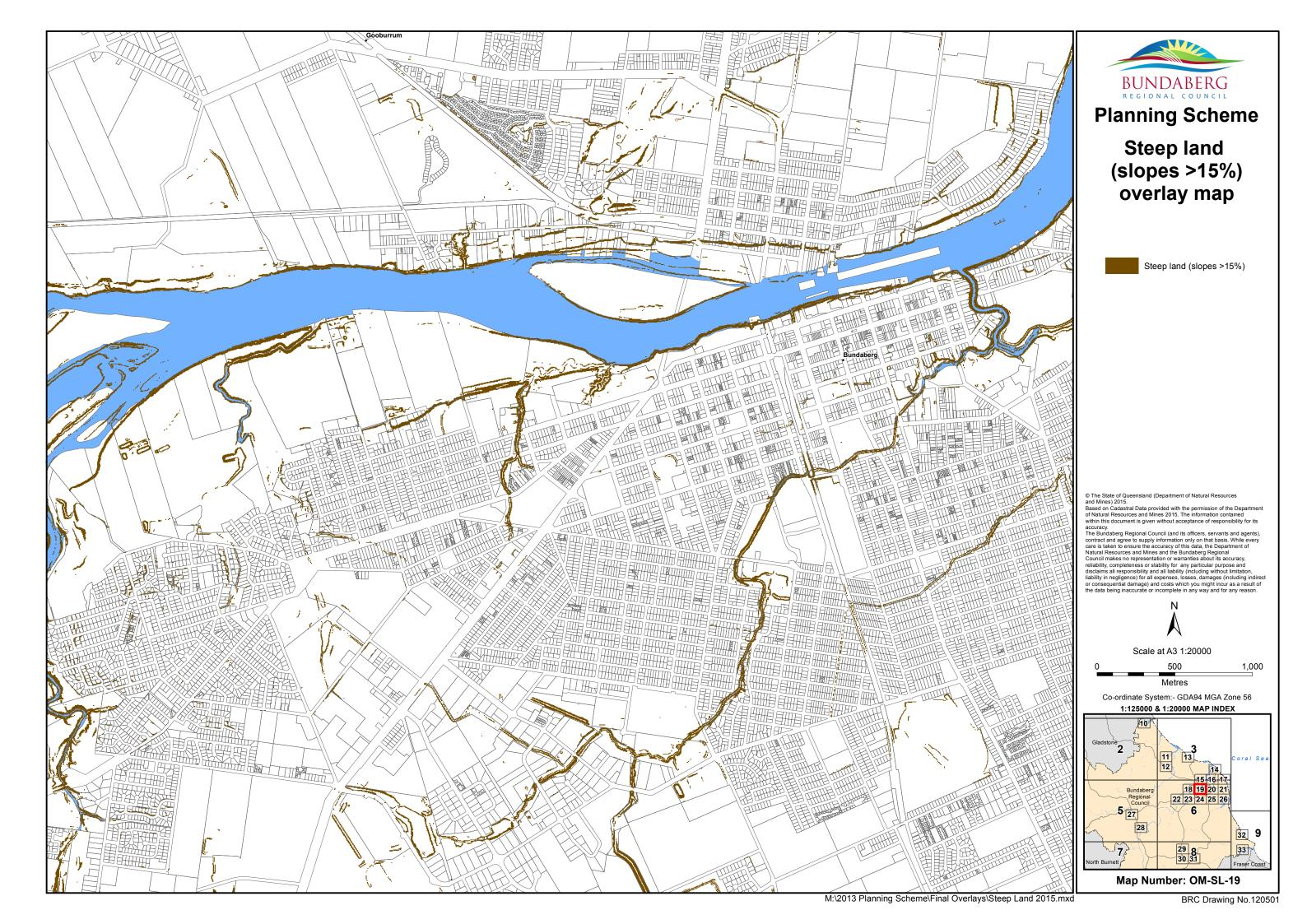
Co-ordinate System:- GDA94 MGA Zone 56 1:125000 & 1:20000 MAP INDEX

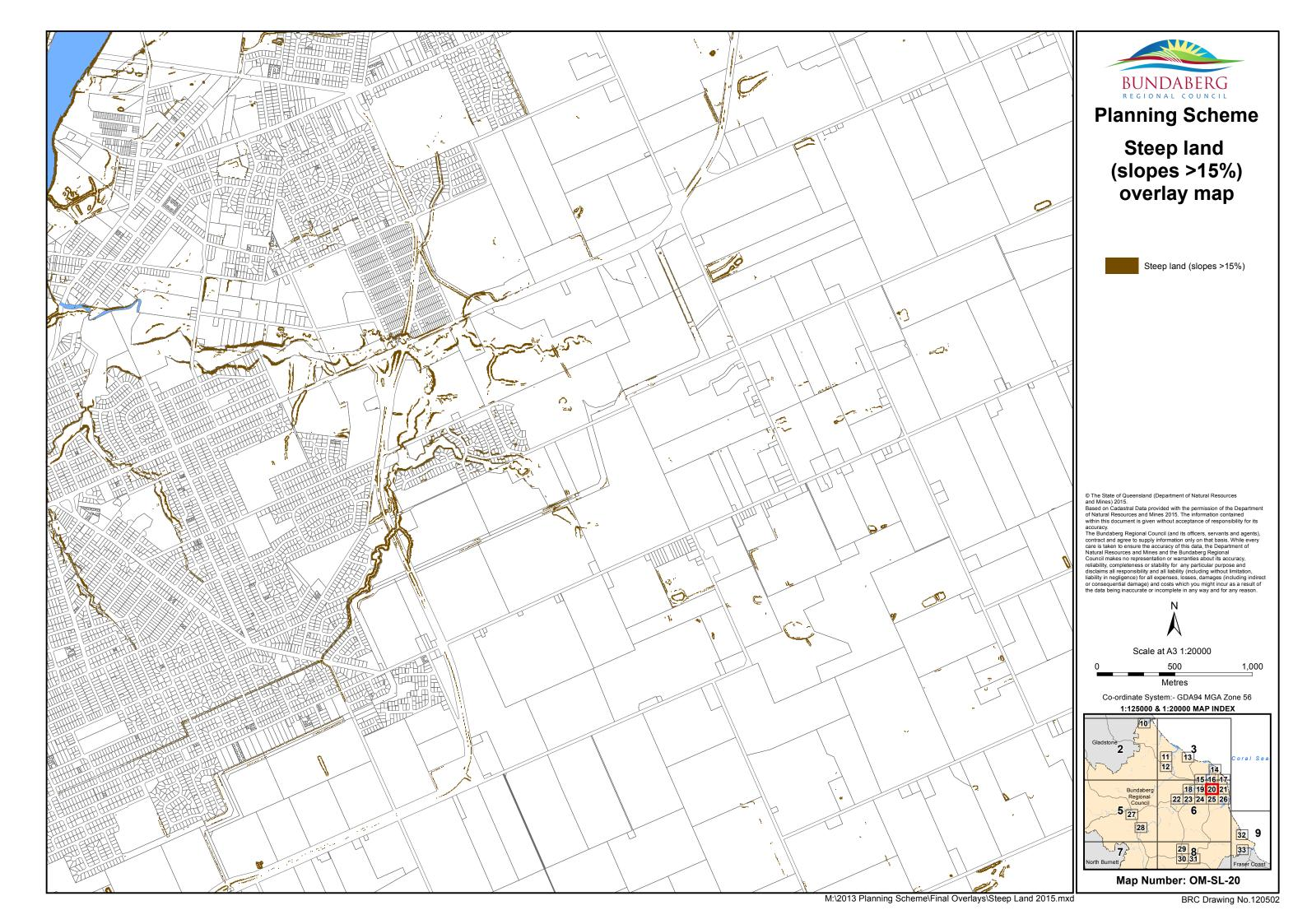




32 9

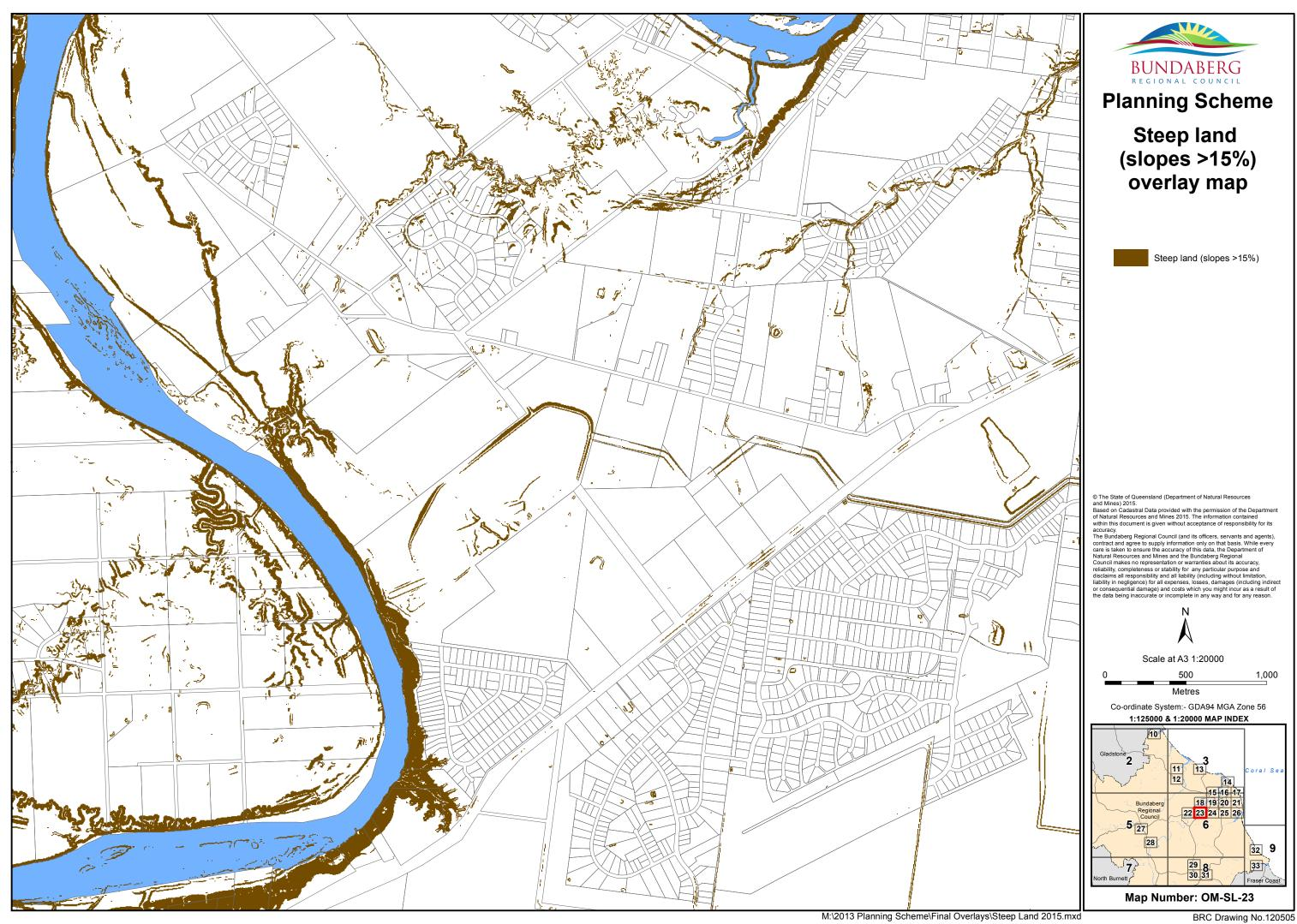
1,000





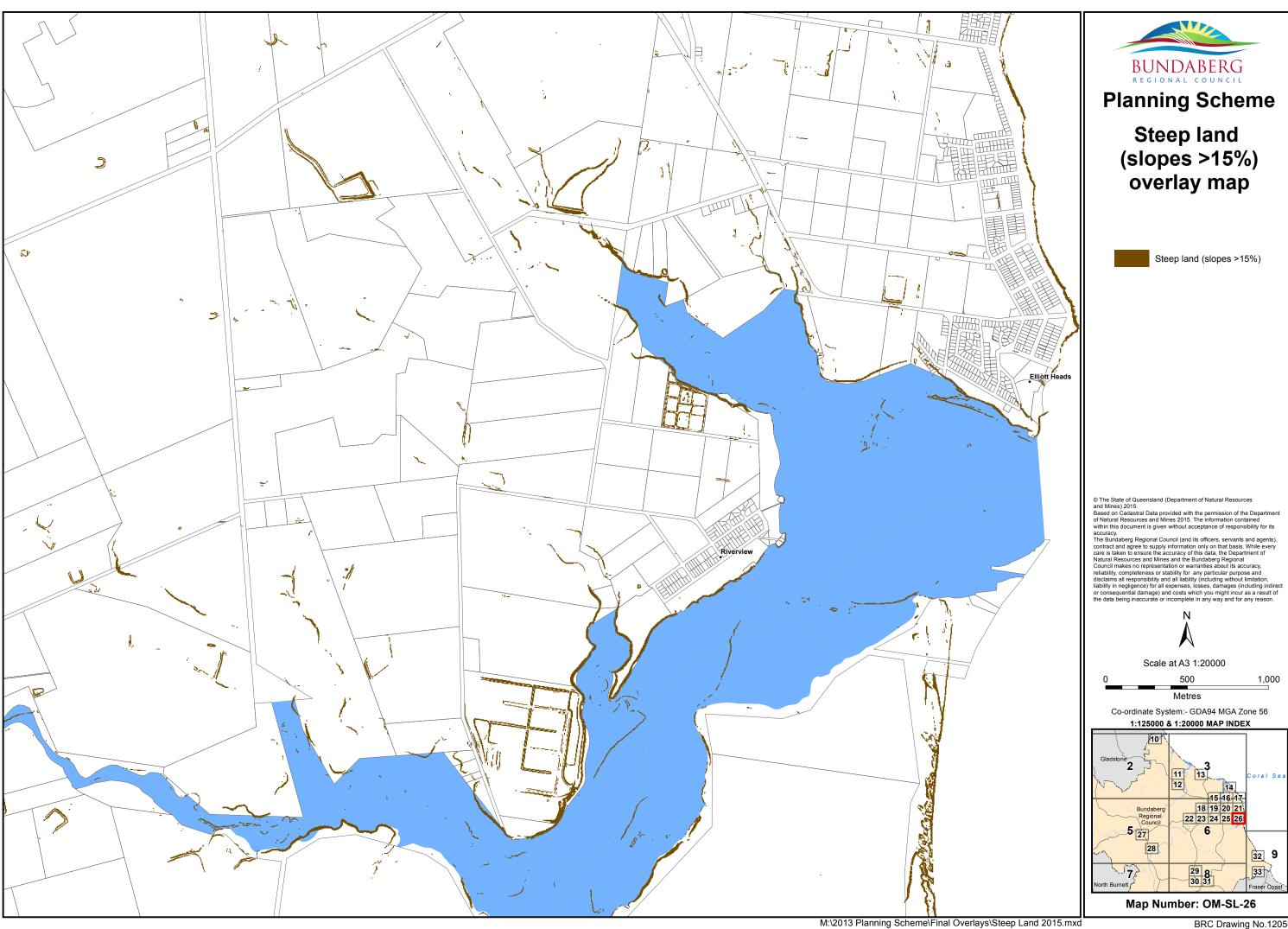










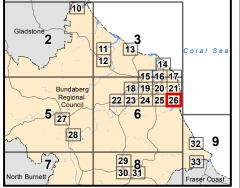


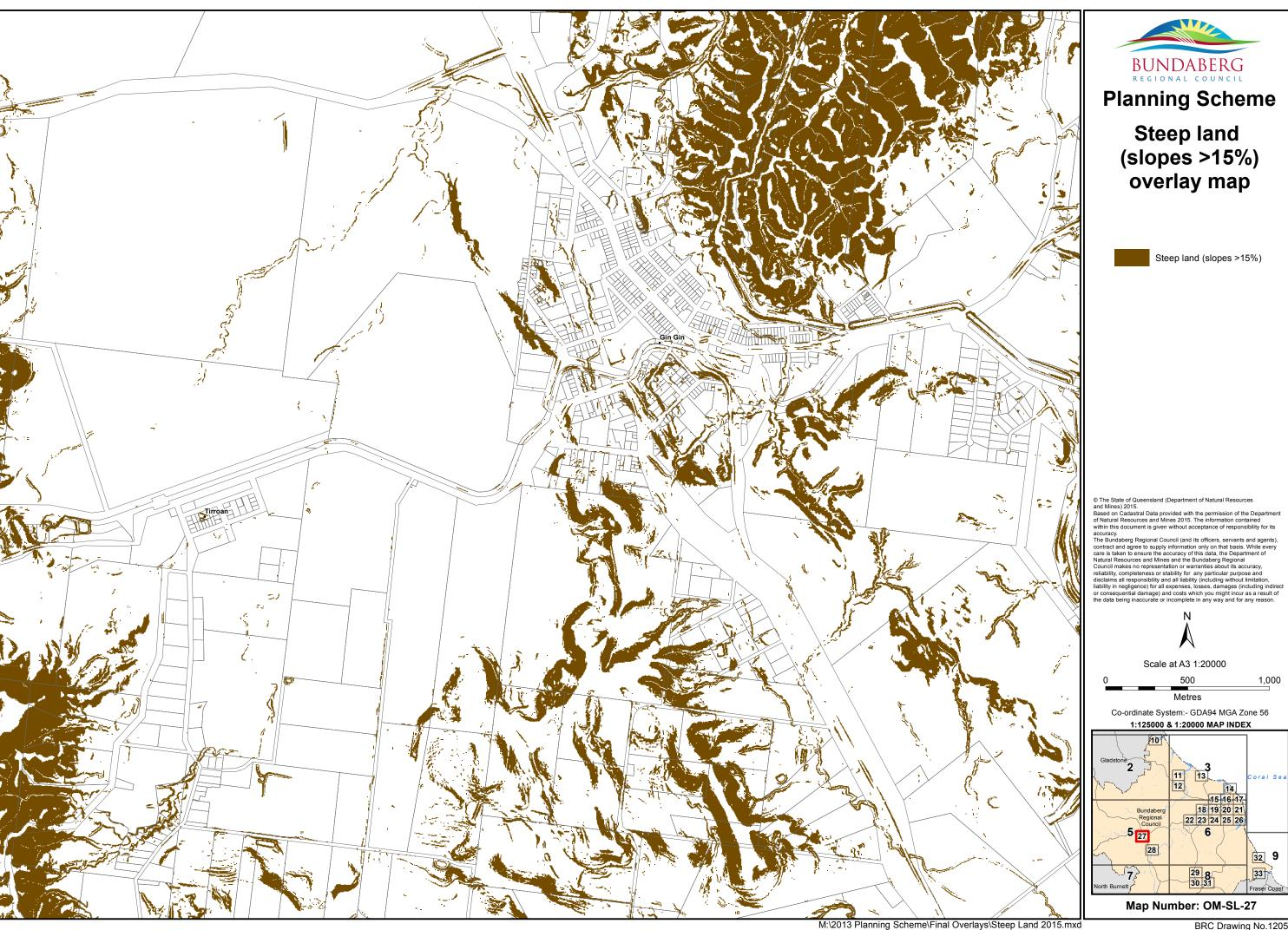


Steep land (slopes >15%) overlay map


1,000

Co-ordinate System:- GDA94 MGA Zone 56

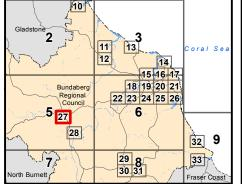


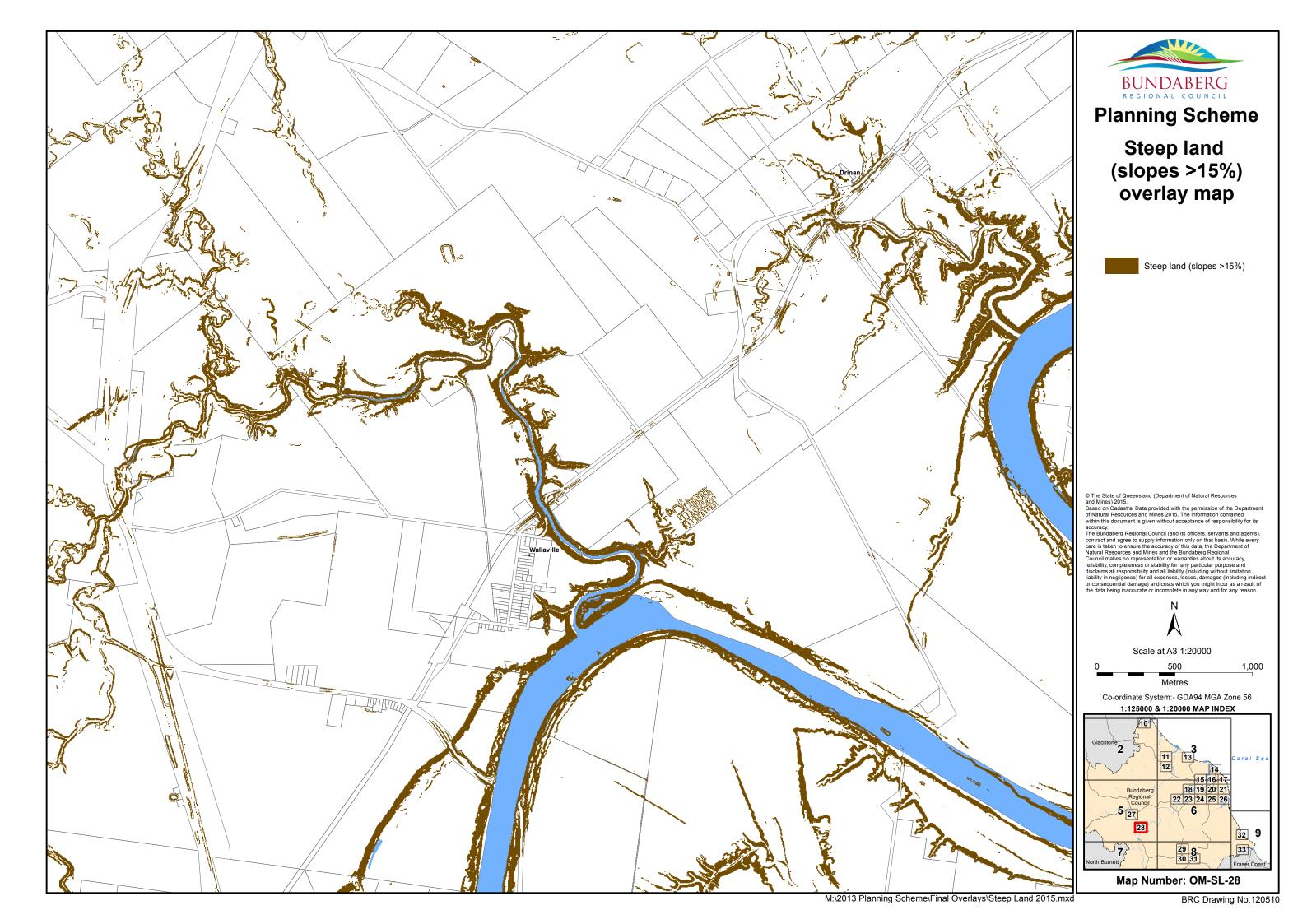


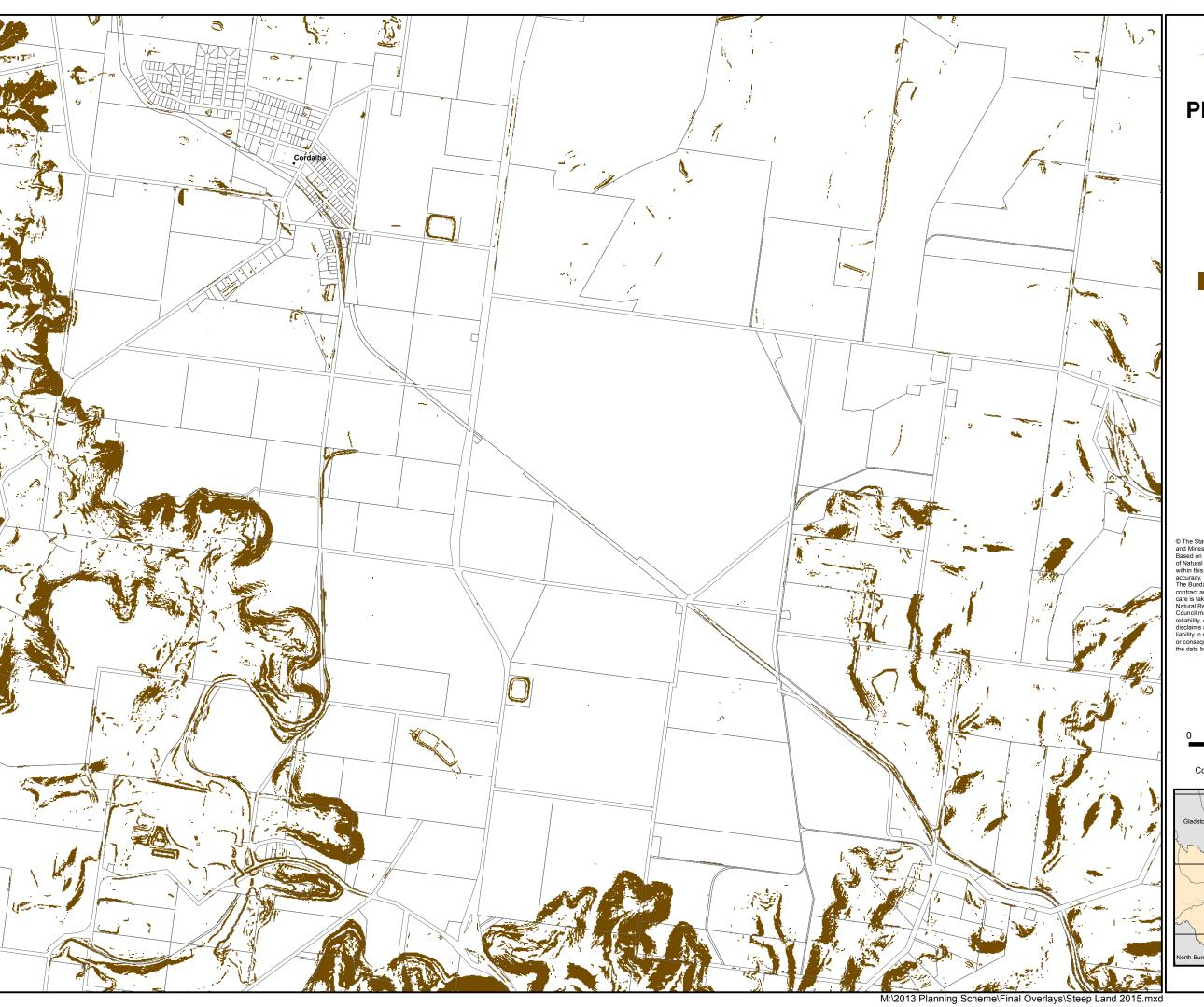




Co-ordinate System:- GDA94 MGA Zone 56









Steep land (slopes >15%) overlay map



Steep land (slopes >15%)

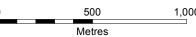
© The State of Queensland (Department of Natural Resources and Mines) 2015.

Based on Cadastral Data provided with the permission of the Department of Natural Resources and Mines 2015. The information contained within this document is given without acceptance of responsibility for its accuracy.

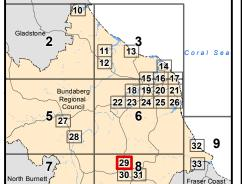
The Bundaberg Regional Council (and its officers, servants and agents), contract and agree to supply information only on that basis. While every care is taken to ensure the accuracy of this data, the Department of Natural Resources and Mines and the Bundaberg Regional Council makes no representation or warranties about its accuracy, reliability, completeness or stability for any particular purpose and disclaims all responsibility and all liability (including without limitation, liability in engligence) for all expenses, losses, damages (including indirect or consequential damage) and costs which you might incur as a result of the data being inaccurate or incomplete in any way and for any reason.

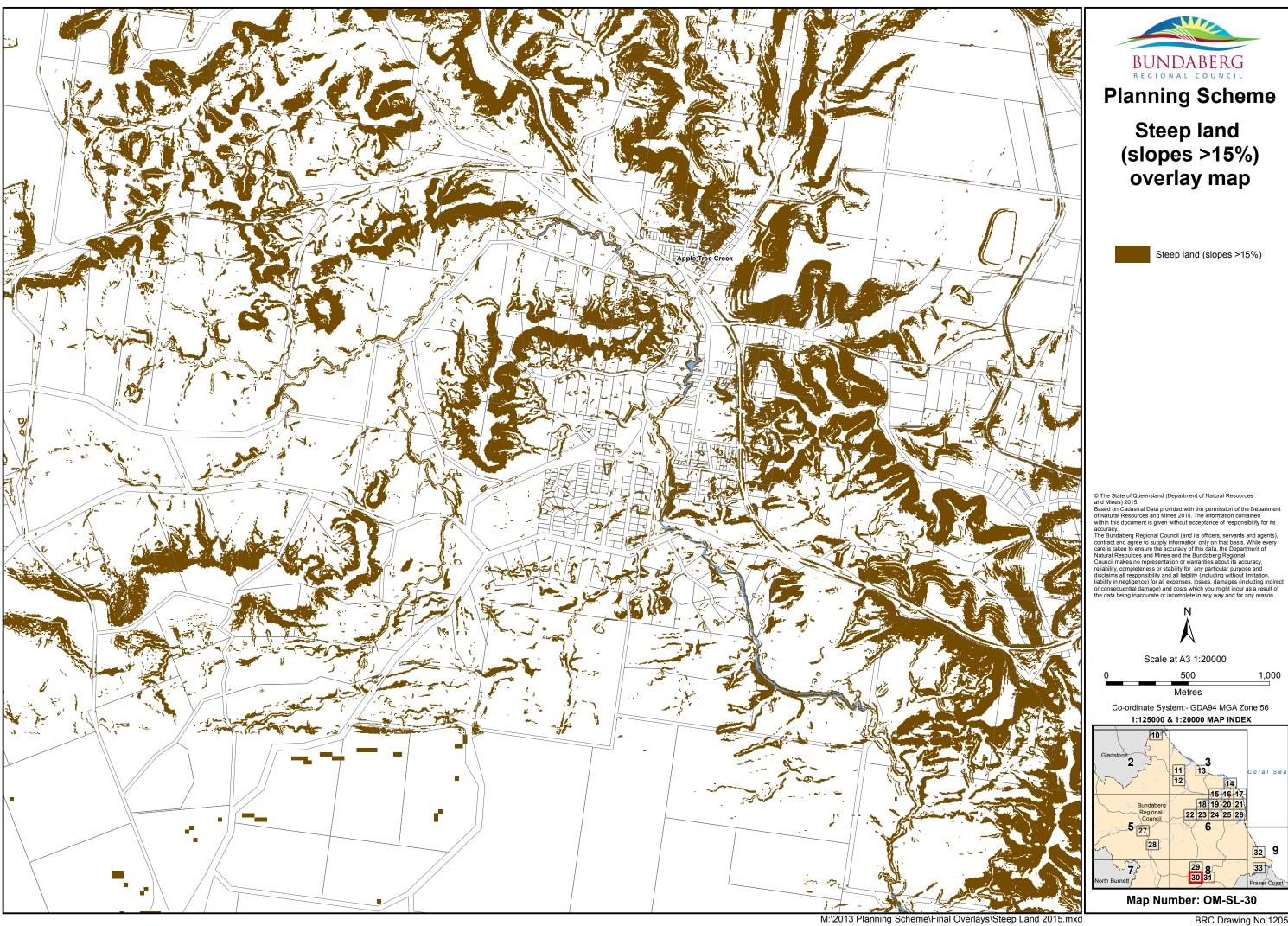


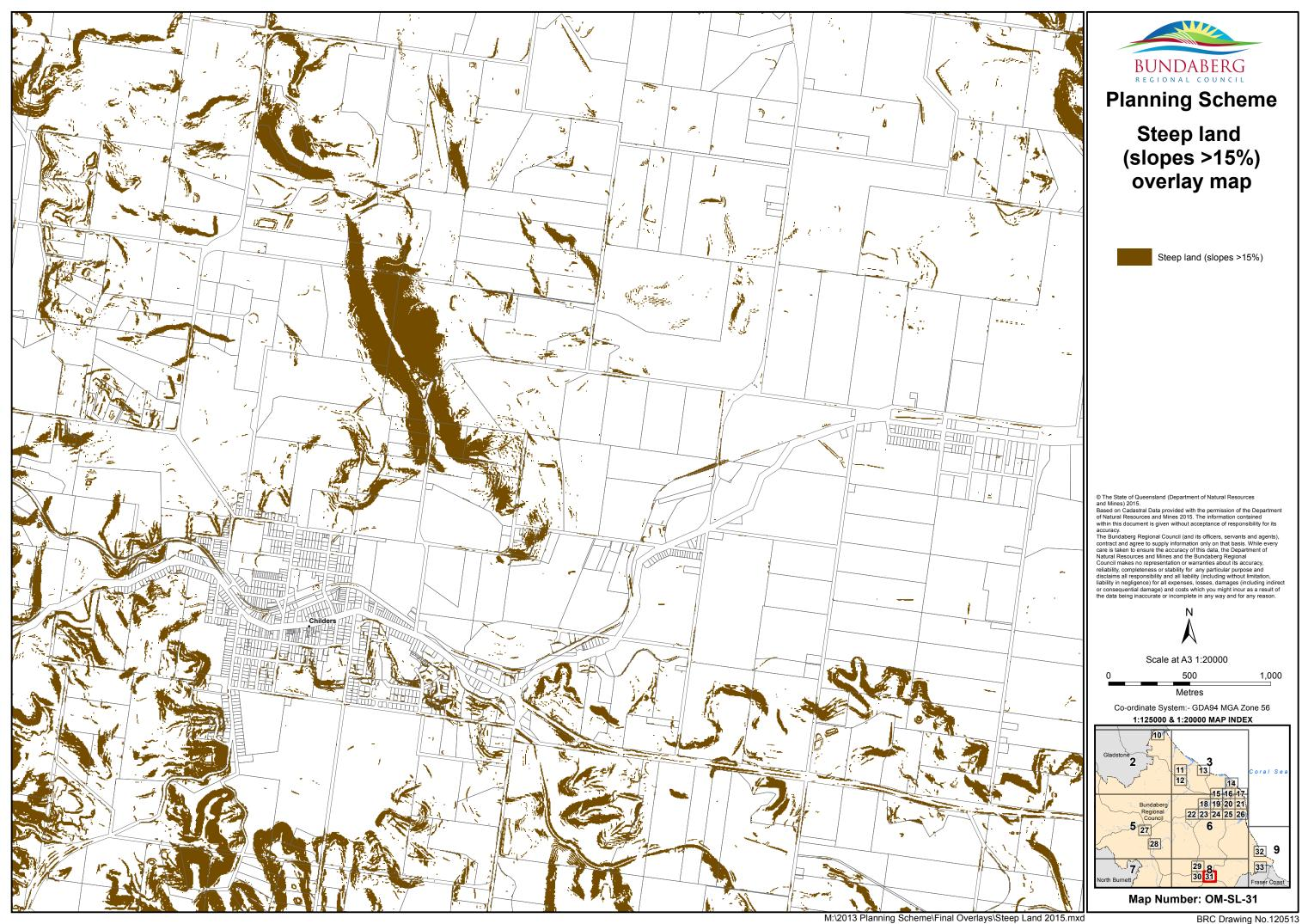
Scale at A3 1:20000

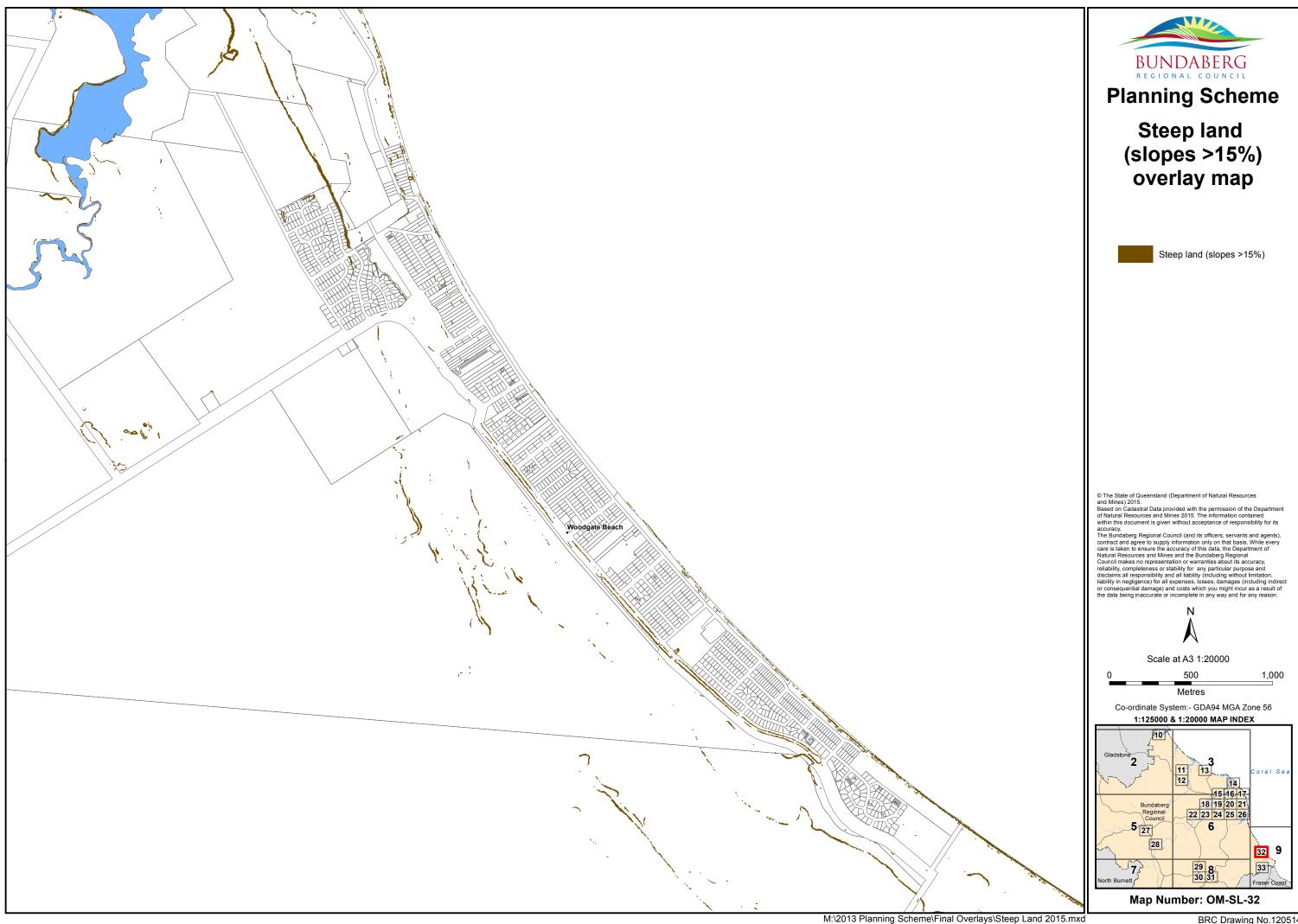


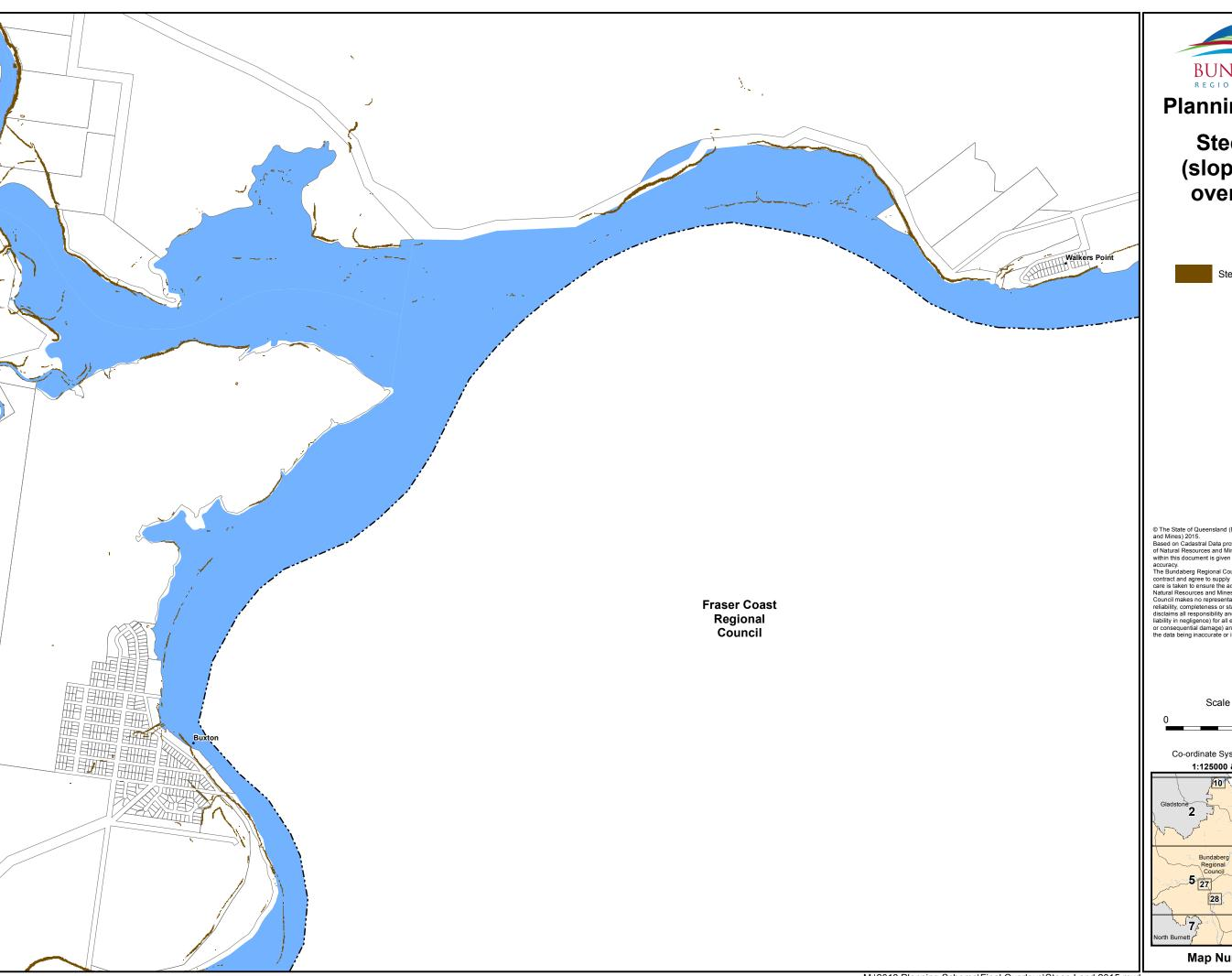
Co-ordinate System:- GDA94 MGA Zone 56 1:125000 & 1:20000 MAP INDEX











Steep land (slopes >15%) overlay map



Steep land (slopes >15%)

© The State of Queensland (Department of Natural Resources and Mines) 2015.

Based on Cadastral Data provided with the permission of the Department of Natural Resources and Mines 2015. The information contained within this document is given without acceptance of responsibility for its accuracy.

The Bundaberg Regional Council (and its officers, servants and agents), contract and agree to supply information only on that basis. While every care is taken to ensure the accuracy of this data, the Department of Natural Resources and Mines and the Bundaberg Regional Council makes no representation or warranties about its accuracy, reliability, completeness or stability for any particular purpose and disclaims all responsibility and all liability (including without limitation, liability in negligence) for all expenses, losses, damages (including indirect or consequential damage) and costs which you might incur as a result of the data being inaccurate or incomplete in any way and for any reason.



Scale at A3 1:20000

500 1,000 Metres

Co-ordinate System:- GDA94 MGA Zone 56 1:125000 & 1:20000 MAP INDEX

