Schedule 2 Mapping

SC2.1 Map index

Table SC2.1.1 (Map index) lists any zoning and overlay maps applicable to the planning scheme area.

Editor's note—mapping for the Strategic Framework is contained in Part 3 (Strategic framework).

Editor's note—mapping for the Priority Infrastructure Plan is contained in **Schedule 3 (Priority infrastructure plan mapping and supporting material)**.

Table SC2.1.1 Map index

Map number	Map title	Gazettal date
Zone maps		
ZM-01	Zone Map	16 October 2015
ZM-02	Zone Map	16 October 2015
ZM-03	Zone Map	10 June 2016
ZM-04	Zone Map	16 October 2015
ZM-05	Zone Map	10 June 2016
ZM-06	Zone Map	10 June 2016
ZM-07	Zone Map	16 October 2015
ZM-08	Zone Map	10 June 2016
ZM-09	Zone Map	16 October 2015
ZM-10	Zone Map	16 October 2015
ZM-11	Zone Map	16 October 2015
ZM-12	Zone Map	16 October 2015
ZM-13	Zone Map	10 June 2016
ZM-14	Zone Map	16 October 2015
ZM-15	Zone Map	10 June 2016
ZM-16	Zone Map	16 October 2015
ZM-17	Zone Map	10 June 2016
ZM-18	Zone Map	10 June 2016
ZM-19	Zone Map	10 June 2016
ZM-20	Zone Map	10 June 2016
ZM-21	Zone Map	10 June 2016
ZM-22	Zone Map	10 June 2016
ZM-23	Zone Map	10 June 2016
ZM-24	Zone Map	16 October 2015
ZM-25	Zone Map	10 June 2016
ZM-26	Zone Map	10 June 2016
ZM-27	Zone Map	10 June 2016
ZM-28	Zone Map	16 October 2015
ZM-29	Zone Map	16 October 2015
ZM-30	Zone Map	16 October 2015
ZM-31	Zone Map	16 October 2015
ZM-32	Zone Map	16 October 2015
ZM-33	Zone Map	16 October 2015
Overlay maps		
OM-ASS-02	Acid Sulfate Soils Overlay Map	16 October 2015
OM-ASS-03	Acid Sulfate Soils Overlay Map	16 October 2015
OM-ASS-05	Acid Sulfate Soils Overlay Map	16 October 2015
OM-ASS-06	Acid Sulfate Soils Overlay Map	16 October 2015
OM-ASS-08	Acid Sulfate Soils Overlay Map	16 October 2015
OM-ASS-09	Acid Sulfate Soils Overlay Map	16 October 2015
OM-ASS-10	Acid Sulfate Soils Overlay Map	16 October 2015
OM-ASS-11	Acid Sulfate Soils Overlay Map	16 October 2015
OM-ASS-12	Acid Sulfate Soils Overlay Map	16 October 2015
OM-ASS-13	Acid Sulfate Soils Overlay Map	16 October 2015
OM-ASS-14	Acid Sulfate Soils Overlay Map	16 October 2015
OM-ASS-15	Acid Sulfate Soils Overlay Map	16 October 2015
OM-ASS-16	Acid Sulfate Soils Overlay Map	16 October 2015

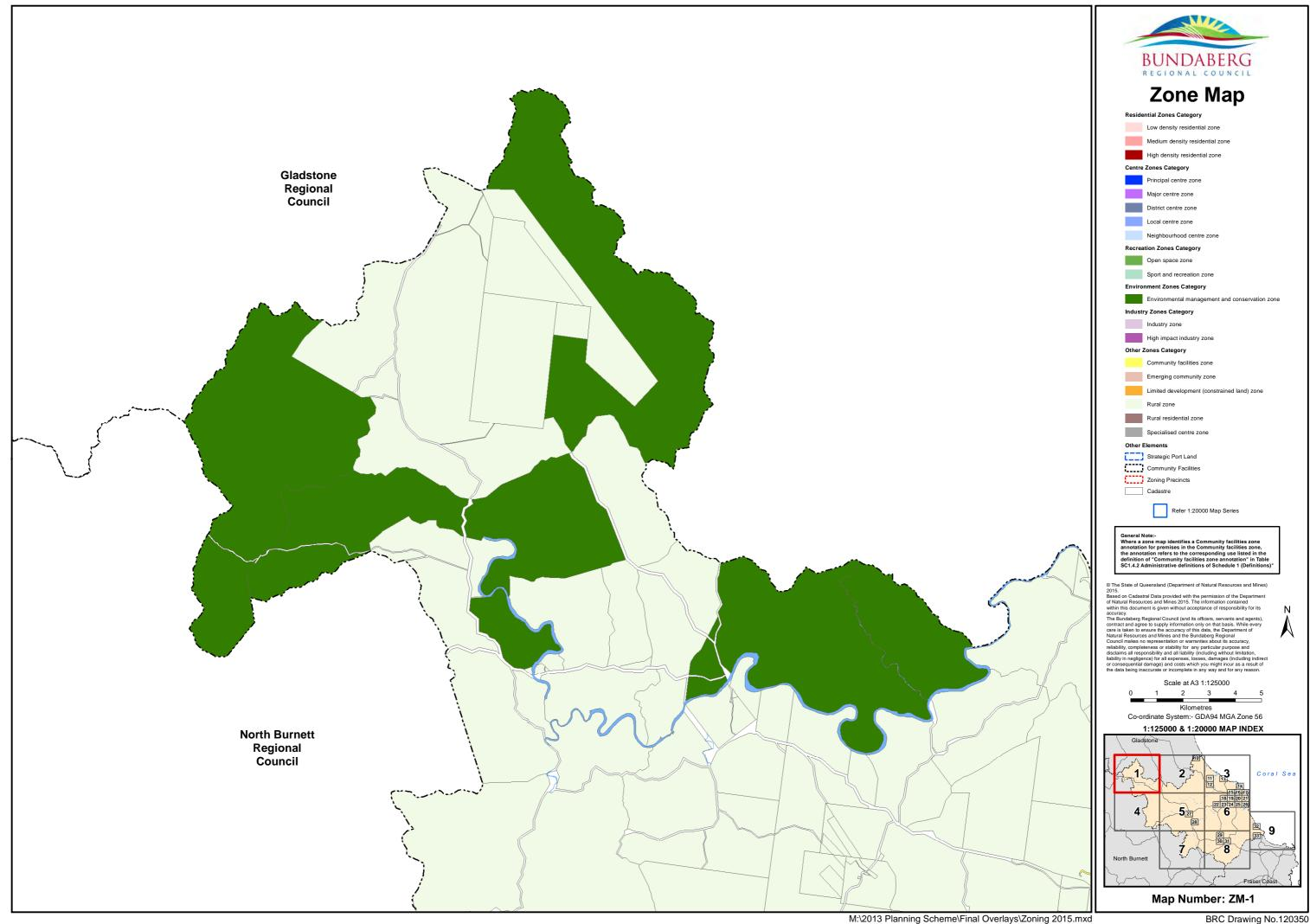
Map number	Map title	Gazettal date
OM-ASS-18	Acid Sulfate Soils Overlay Map	16 October 2015
OM-ASS-19	Acid Sulfate Soils Overlay Map	16 October 2015
OM-ASS-20	Acid Sulfate Soils Overlay Map	16 October 2015
OM-ASS-21	Acid Sulfate Soils Overlay Map	16 October 2015
OM-ASS-22	Acid Sulfate Soils Overlay Map	16 October 2015
OM-ASS-23	Acid Sulfate Soils Overlay Map	16 October 2015
OM-ASS-24	Acid Sulfate Soils Overlay Map	16 October 2015
OM-ASS-25	Acid Sulfate Soils Overlay Map	16 October 2015
OM-ASS-26	Acid Sulfate Soils Overlay Map	16 October 2015
OM-ASS-28	Acid Sulfate Soils Overlay Map	16 October 2015
OM-ASS-32	Acid Sulfate Soils Overlay Map	16 October 2015
OM-ASS-33	Acid Sulfate Soils Overlay Map	16 October 2015
OM-CP-02	Coastal Protection Overlay Map	16 October 2015
OM-CP-03	Coastal Protection Overlay Map	16 October 2015
OM-CP-06	Coastal Protection Overlay Map	16 October 2015
OM-CP-09	Coastal Protection Overlay Map	16 October 2015
OM-CP-10	Coastal Protection Overlay Map	16 October 2015
OM-CP-13	Coastal Protection Overlay Map	16 October 2015
OM-CP-14	Coastal Protection Overlay Map	16 October 2015
OM-CP-16	Coastal Protection Overlay Map	16 October 2015
OM-CP-17	Coastal Protection Overlay Map	16 October 2015
OM-CP-21	Coastal Protection Overlay Map	16 October 2015
OM-CP-26	Coastal Protection Overlay Map	16 October 2015
OM-CP-32	Coastal Protection Overlay Map	16 October 2015
OM-HNC-02	Heritage and Neighbourhood Character Overlay Map	16 October 2015
OM-HNC-03	Heritage and Neighbourhood Character Overlay Map	16 October 2015
OM-HNC-05	Heritage and Neighbourhood Character Overlay Map	16 October 2015
OM-HNC-06	Heritage and Neighbourhood Character Overlay Map	16 October 2015
OM-HNC-07	Heritage and Neighbourhood Character Overlay Map	16 October 2015
OM-HNC-08	Heritage and Neighbourhood Character Overlay Map	16 October 2015
OM-HNC-10	Heritage and Neighbourhood Character Overlay Map	16 October 2015
OM-HNC-12	Heritage and Neighbourhood Character Overlay Map	16 October 2015
OM-HNC-14	Heritage and Neighbourhood Character Overlay Map	16 October 2015
OM-HNC-16	Heritage and Neighbourhood Character Overlay Map	16 October 2015
OM-HNC-17	Heritage and Neighbourhood Character Overlay Map	16 October 2015
OM-HNC-19	Heritage and Neighbourhood Character Overlay Map	16 October 2015
OM-HNC-20	Heritage and Neighbourhood Character Overlay Map	16 October 2015
OM-HNC-21	Heritage and Neighbourhood Character Overlay Map	16 October 2015
OM-HNC-23	Heritage and Neighbourhood Character Overlay Map	16 October 2015
OM-HNC-24	Heritage and Neighbourhood Character Overlay Map	16 October 2015
OM-HNC-26	Heritage and Neighbourhood Character Overlay Map	16 October 2015
OM-HNC-27	Heritage and Neighbourhood Character Overlay Map	16 October 2015
OM-HNC-29	Heritage and Neighbourhood Character Overlay Map	16 October 2015
OM-HNC-30	Heritage and Neighbourhood Character Overlay Map	16 October 2015
OM-HNC-31	Heritage and Neighbourhood Character Overlay Map	16 October 2015
OM-I-02	Infrastructure Overlay Map	16 October 2015
OM-I-03	Infrastructure Overlay Map	16 October 2015
OM-I-04	Infrastructure Overlay Map	16 October 2015
OM-I-05	Infrastructure Overlay Map	16 October 2015
OM-I-06	Infrastructure Overlay Map	16 October 2015
OM-I-07	Infrastructure Overlay Map	16 October 2015
OM-I-08	Infrastructure Overlay Map	16 October 2015
OM-I-09	Infrastructure Overlay Map	16 October 2015
OM-I-11	Infrastructure Overlay Map	16 October 2015
OM-I-12	Infrastructure Overlay Map	16 October 2015
OM-I-13	Infrastructure Overlay Map	16 October 2015
OM-I-14	Infrastructure Overlay Map	16 October 2015
OM-I-15	Infrastructure Overlay Map	16 October 2015
OM-I-16	Infrastructure Overlay Map	16 October 2015
OM-I-17	Infrastructure Overlay Map	16 October 2015
OM-I-18	Infrastructure Overlay Map	16 October 2015
OM-I-19	Infrastructure Overlay Map	16 October 2015
-		*

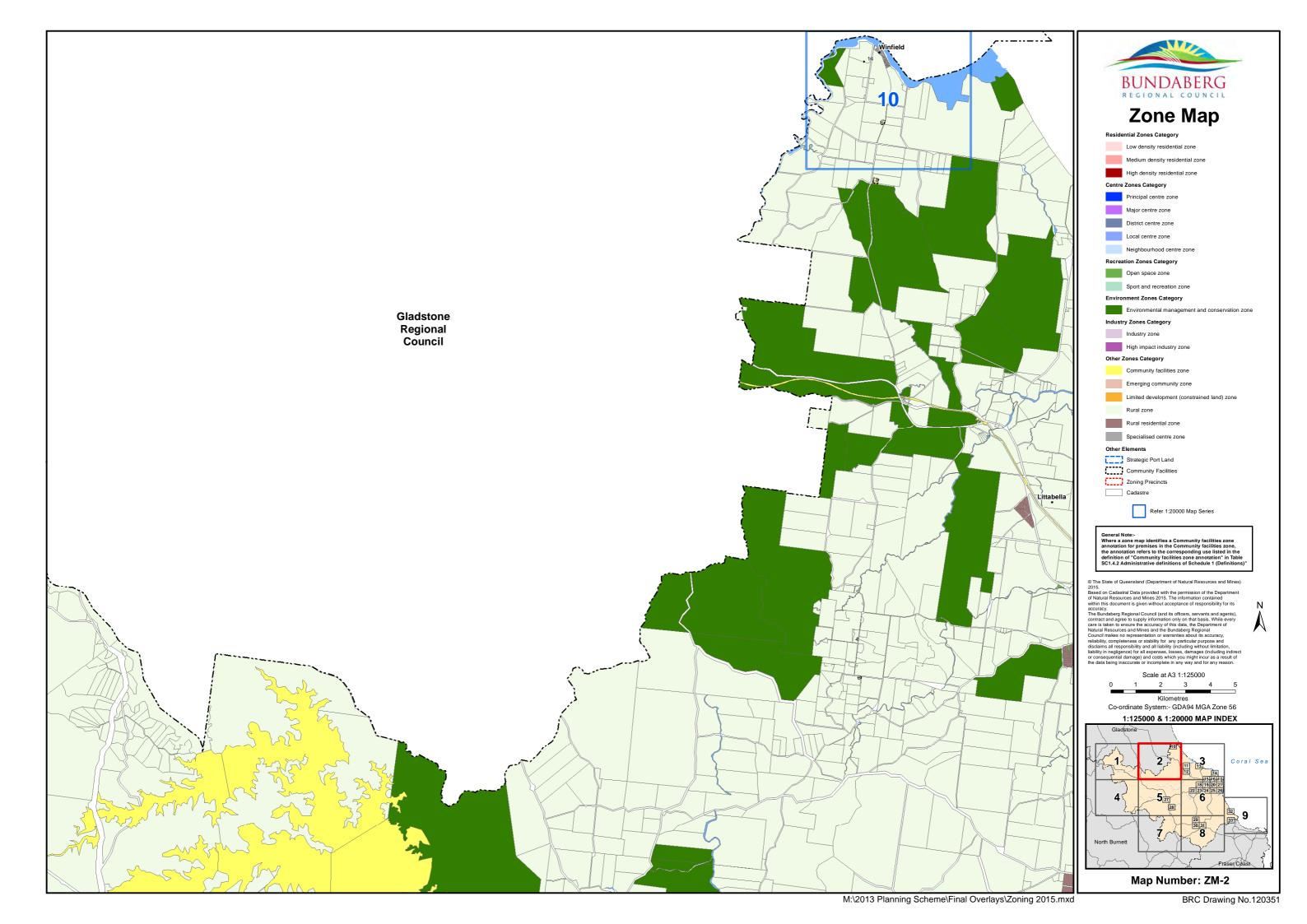
Map number	Map title	Gazettal date
OM-I-20	Infrastructure Overlay Map	16 October 2015
OM-I-21	Infrastructure Overlay Map	16 October 2015
OM-I-22	Infrastructure Overlay Map	16 October 2015
OM-I-23	Infrastructure Overlay Map	16 October 2015
OM-I-24	Infrastructure Overlay Map	16 October 2015
OM-I-25	Infrastructure Overlay Map	16 October 2015
OM-I-26	Infrastructure Overlay Map	16 October 2015
OM-I-27	Infrastructure Overlay Map	16 October 2015
OM-I-28	Infrastructure Overlay Map	16 October 2015
OM-I-29	Infrastructure Overlay Map	16 October 2015
OM-I-30	Infrastructure Overlay Map	16 October 2015
OM-I-31	Infrastructure Overlay Map	16 October 2015
OM-I-33	Infrastructure Overlay Map	16 October 2015
OM-SL-01	Steep Land (Slopes >15%) Overlay map	16 October 2015
OM-SL-02	Steep Land (Slopes >15%) Overlay map	16 October 2015
OM-SL-03	Steep Land (Slopes >15%) Overlay map	16 October 2015
OM-SL-04	Steep Land (Slopes >15%) Overlay map	16 October 2015
OM-SL-05	Steep Land (Slopes >15%) Overlay map	16 October 2015
OM-SL-06	Steep Land (Slopes >15%) Overlay map	16 October 2015
OM-SL-07	Steep Land (Slopes >15%) Overlay map	16 October 2015
OM-SL-08	Steep Land (Slopes >15%) Overlay map	16 October 2015
OM-SL-09	Steep Land (Slopes >15%) Overlay map	16 October 2015
OM-SL-10	Steep Land (Slopes >15%) Overlay map	16 October 2015
OM-SL-11	Steep Land (Slopes >15%) Overlay map	16 October 2015
OM-SL-12	Steep Land (Slopes >15%) Overlay map	16 October 2015
OM-SL-13	Steep Land (Slopes >15%) Overlay map	16 October 2015
OM-SL-14	Steep Land (Slopes >15%) Overlay map	16 October 2015
OM-SL-15	Steep Land (Slopes >15%) Overlay map	16 October 2015
OM-SL-16	Steep Land (Slopes >15%) Overlay map	16 October 2015
OM-SL-17	Steep Land (Slopes >15%) Overlay map	16 October 2015
OM-SL-18	Steep Land (Slopes >15%) Overlay map	16 October 2015
OM-SL-19	Steep Land (Slopes >15%) Overlay map	16 October 2015
OM-SL-20	Steep Land (Slopes >15%) Overlay map	16 October 2015
OM-SL-21	Steep Land (Slopes >15%) Overlay map	16 October 2015
OM-SL-22	Steep Land (Slopes >15%) Overlay map	16 October 2015
OM-SL-23	Steep Land (Slopes >15%) Overlay map	16 October 2015
OM-SL-24	Steep Land (Slopes >15%) Overlay map	16 October 2015
OM-SL-25	Steep Land (Slopes >15%) Overlay map	16 October 2015
OM-SL-26	Steep Land (Slopes >15%) Overlay map	16 October 2015
OM-SL-27	Steep Land (Slopes >15%) Overlay map	16 October 2015
OM-SL-28	Steep Land (Slopes >15%) Overlay map	16 October 2015
OM-SL-29	Steep Land (Slopes >15%) Overlay map	16 October 2015
OM-SL-30	Steep Land (Slopes >15%) Overlay map	16 October 2015
OM-SL-31	Steep Land (Slopes >15%) Overlay map	16 October 2015
OM-SL-32	Steep Land (Slopes >15%) Overlay map	16 October 2015
OM-SL-33	Steep Land (Slopes >15%) Overlay map	16 October 2015
OM-WRC-01	Water Resource Catchments Overlay Map	16 October 2015
OM-WRC-02	Water Resource Catchments Overlay Map	16 October 2015
OM-WRC-03	Water Resource Catchments Overlay Map	16 October 2015
OM-WRC-04	Water Resource Catchments Overlay Map	16 October 2015
OM-WRC-05	Water Resource Catchments Overlay Map	16 October 2015
OM-WRC-06	Water Resource Catchments Overlay Map	16 October 2015
OM-WRC-12	Water Resource Catchments Overlay Map	16 October 2015
OM-WRC-18	Water Resource Catchments Overlay Map	16 October 2015
OM-WRC-22	Water Resource Catchments Overlay Map	16 October 2015
OM-WRC-23	Water Resource Catchments Overlay Map	16 October 2015

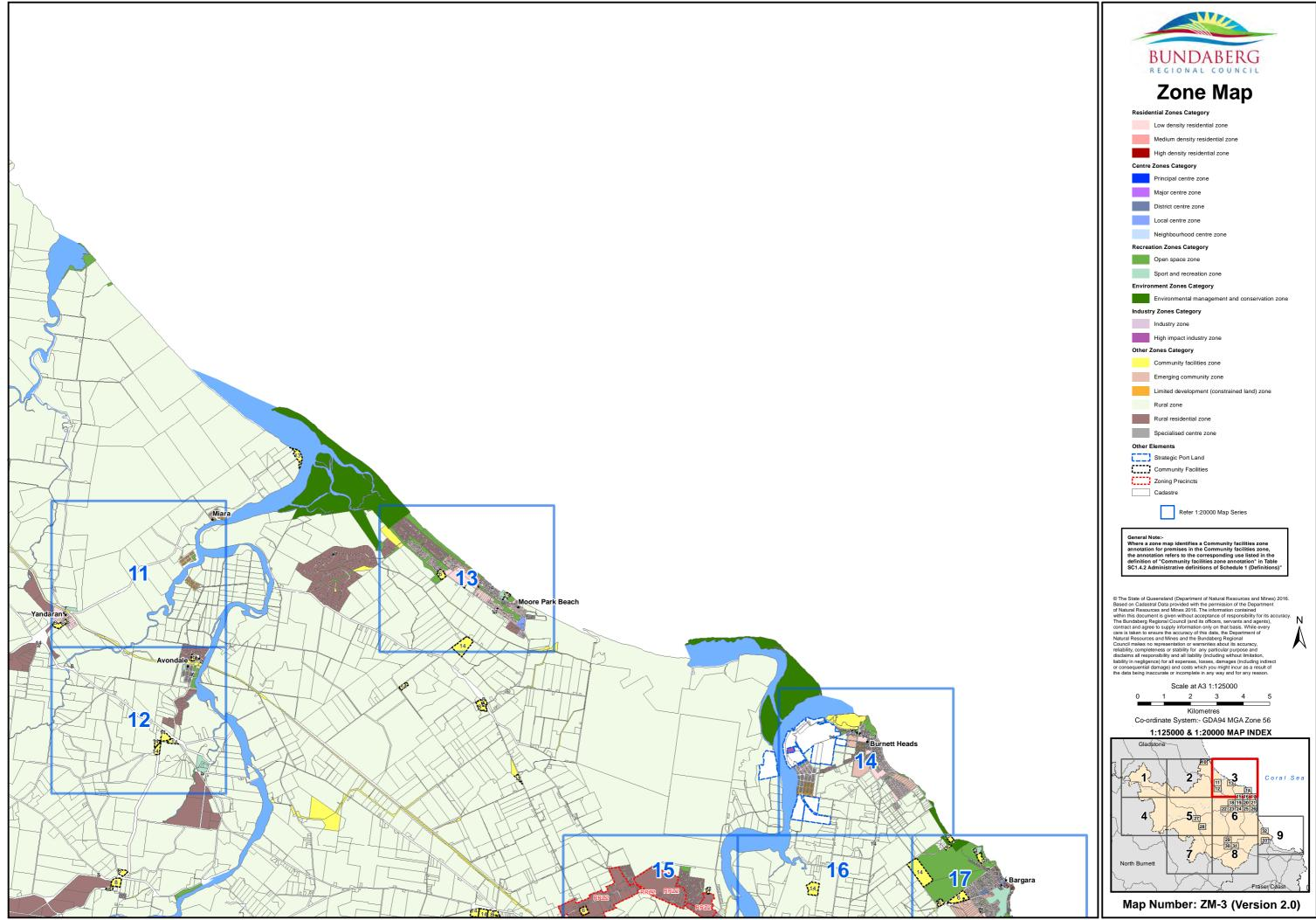
This page has been intentionally left blank

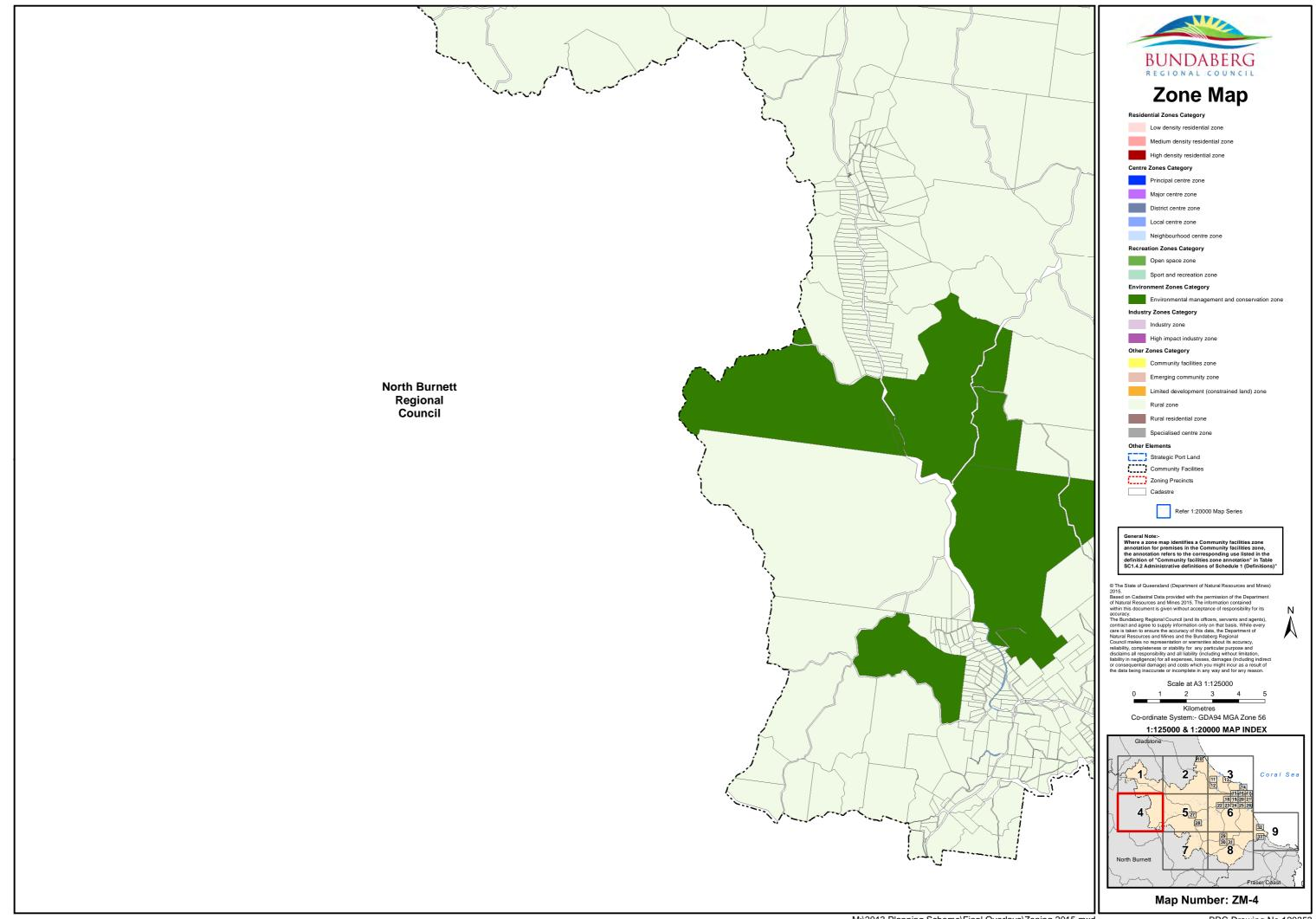
SC2.1 Zone maps

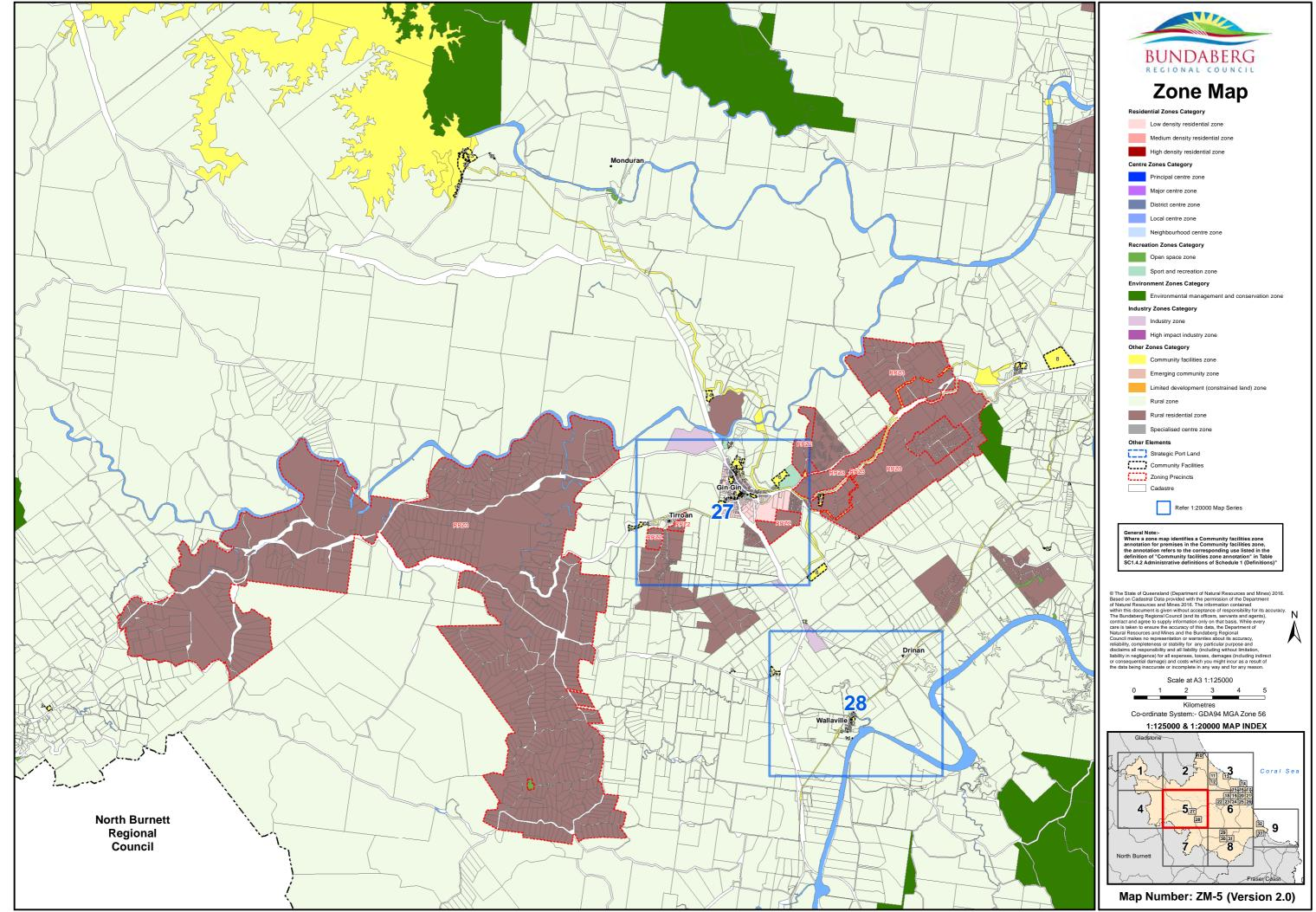
This page has been intentionally left blank

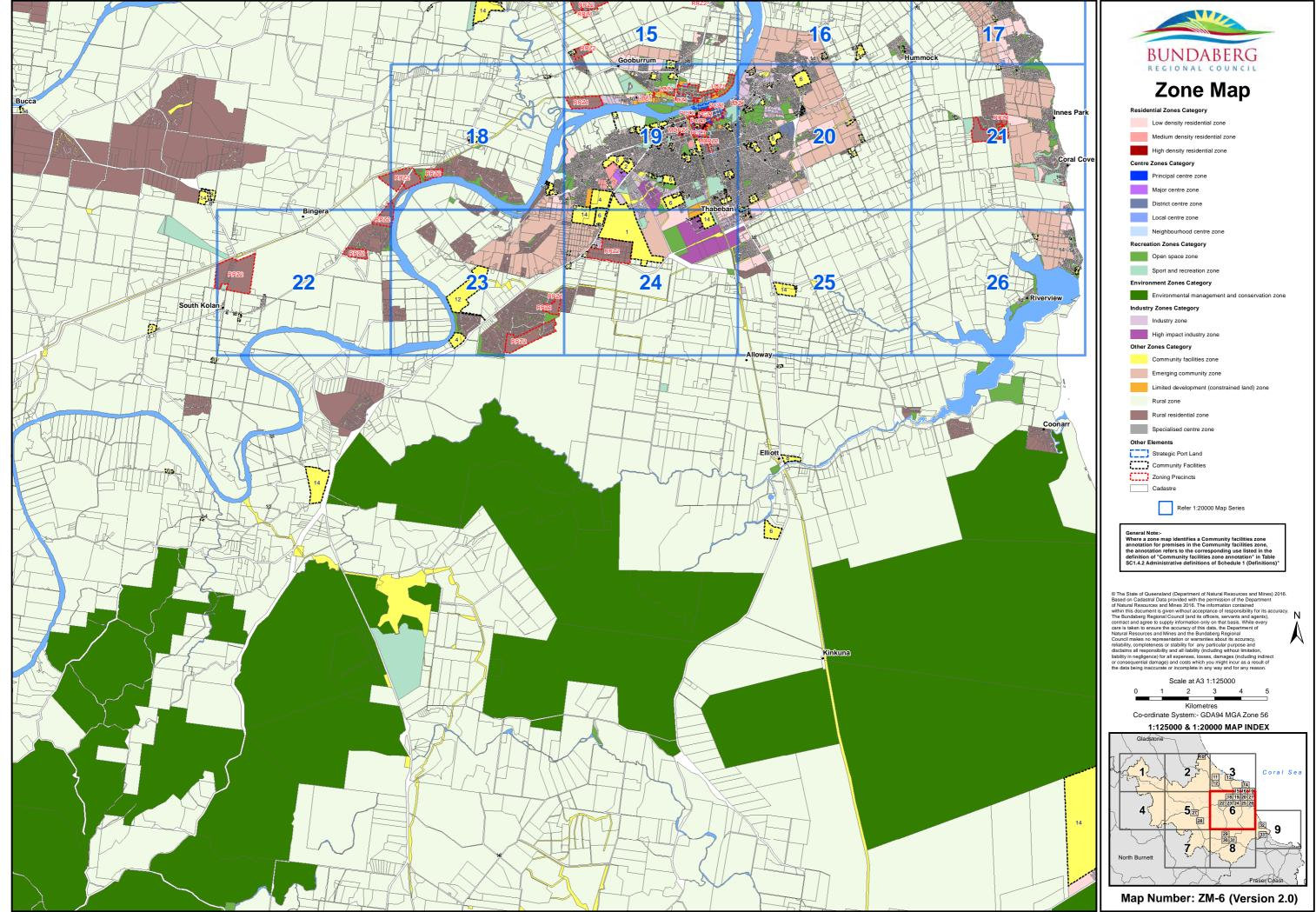


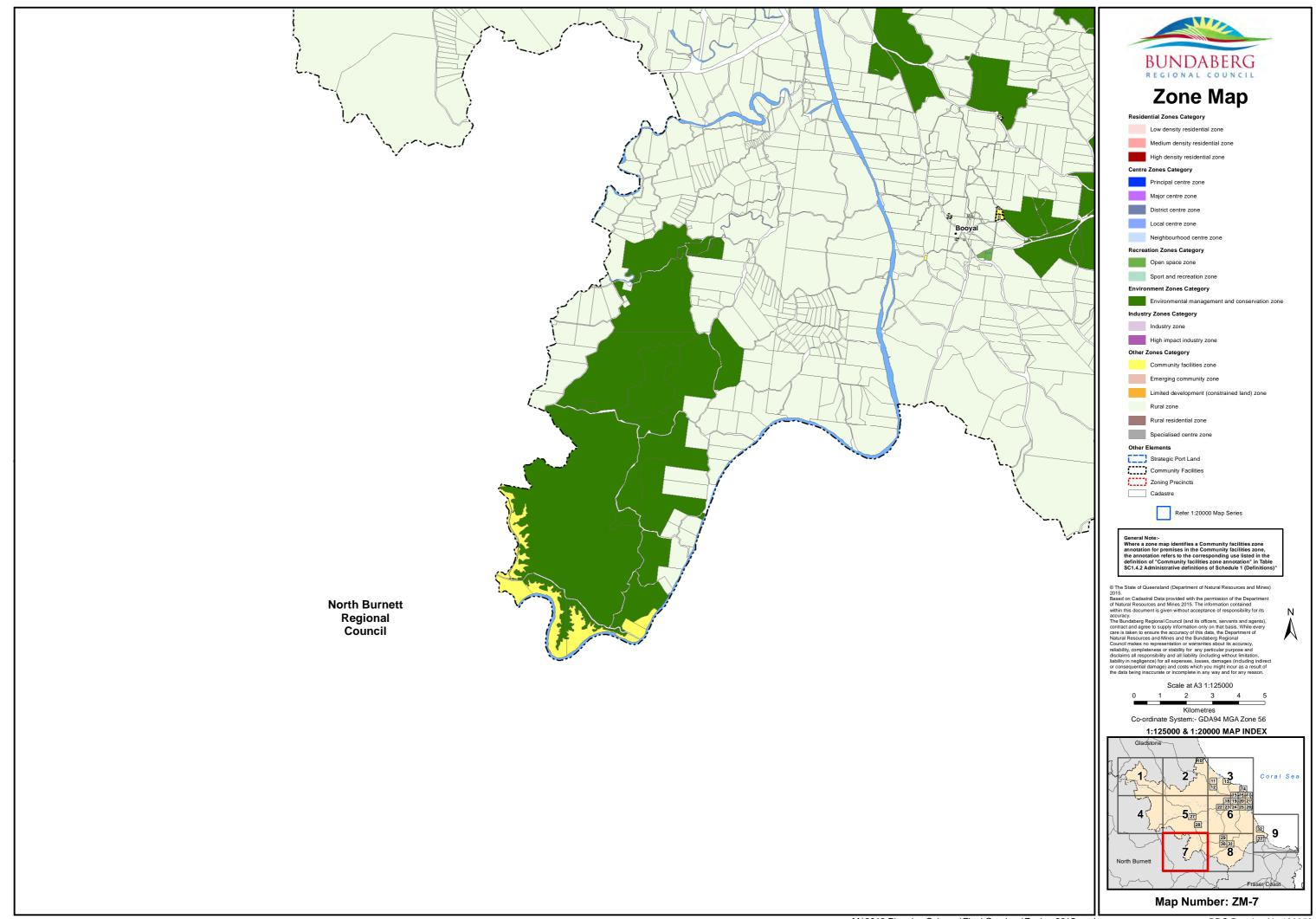


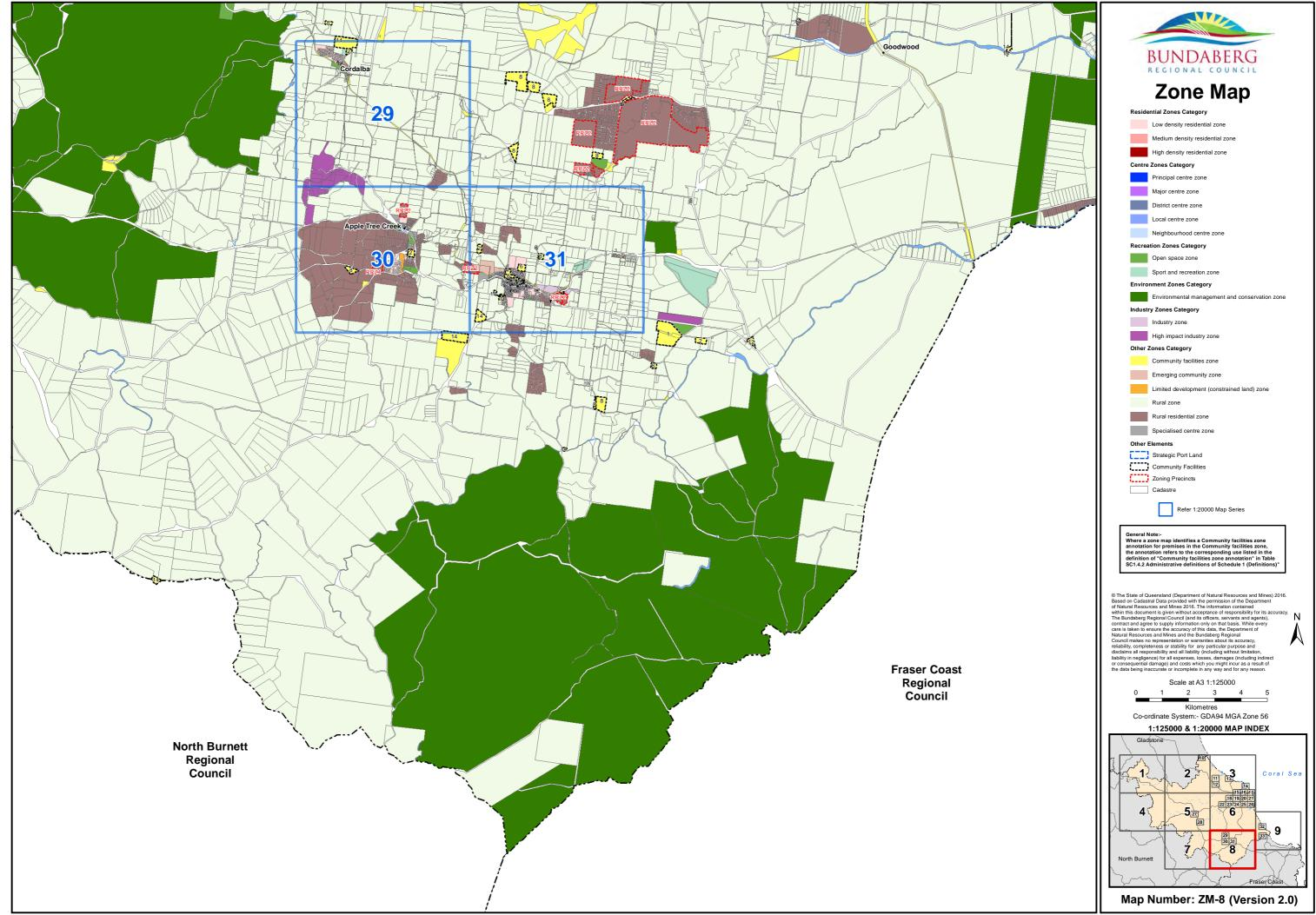


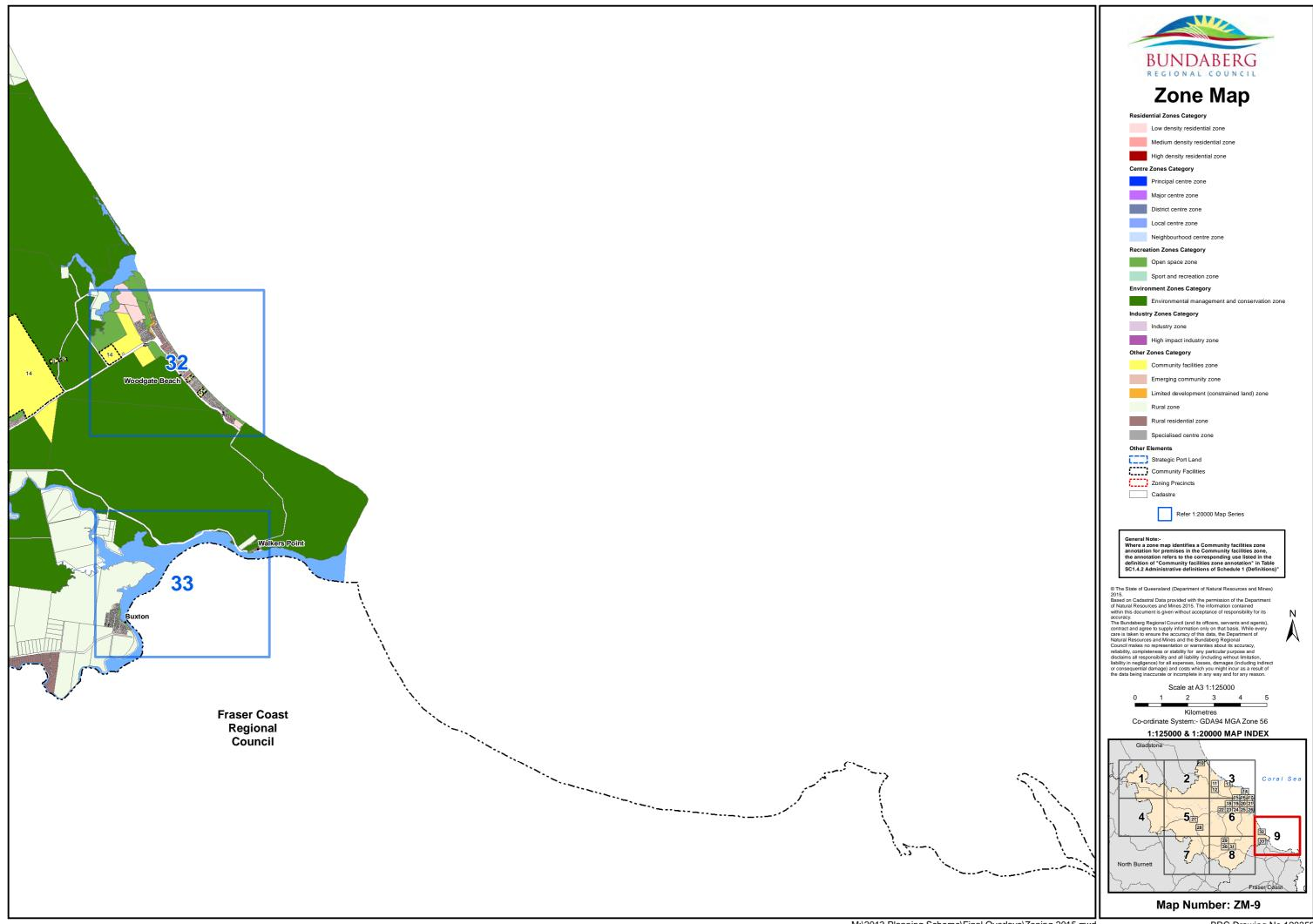


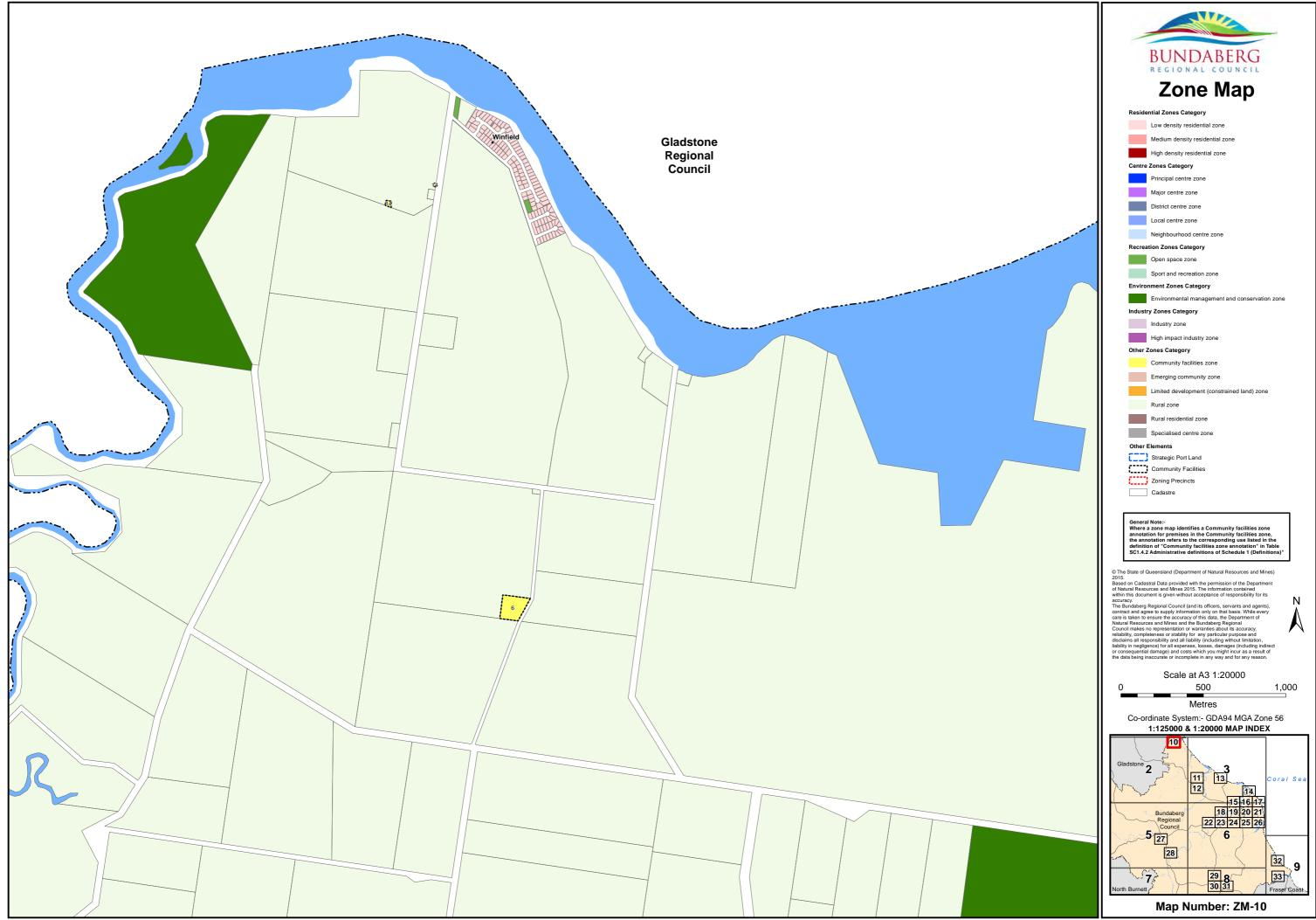




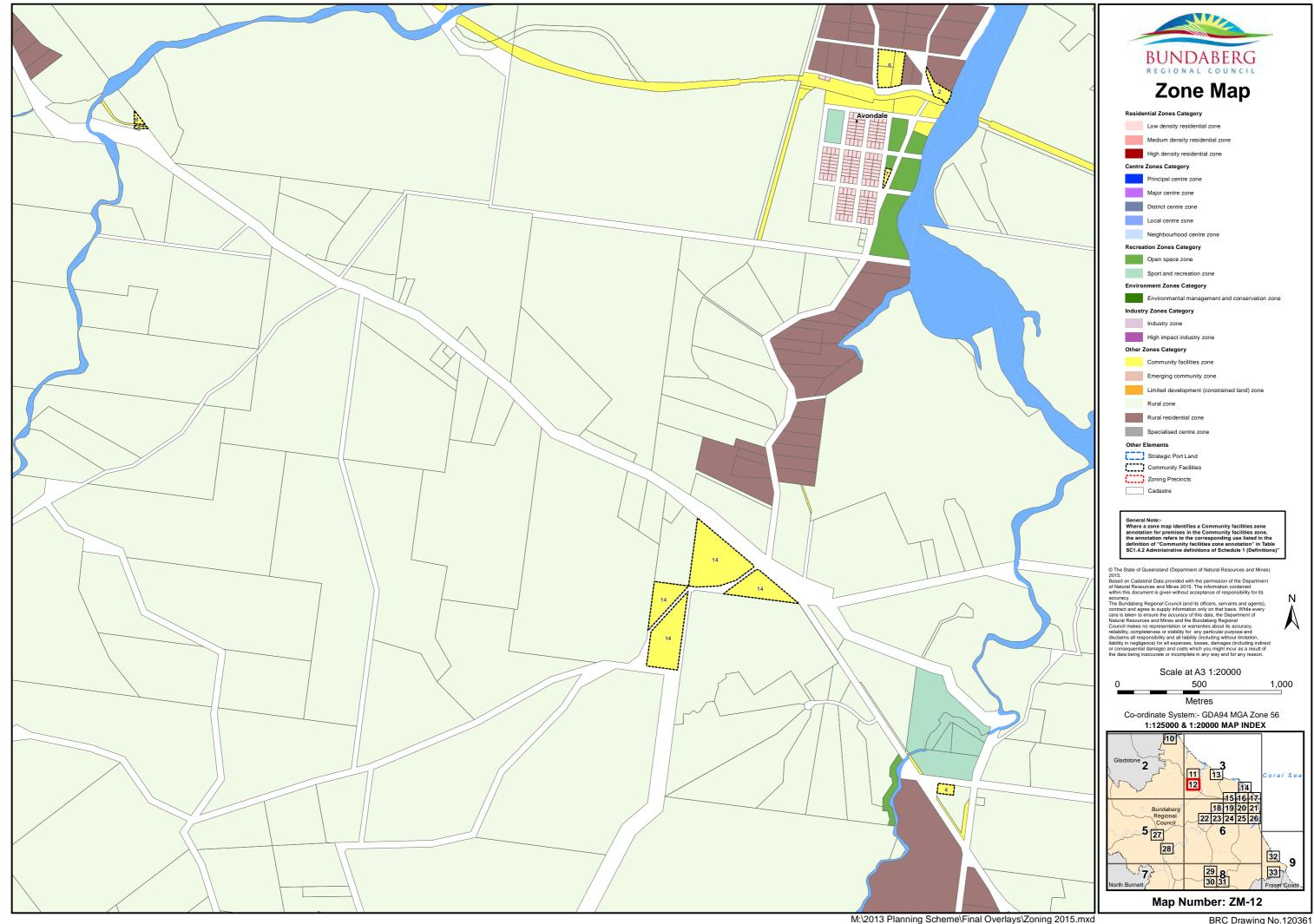


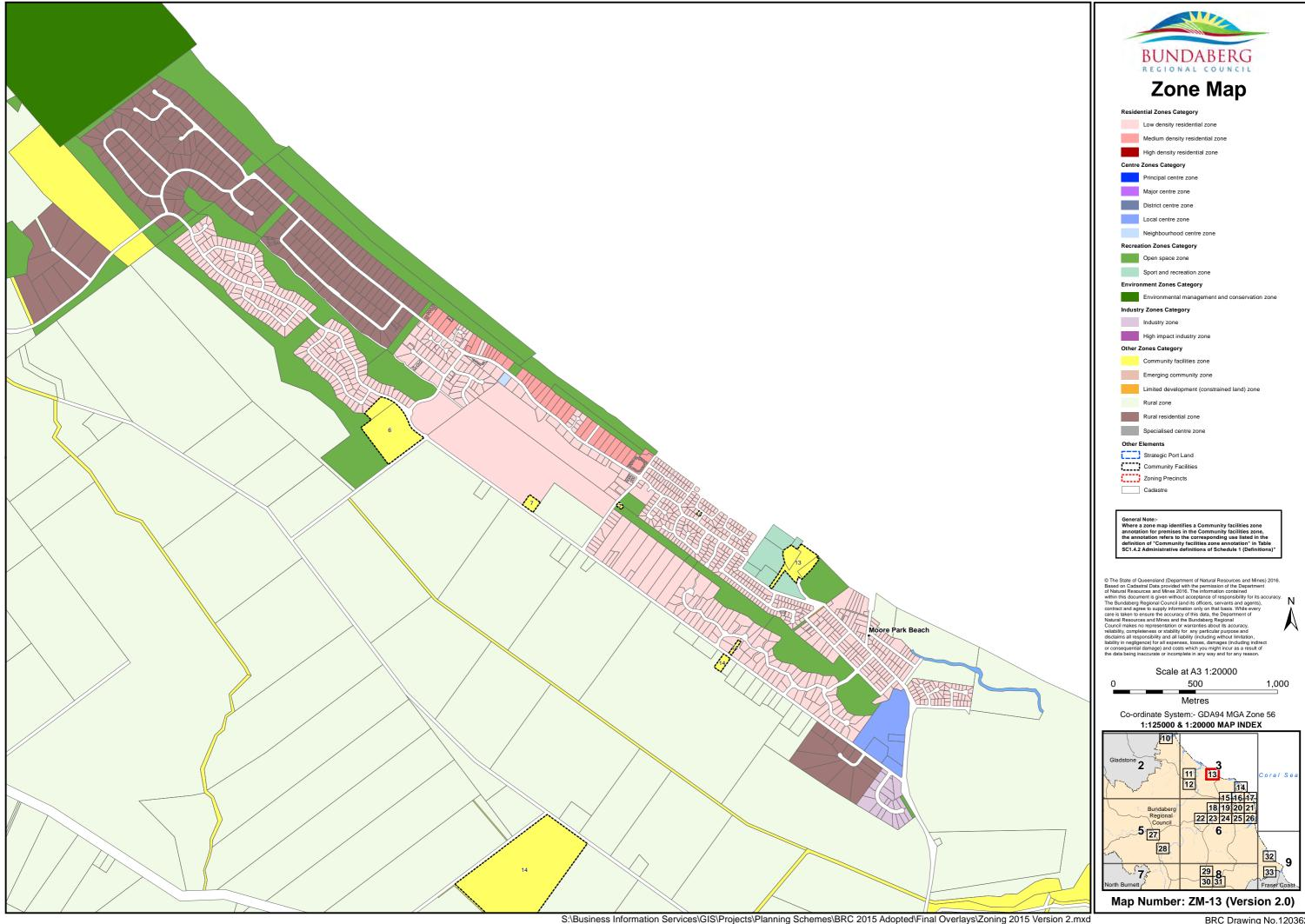


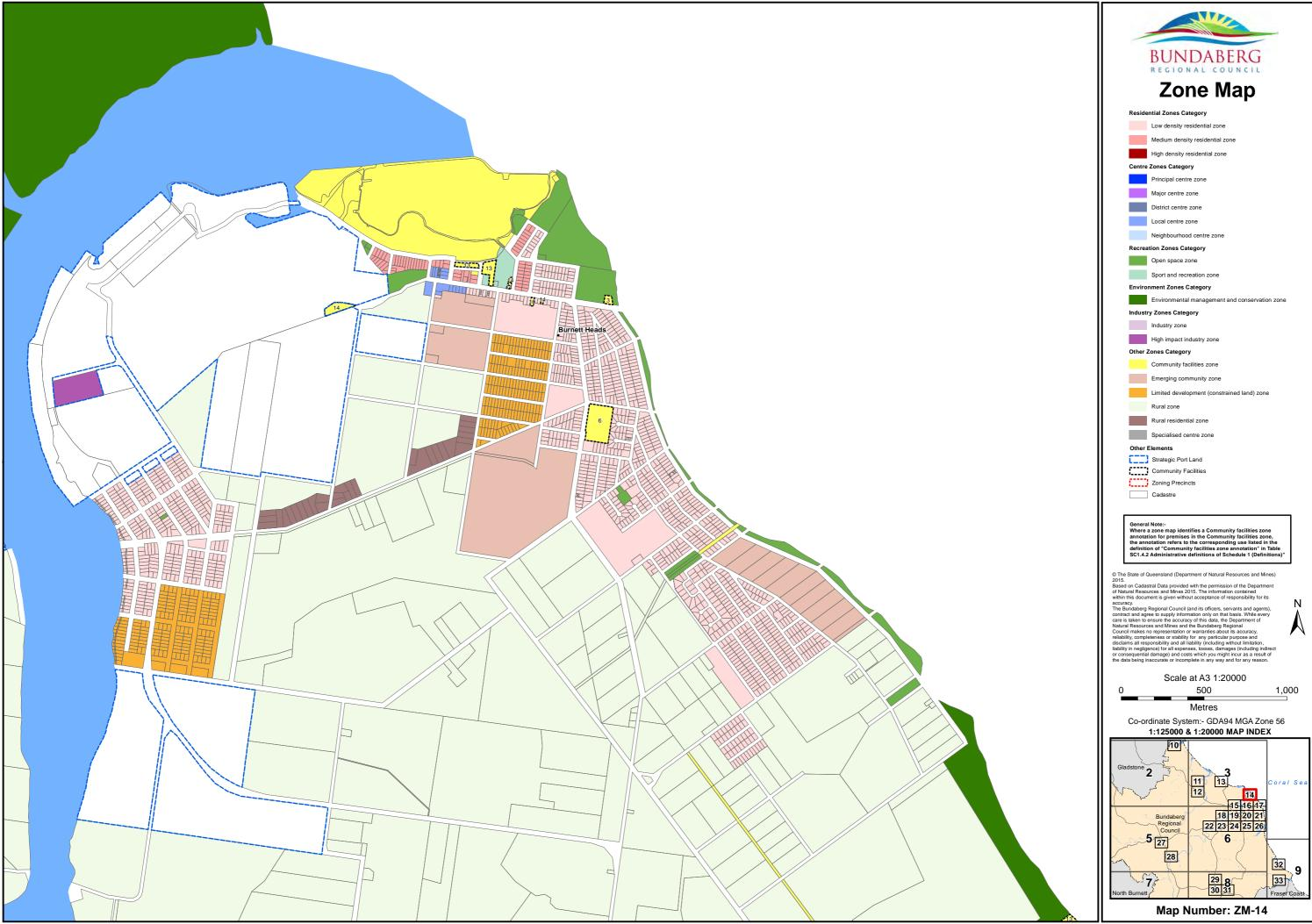


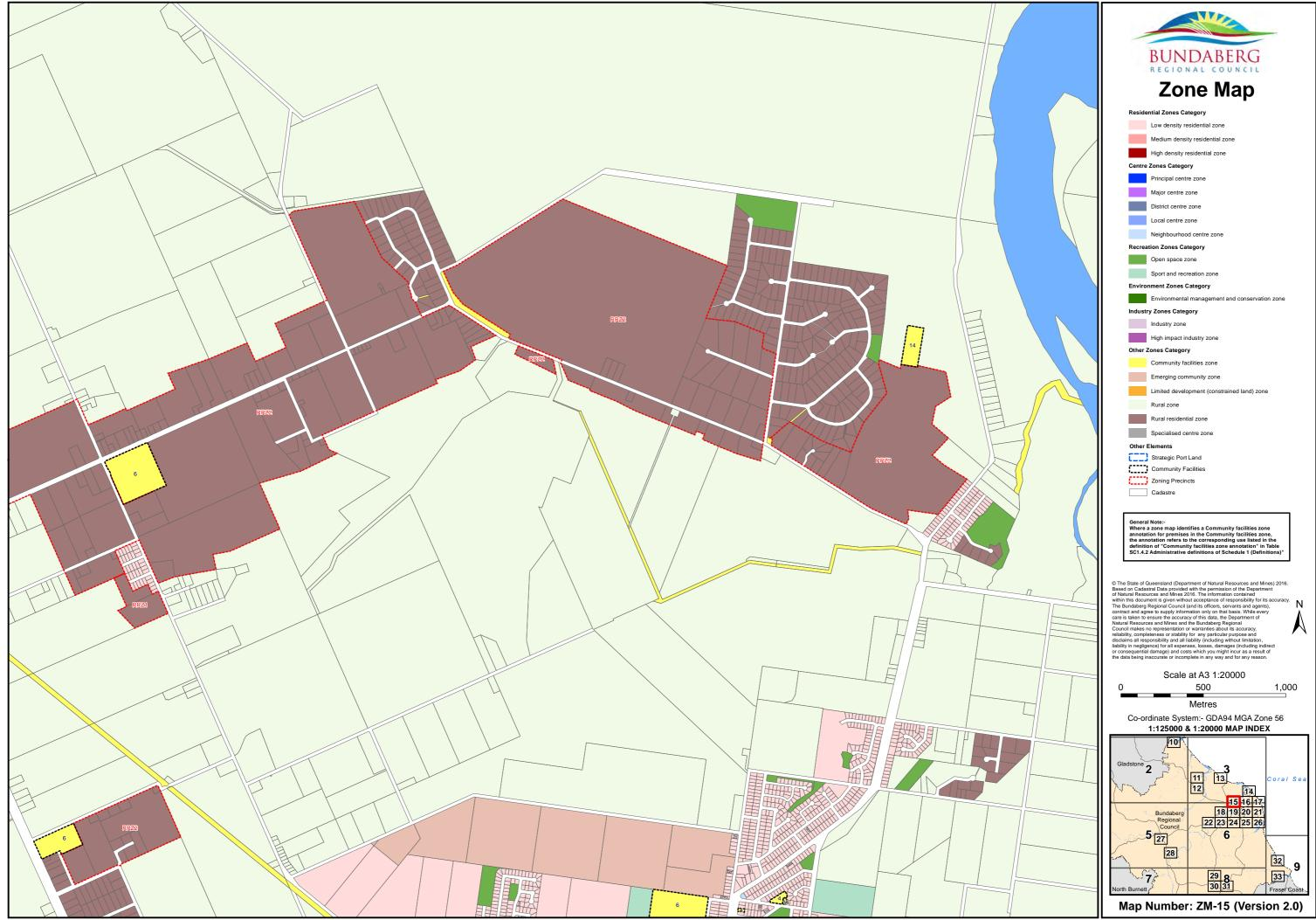


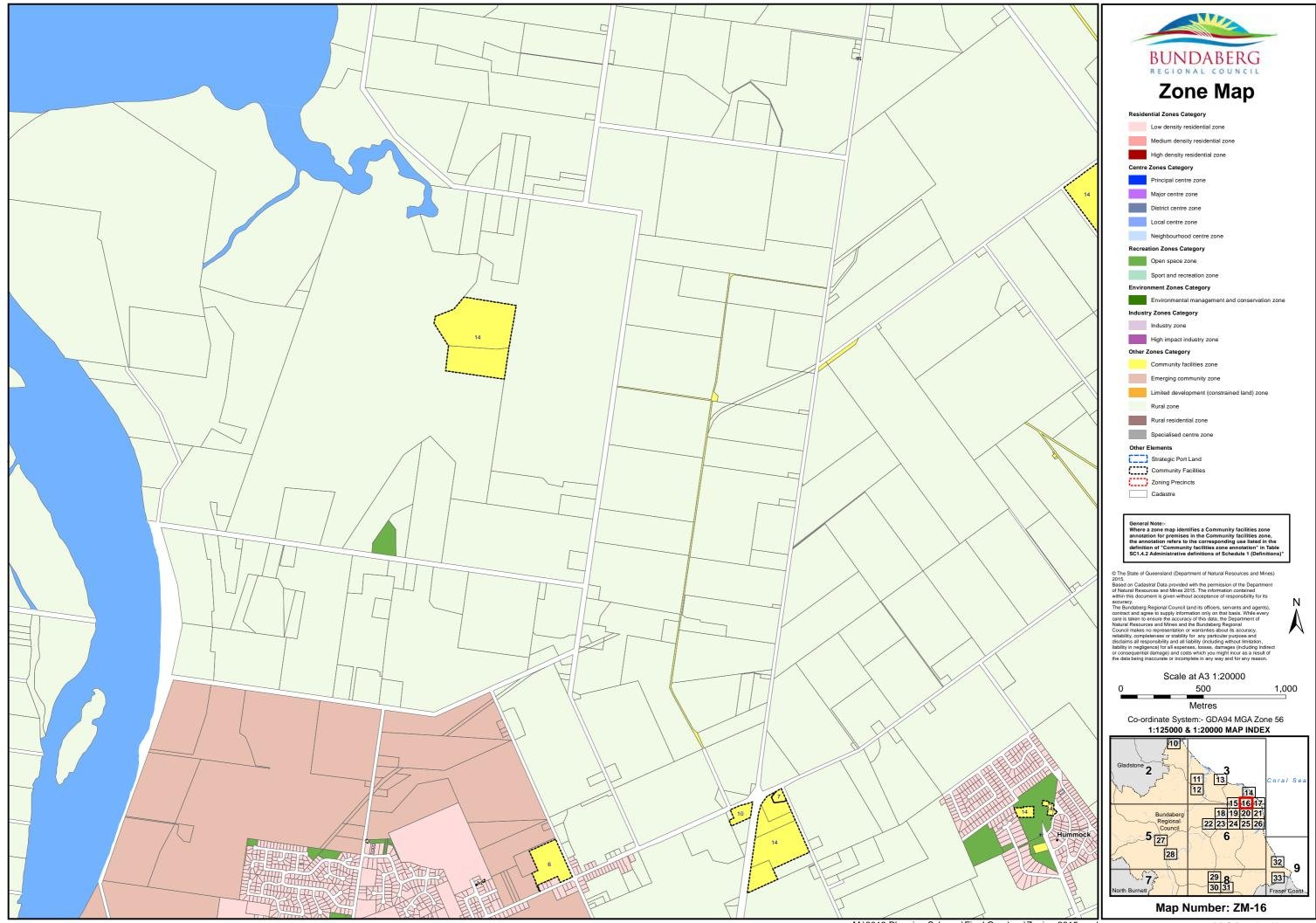


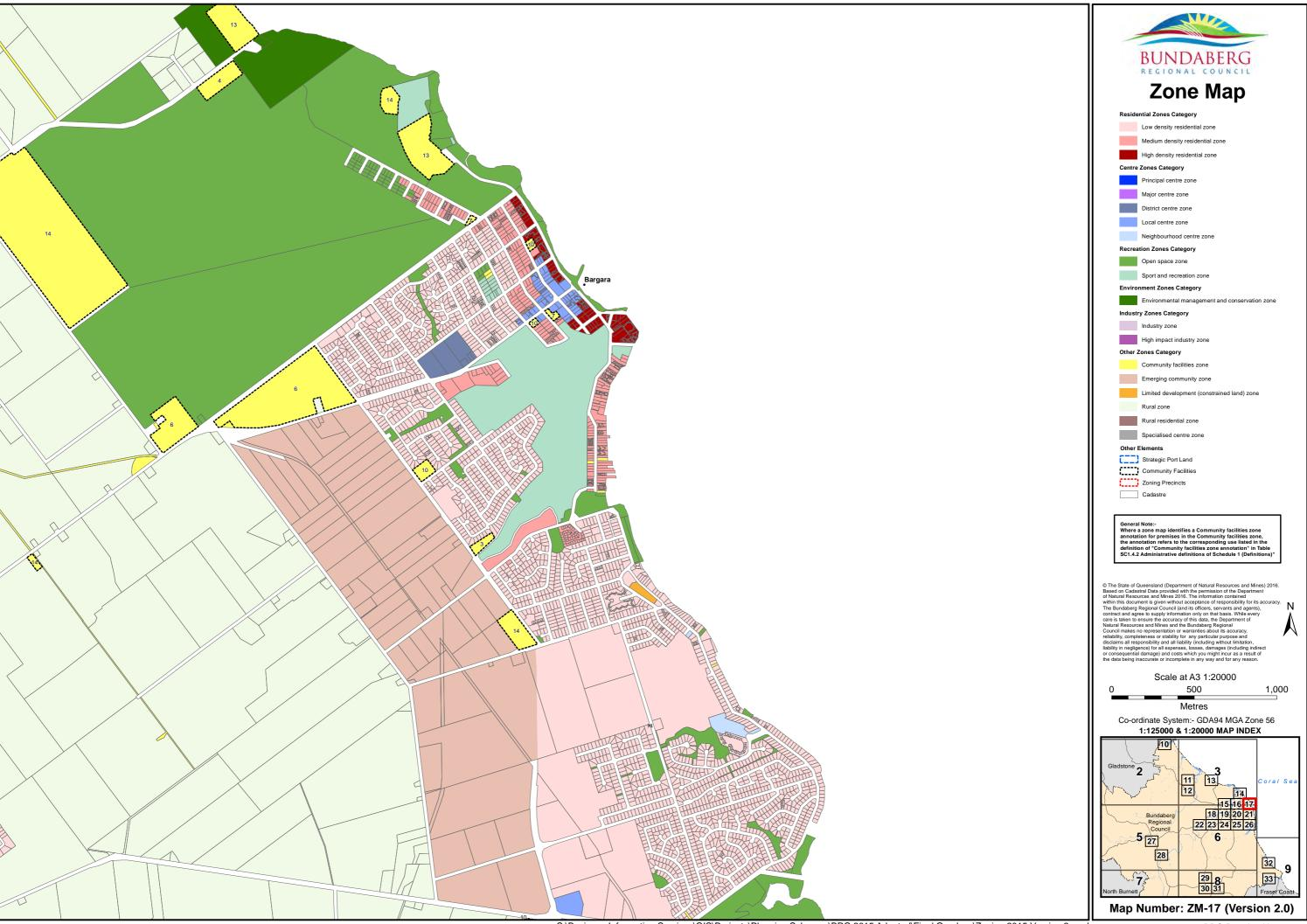


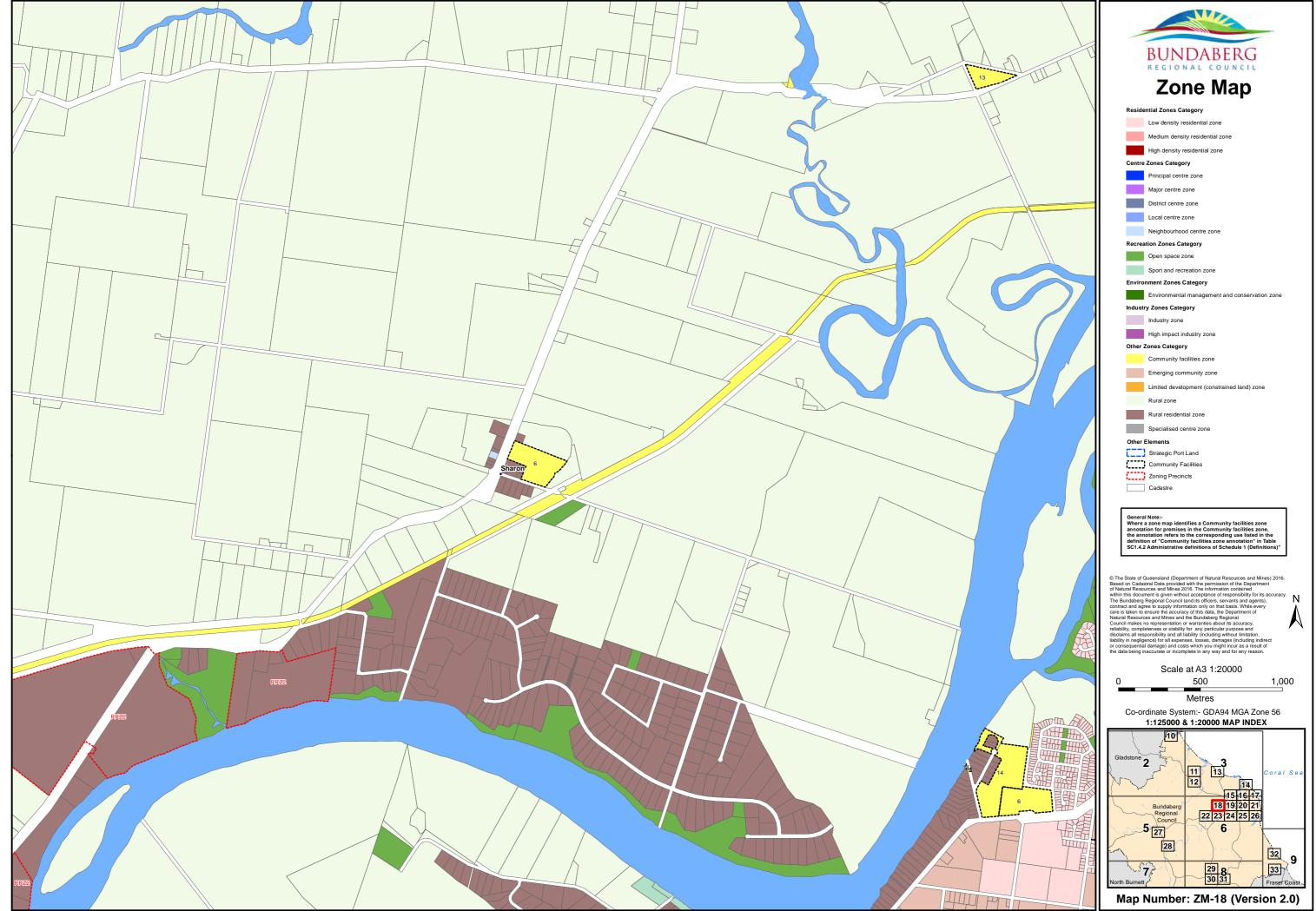


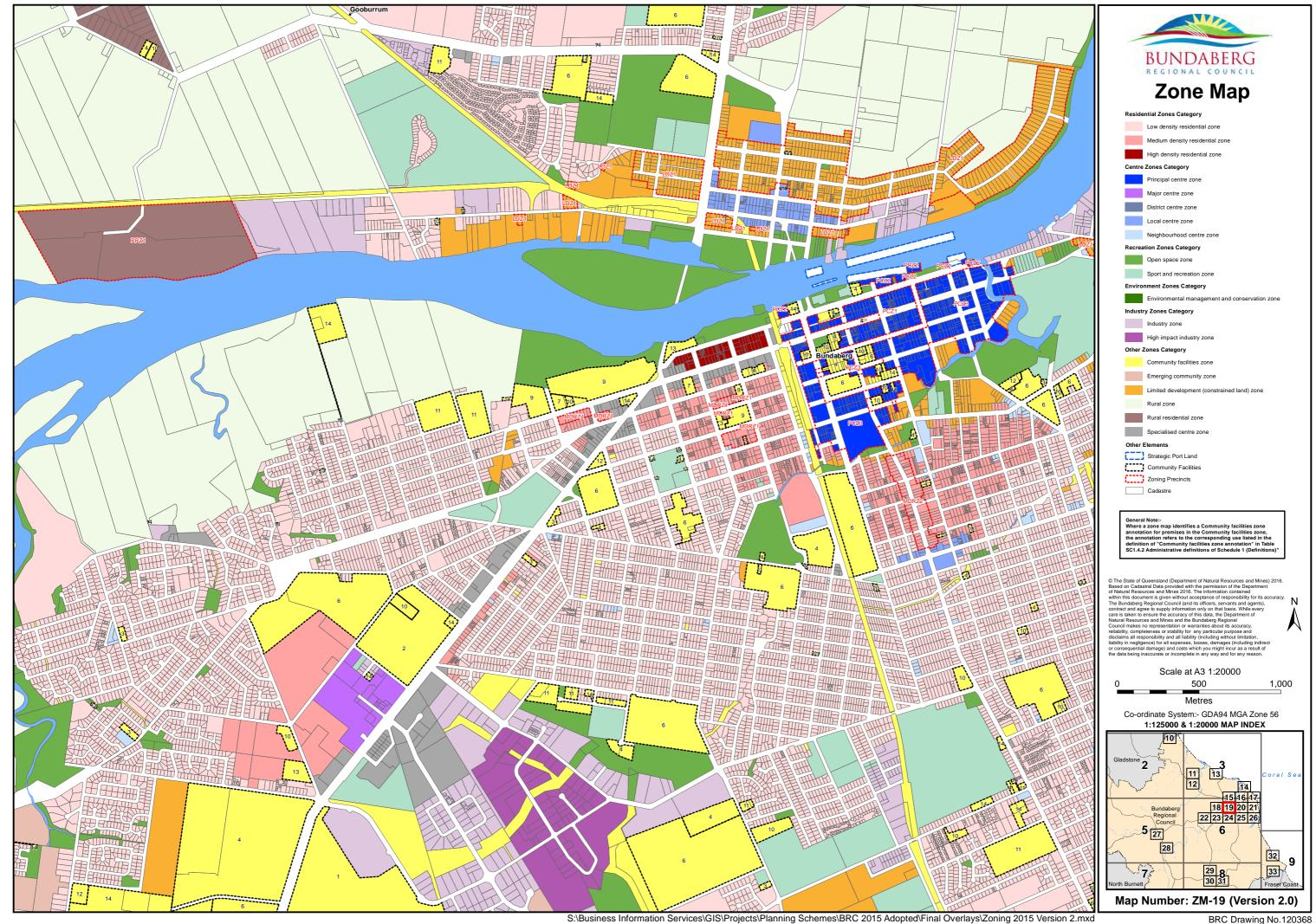


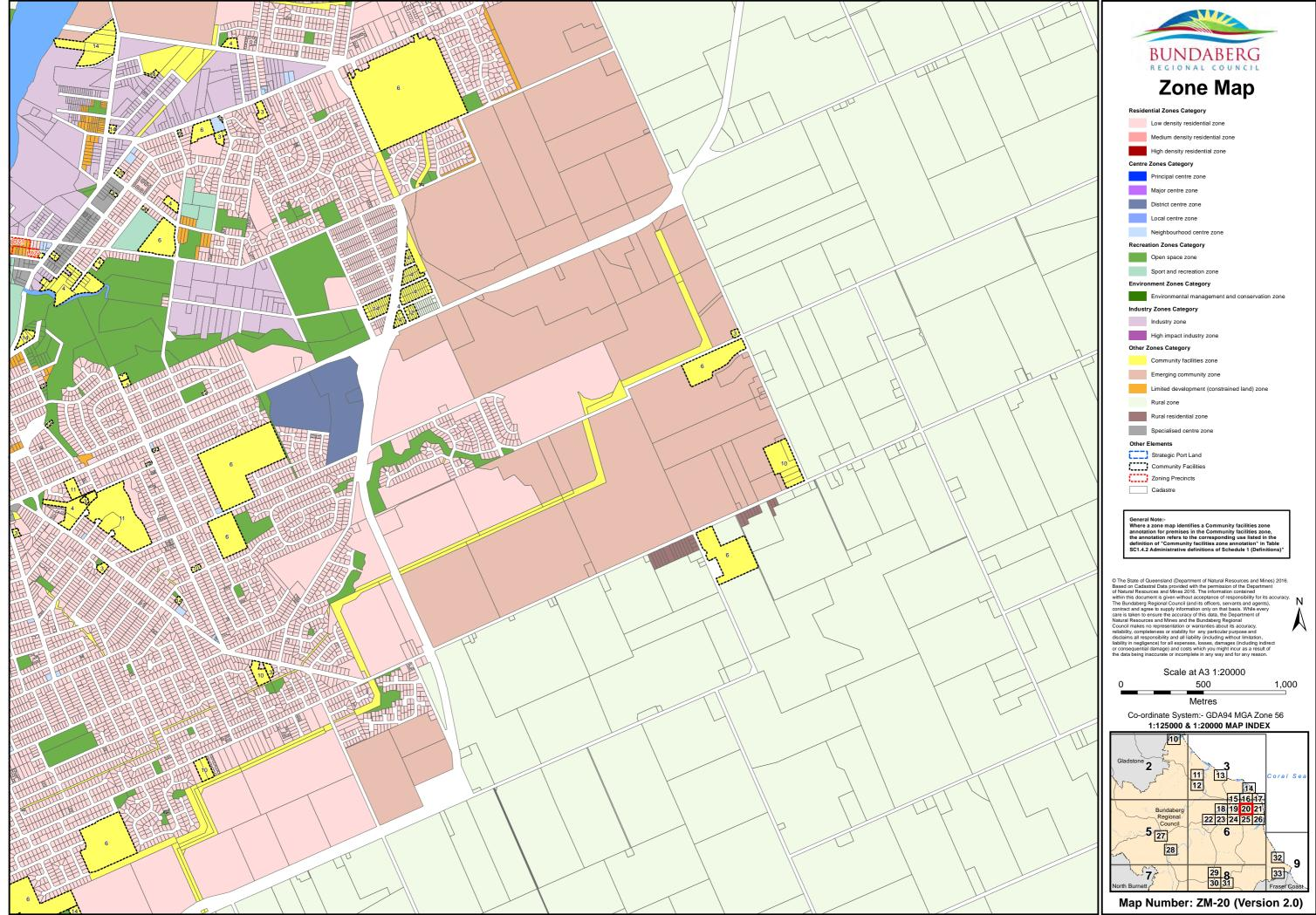


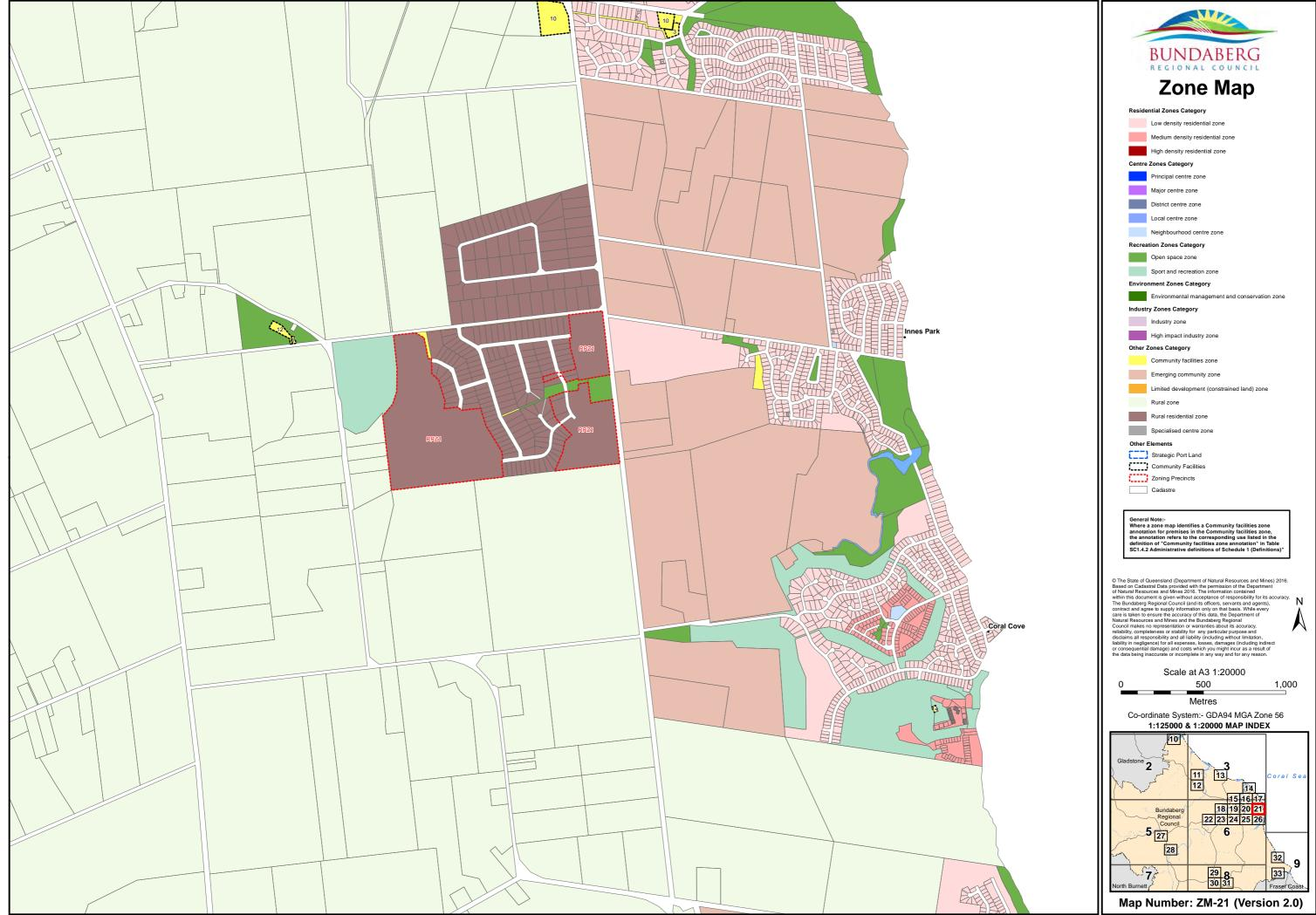


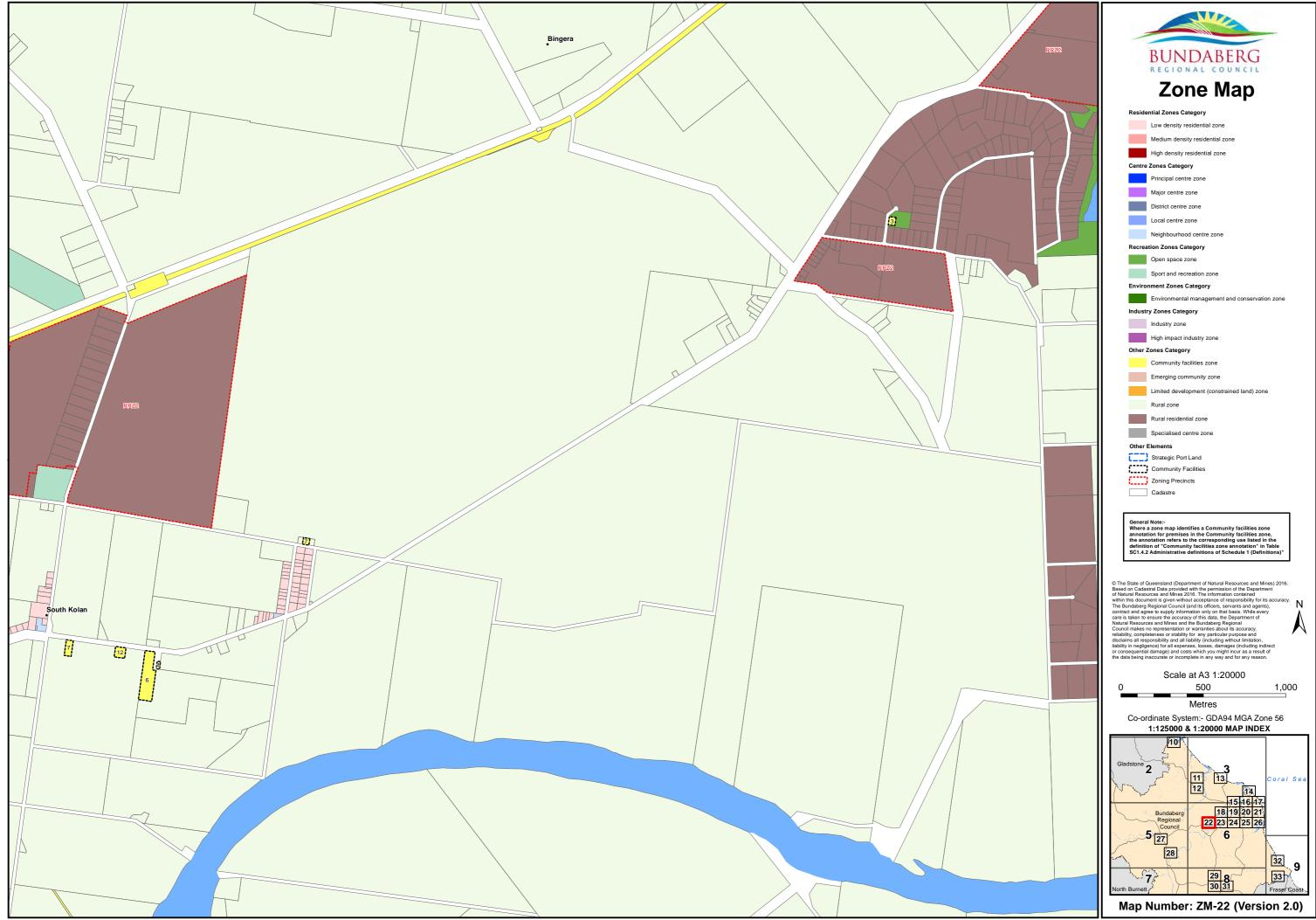


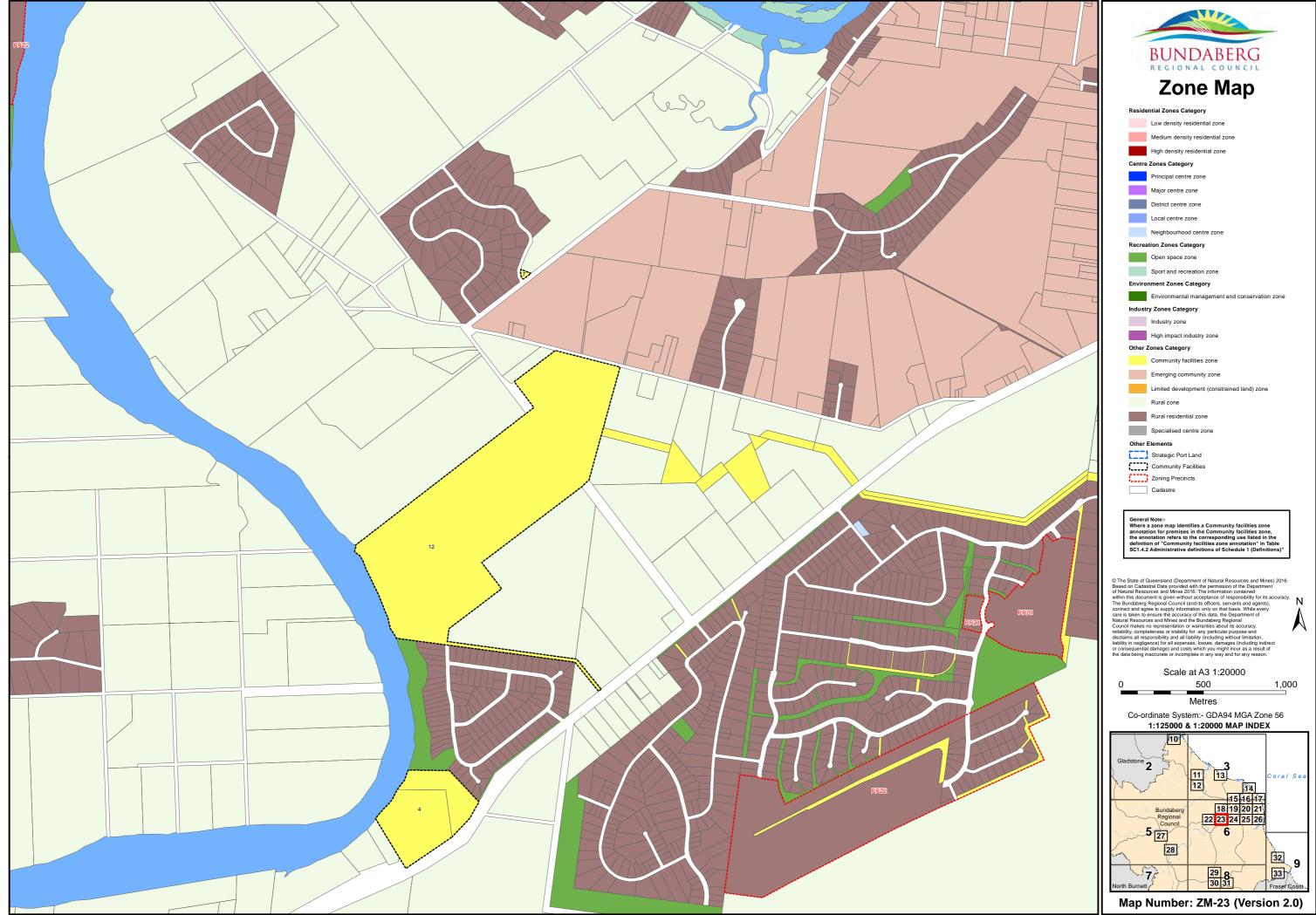


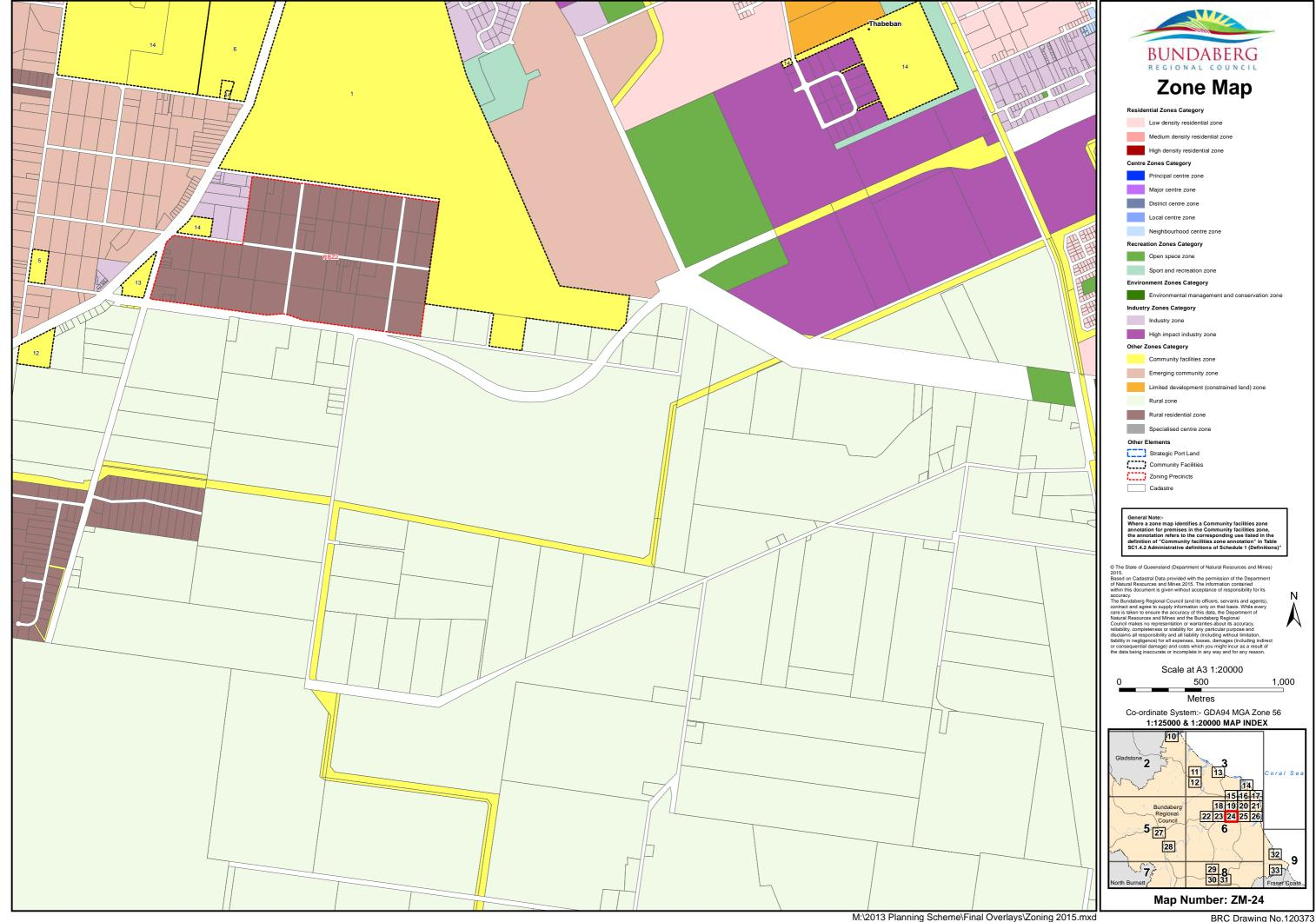


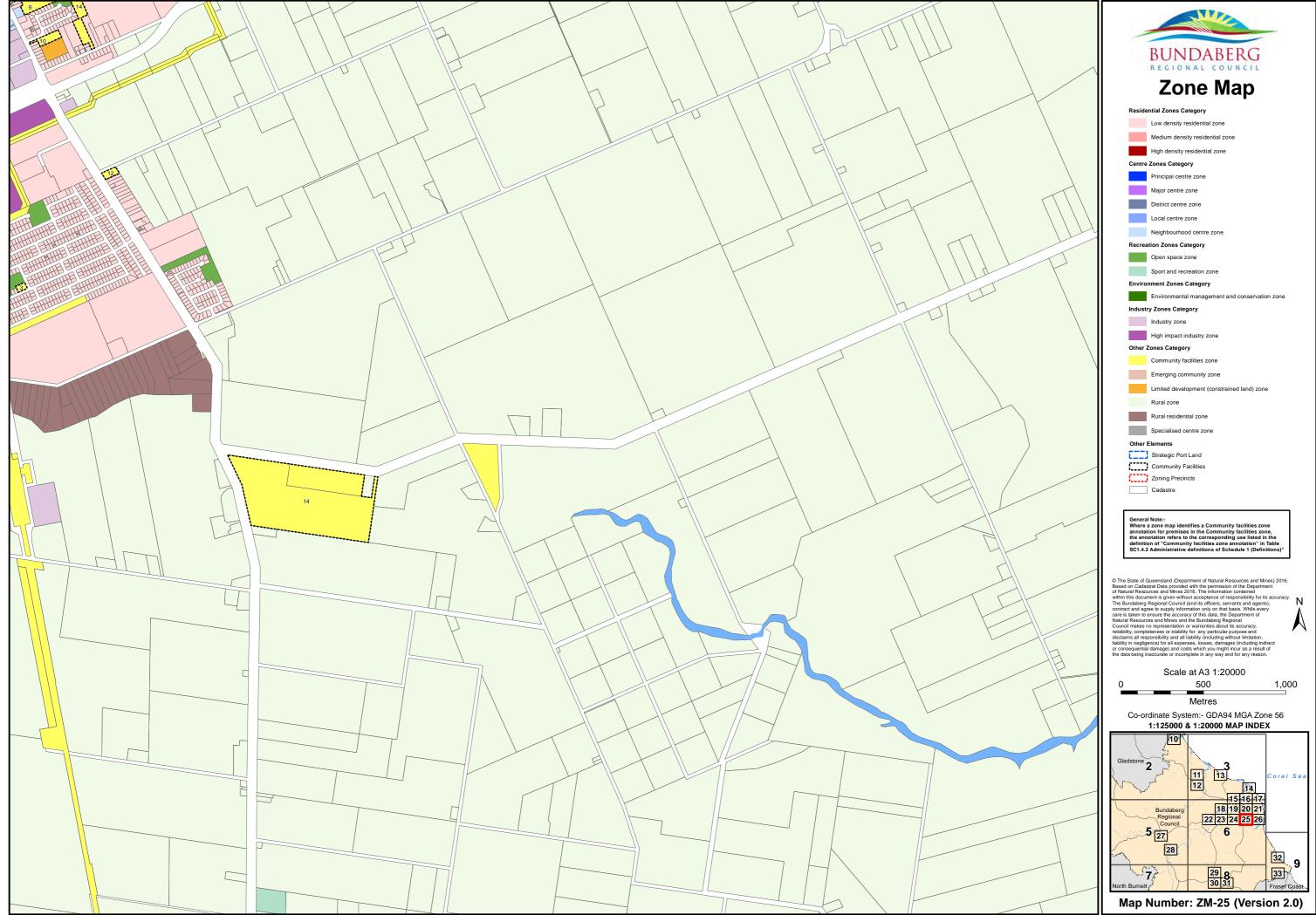


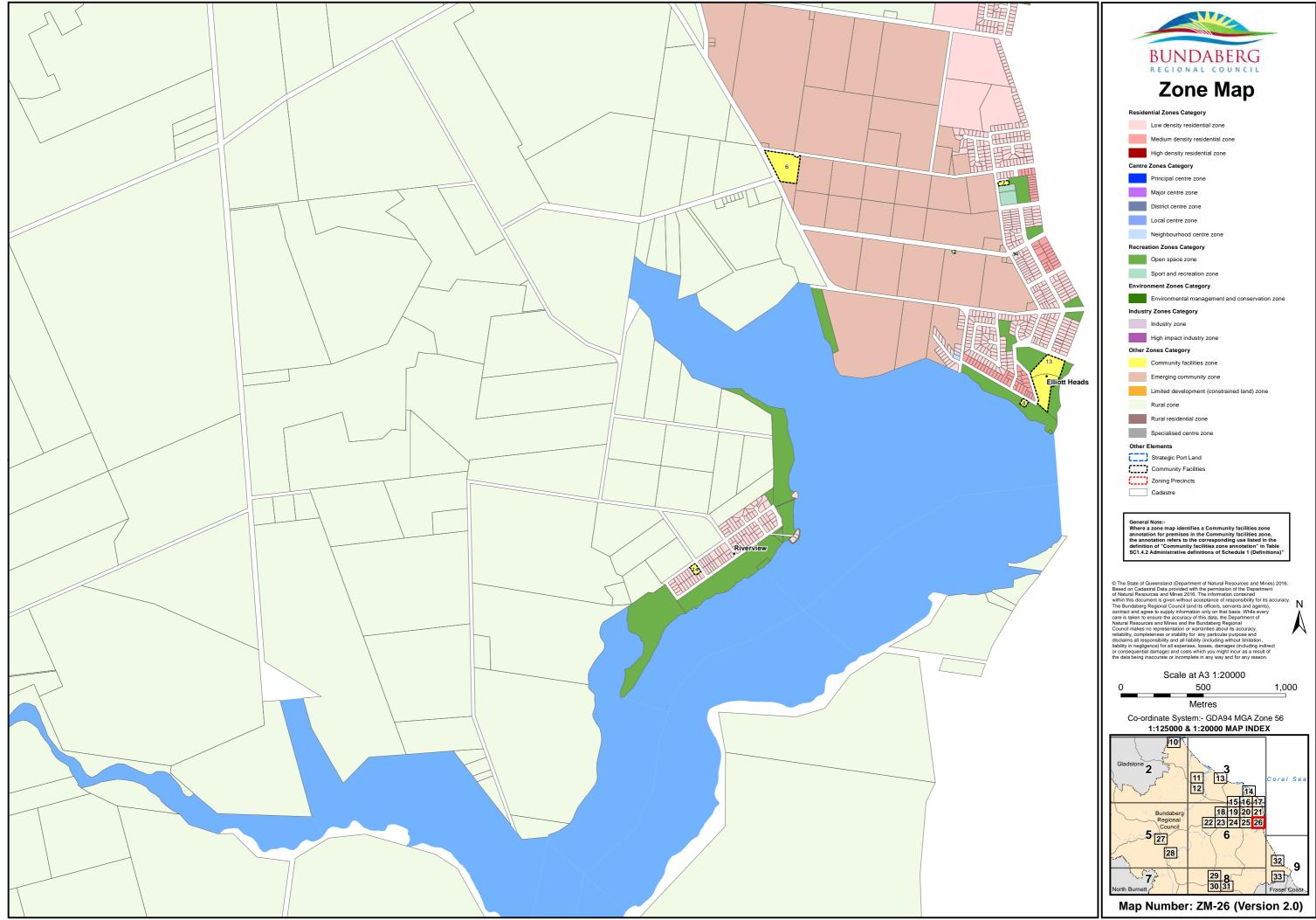


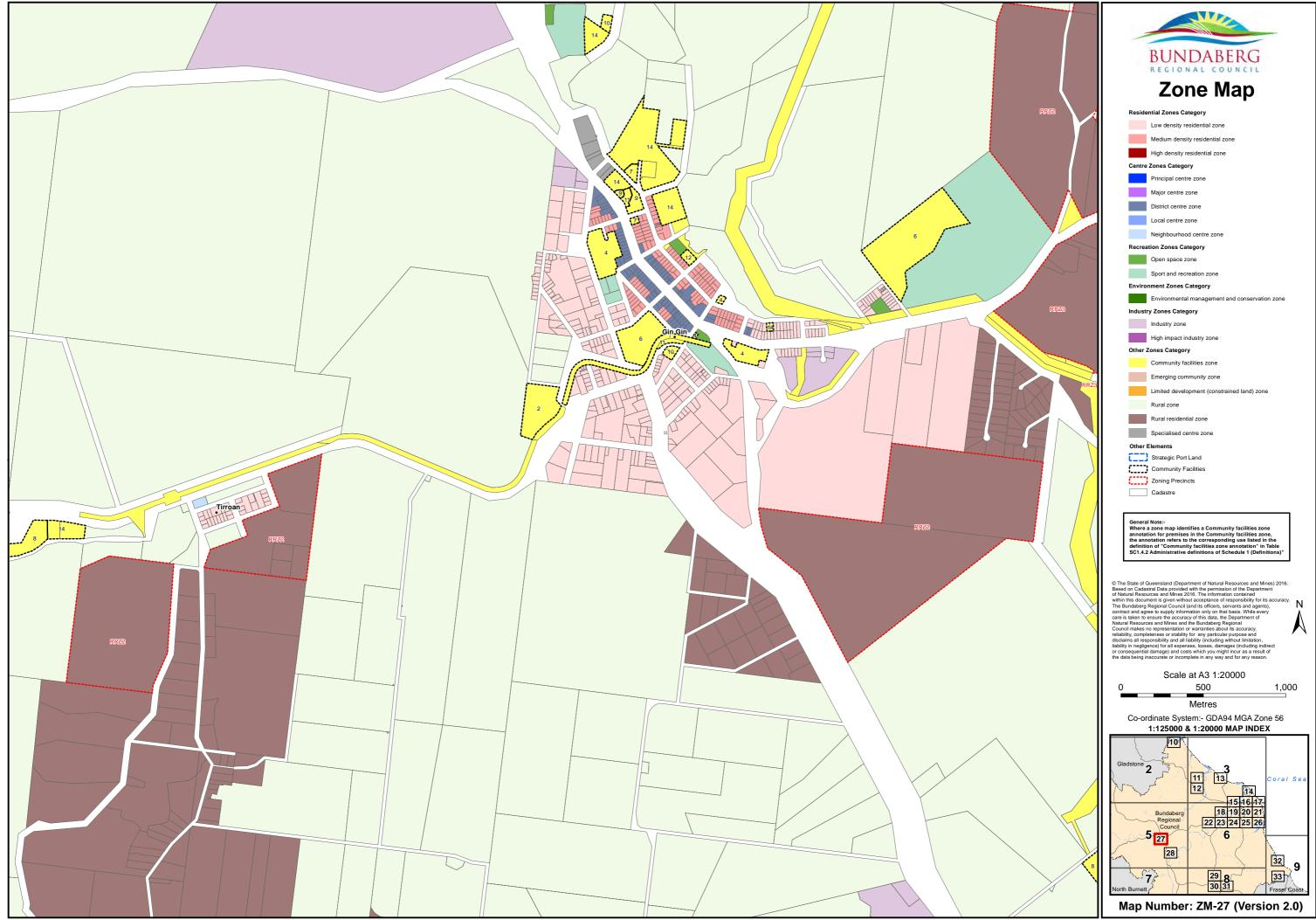


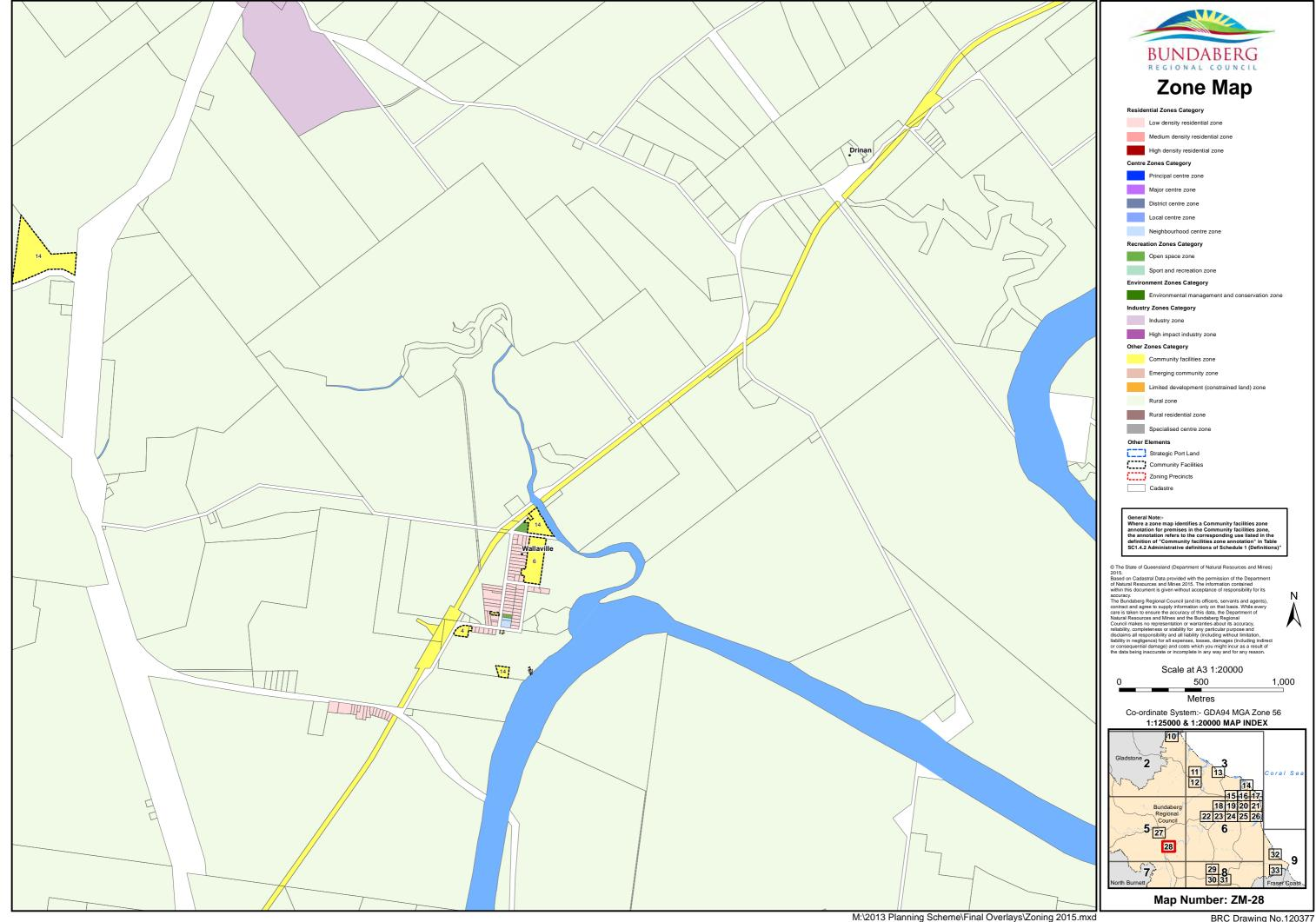




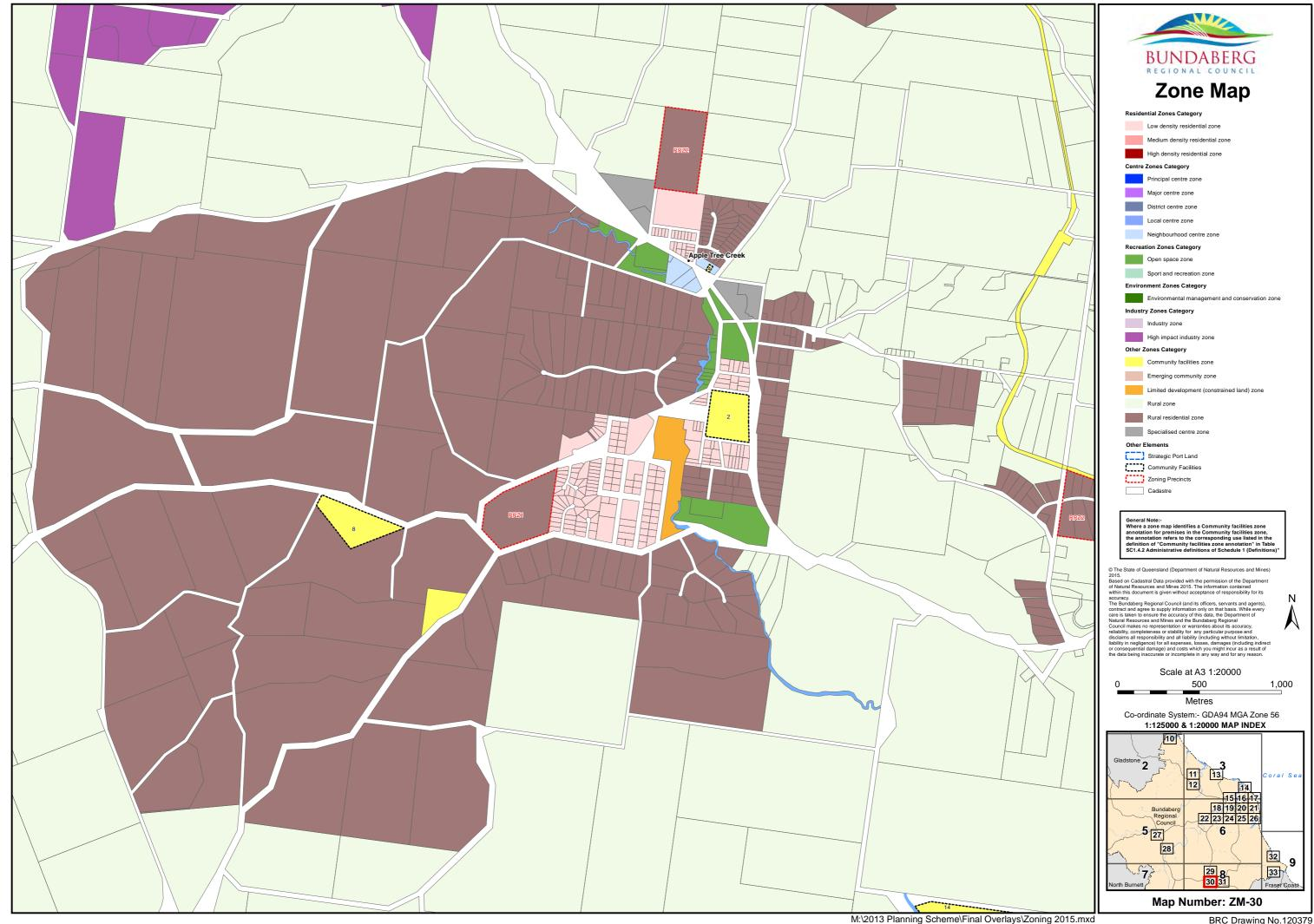


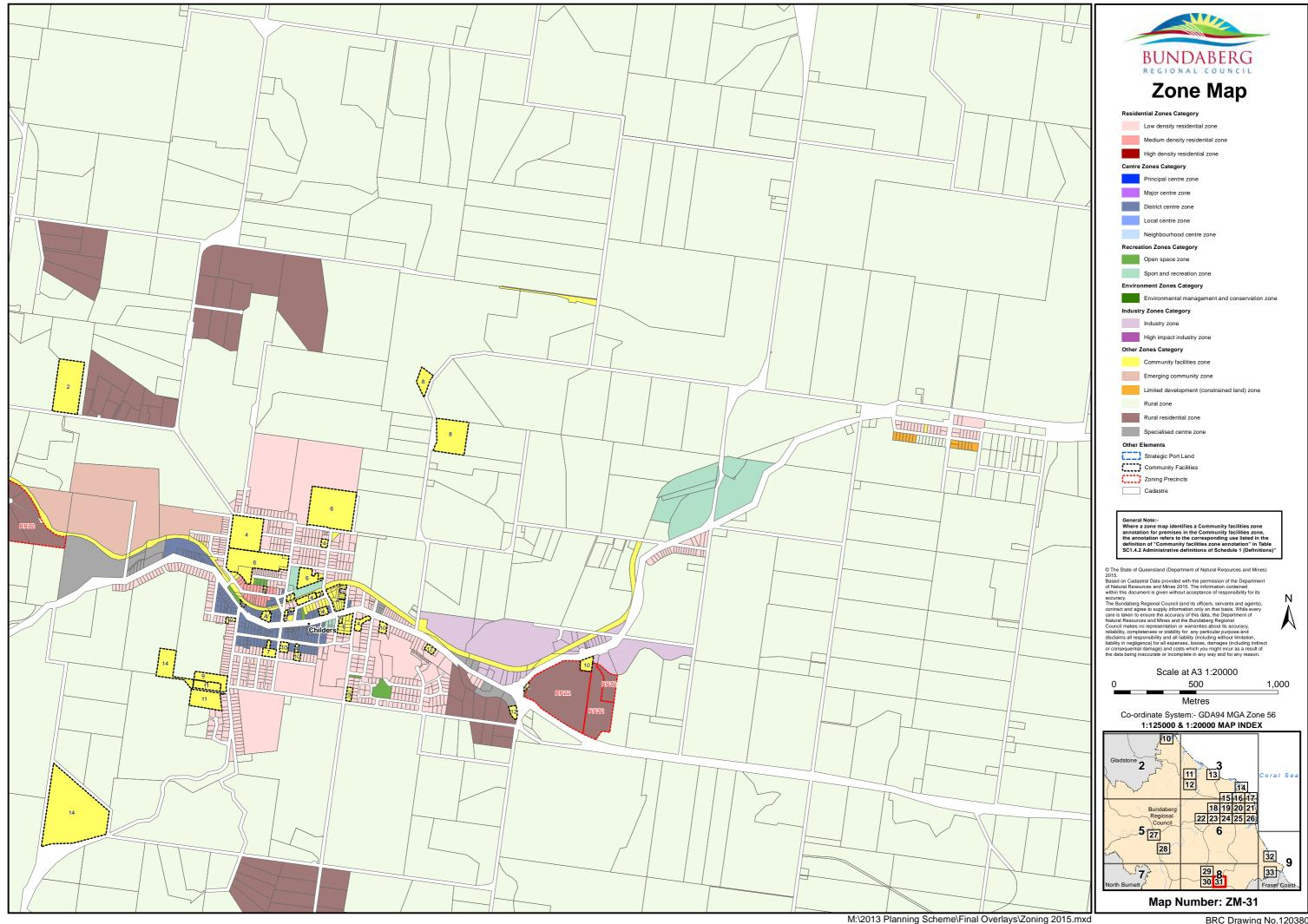




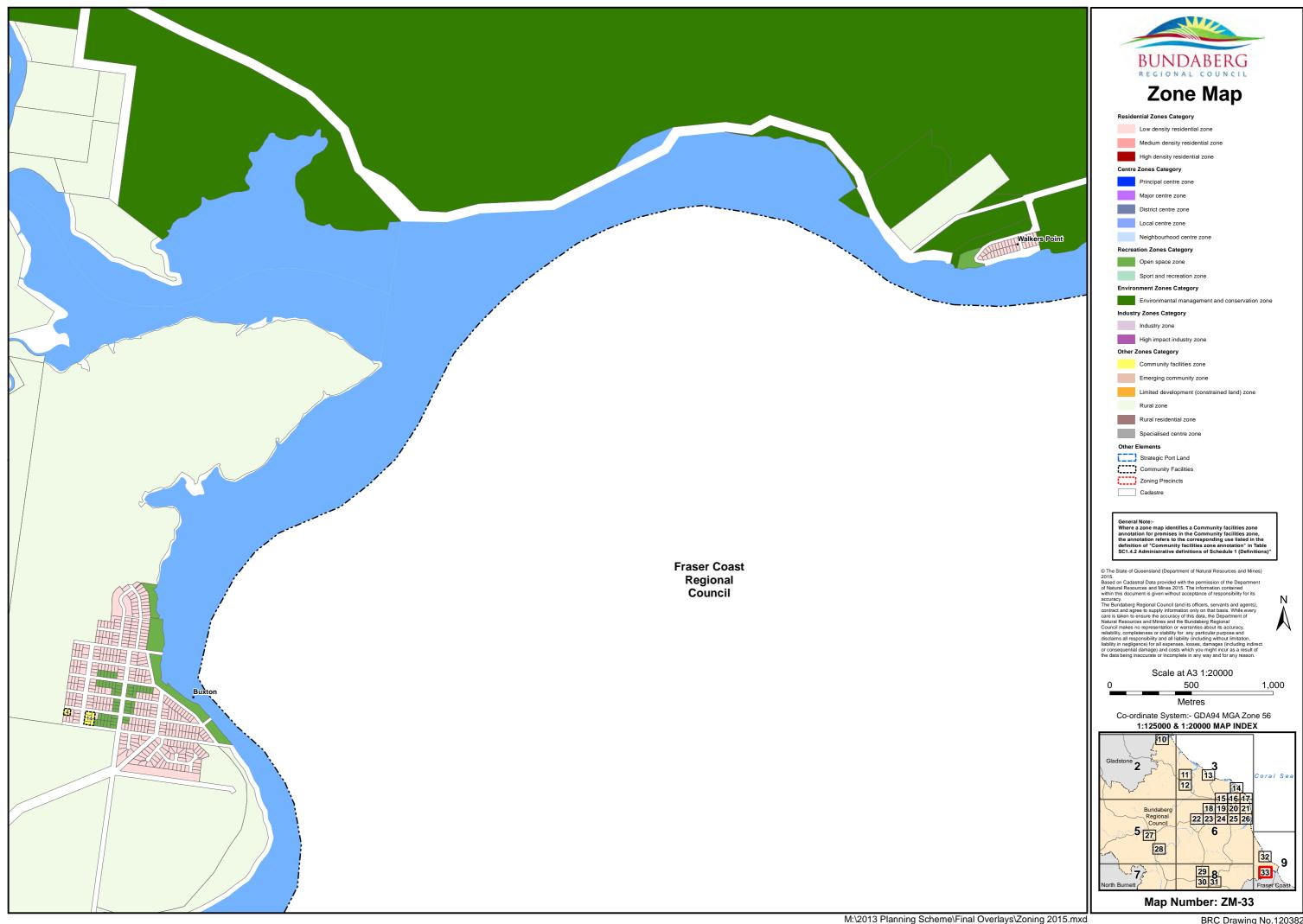






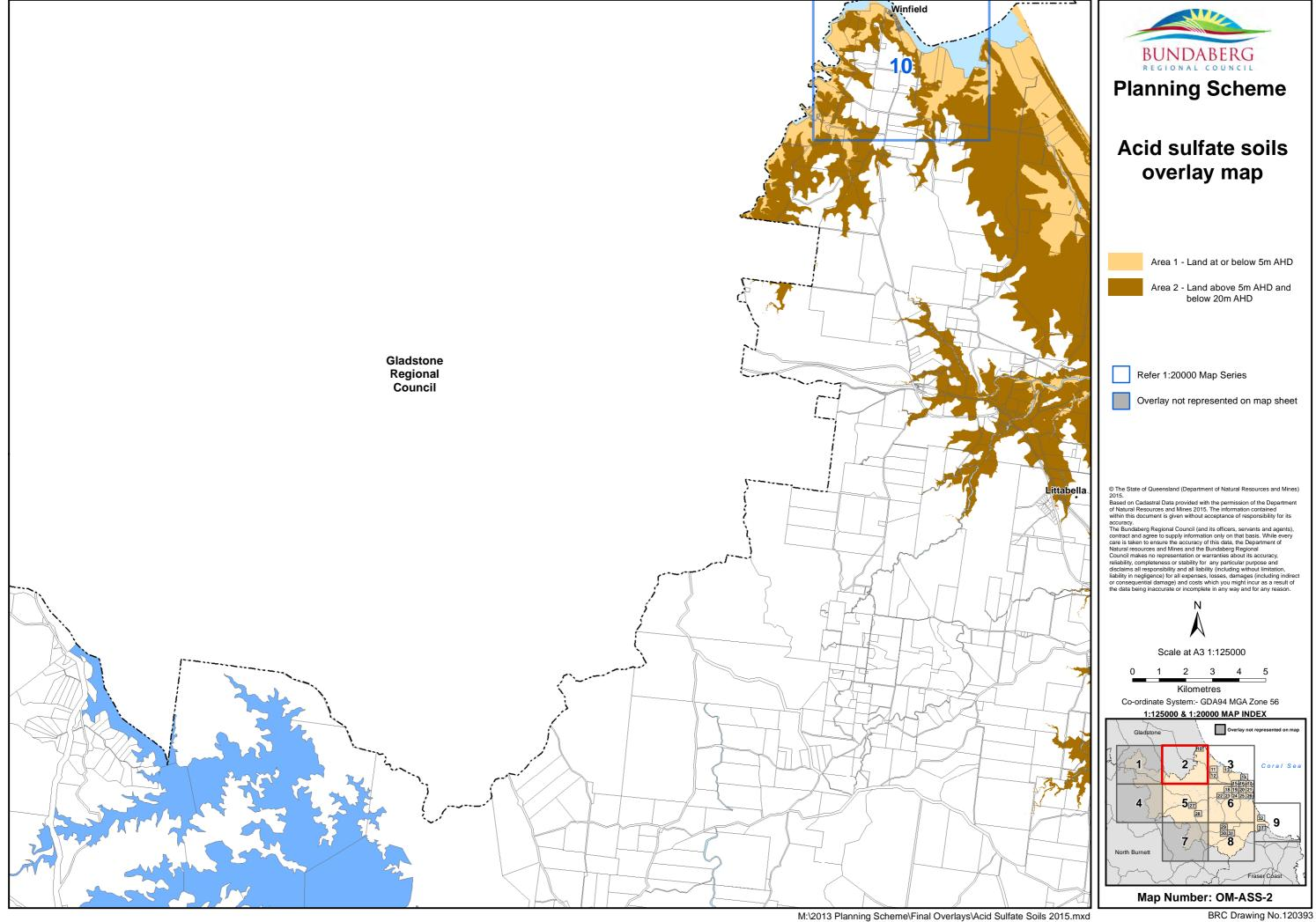




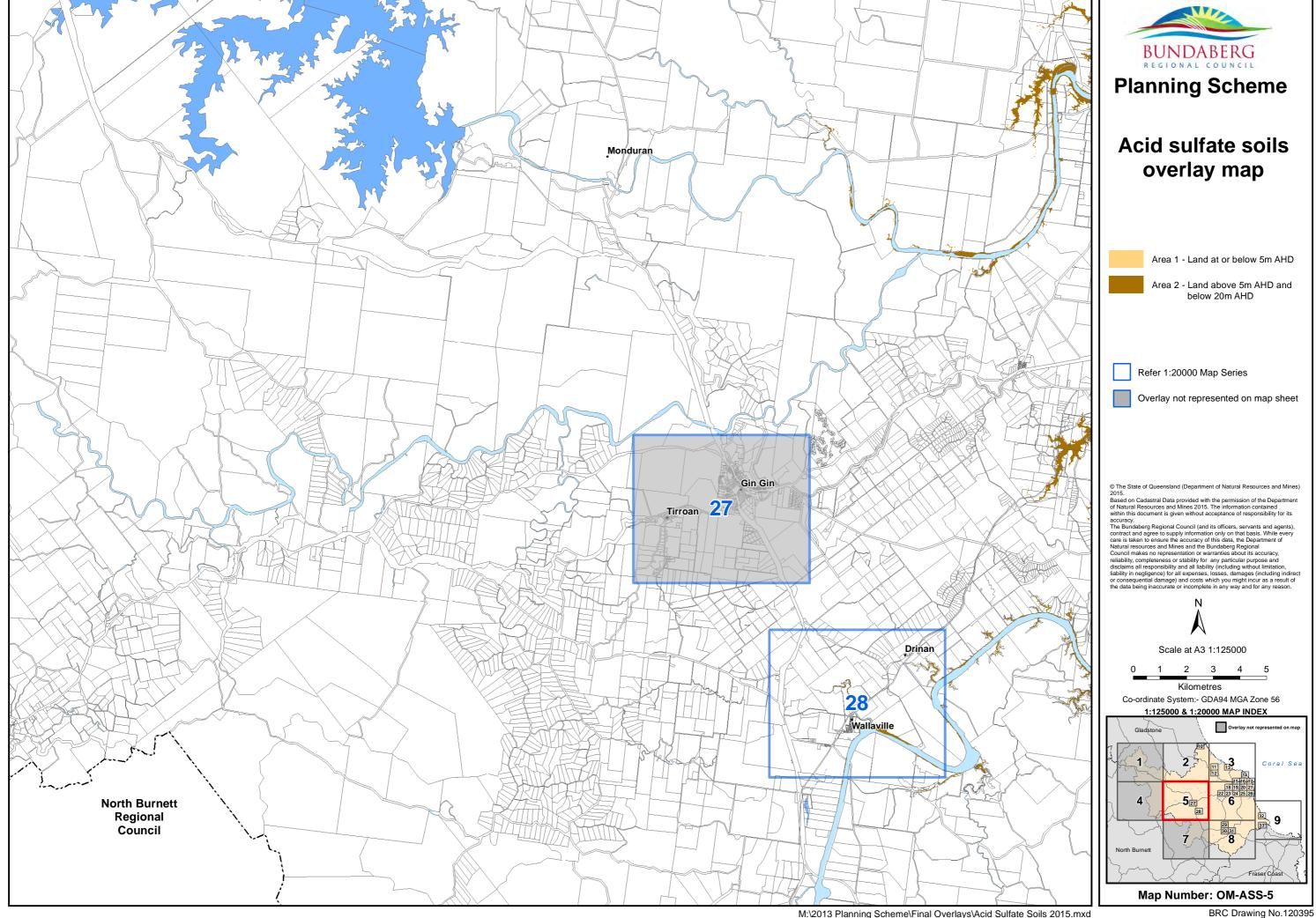


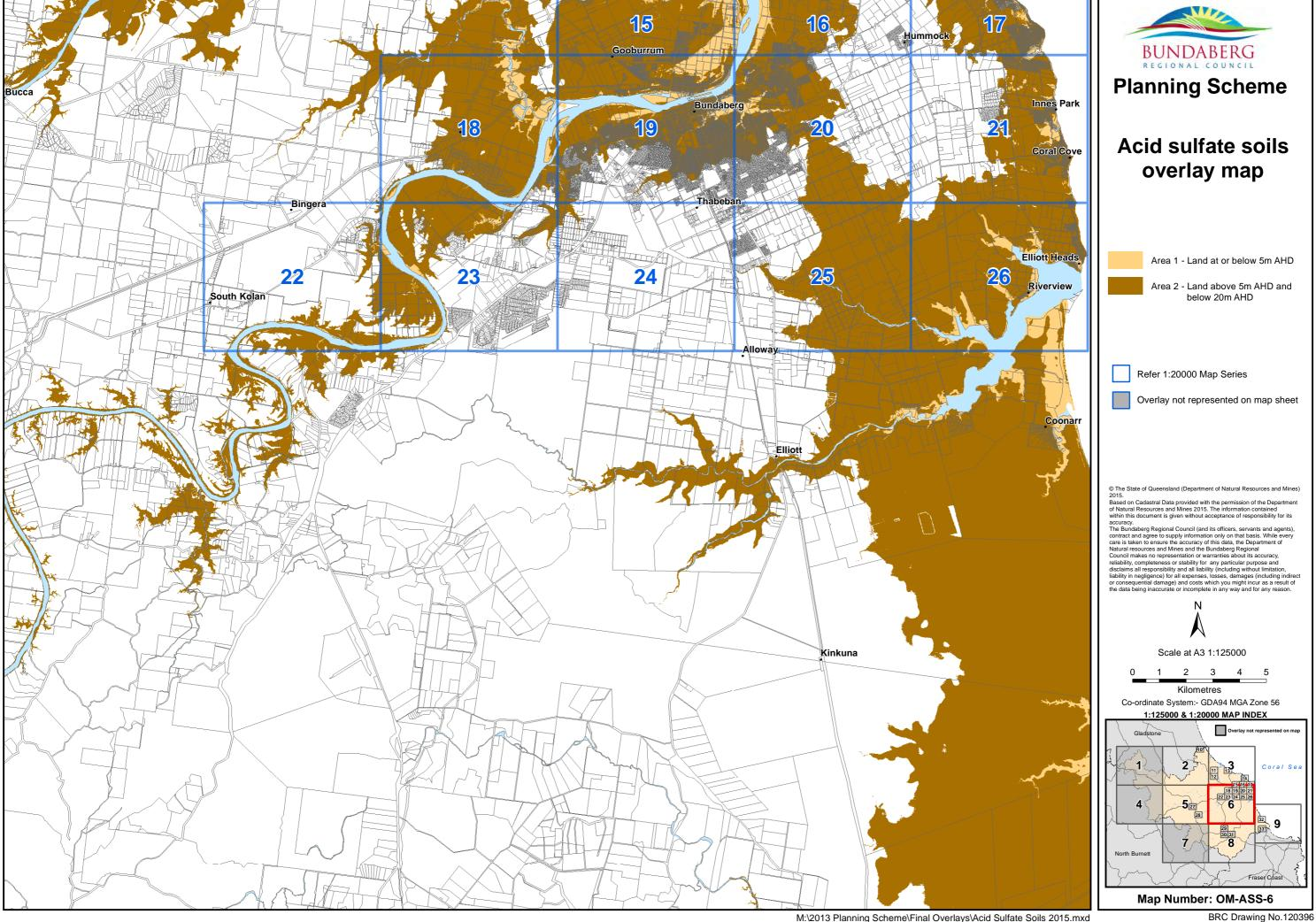
SC2.2 Overlay maps

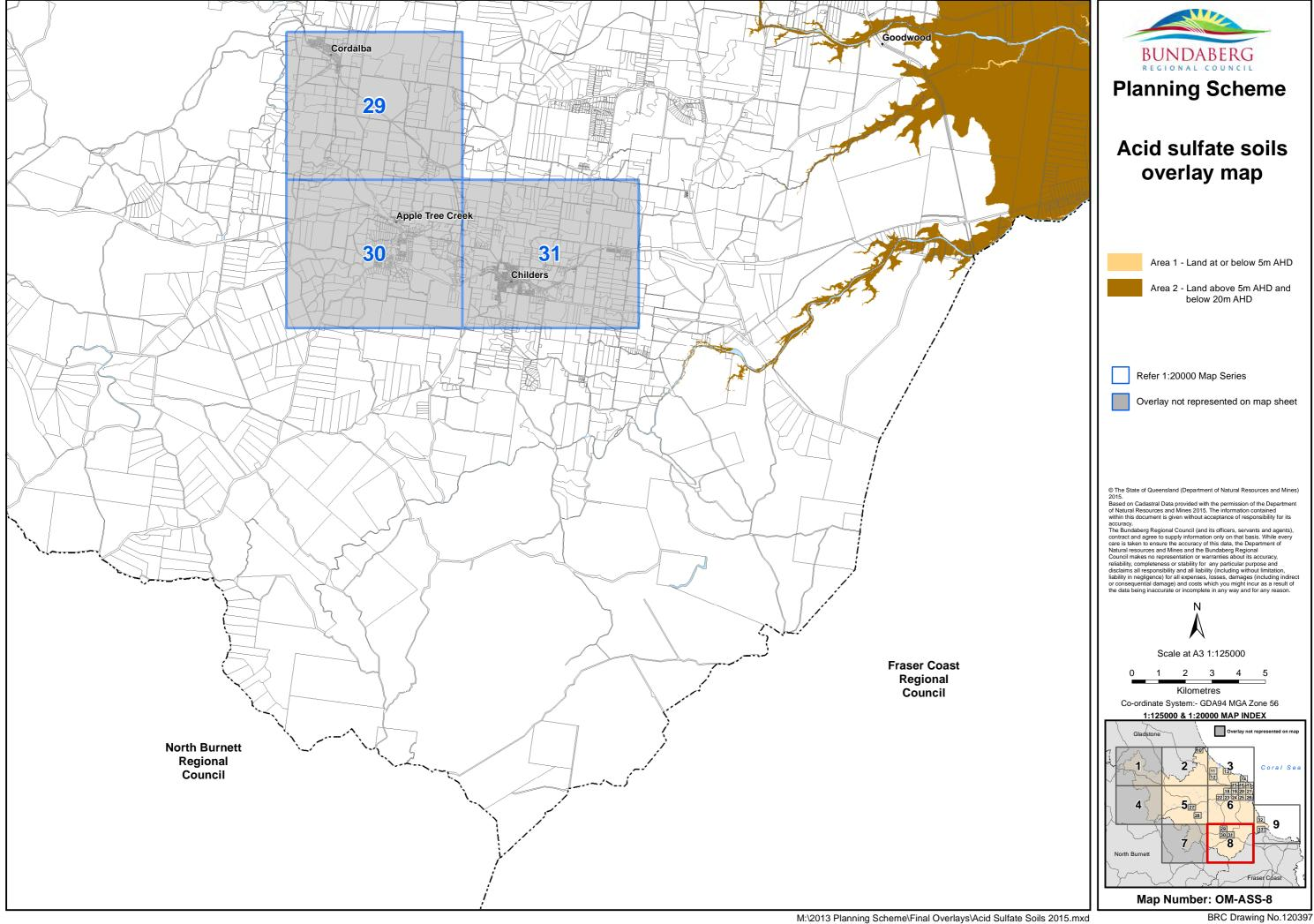
This page has been intentionally left blank

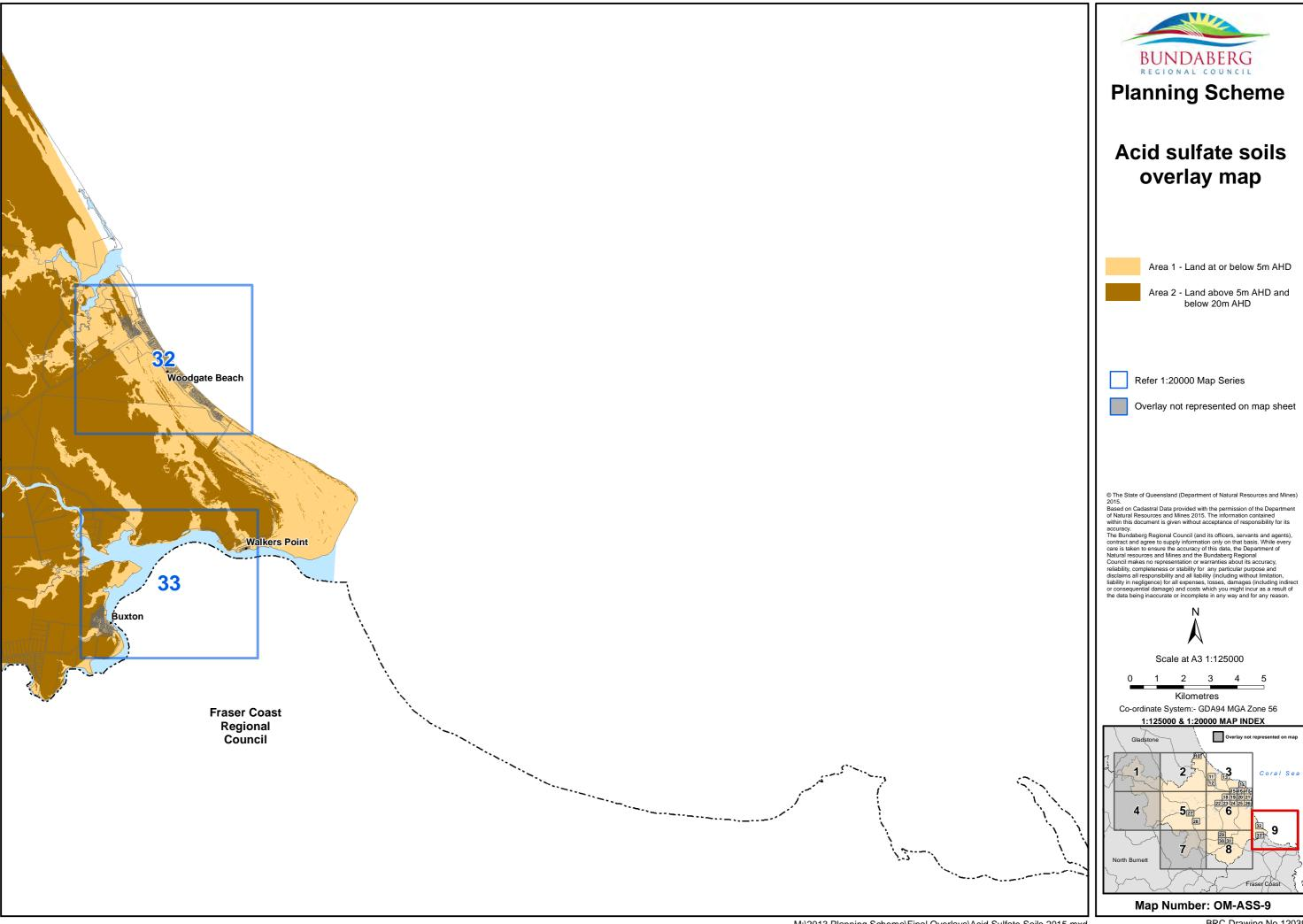


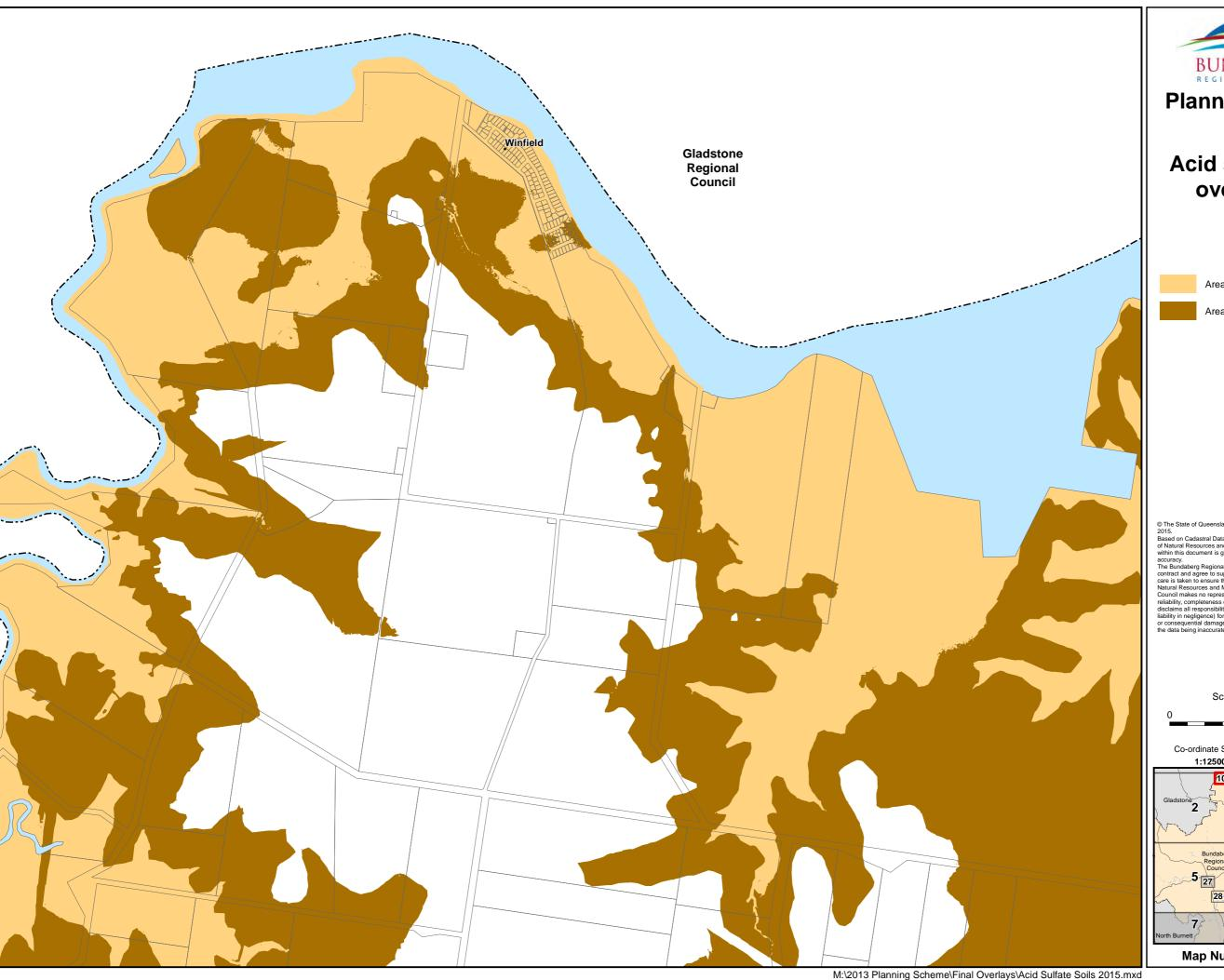














Acid sulfate soils overlay map

Area 1 - Land at or below 5m AHD

Area 2 - Land above 5m AHD and below 20m AHD

© The State of Queensland (Department of Natural Resources and Mines) 2015.

Based on Cadastral Data provided with the permission of the Department of Natural Resources and Mines 2015. The information contained within this document is given without acceptance of responsibility for its accuracy.

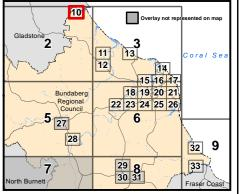
The Bundaberg Regional Council (and its officers, servants and agents), contract and agree to supply information only on that basis. While every care is taken to ensure the accuracy of this data, the Department of Natural Resources and Mines and the Bundaberg Regional Council makes no representation or warranties about its accuracy, reliability, completeness or stability for any particular purpose and disclaims all responsibility and all liability (including without limitation, liability in engligence) for all expenses, losses, damages (including indirect or consequential damage) and costs which you might incur as a result of the data being inaccurate or incomplete in any way and for any reason.

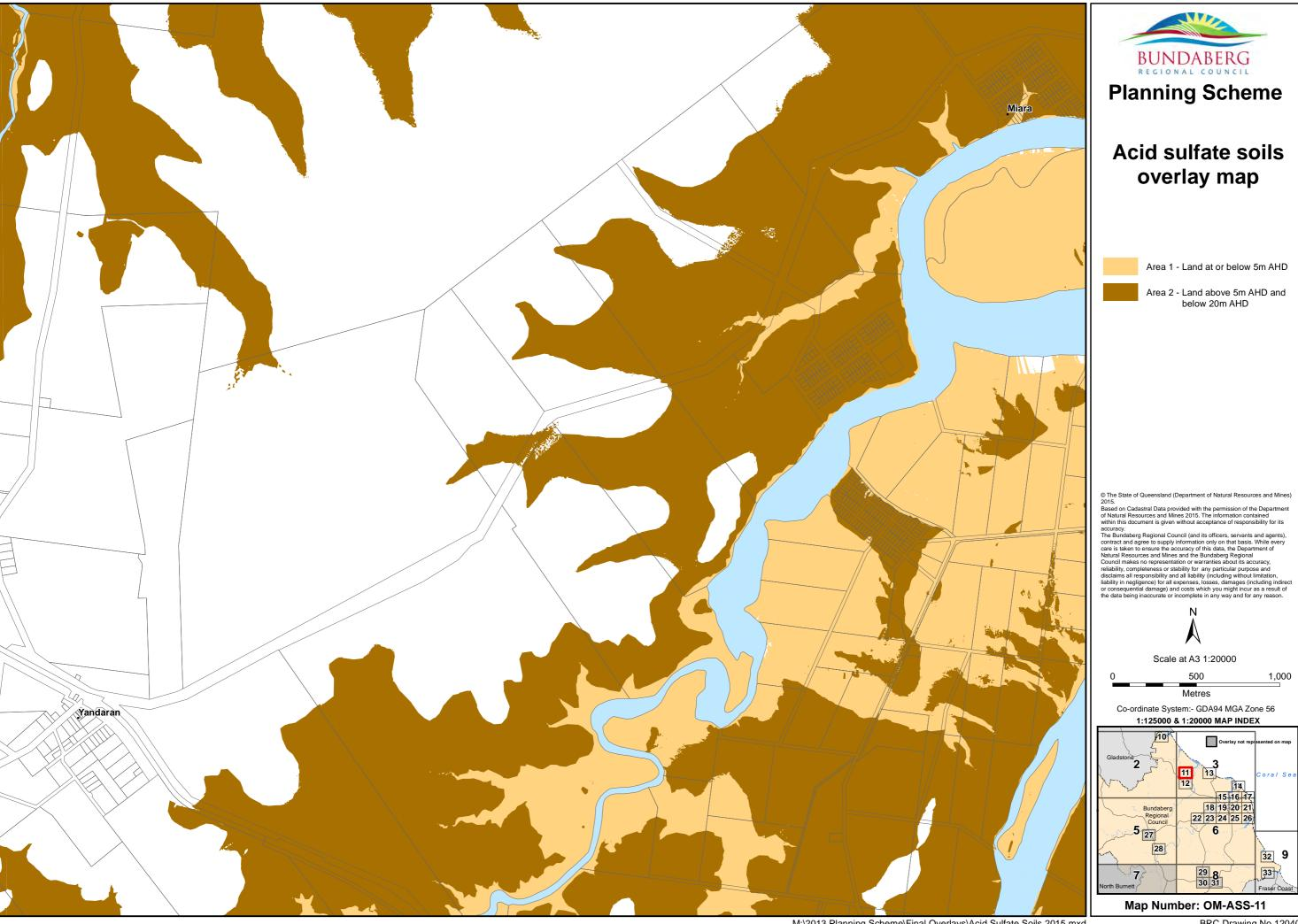


Scale at A3 1:20000

500 1,000 Metres

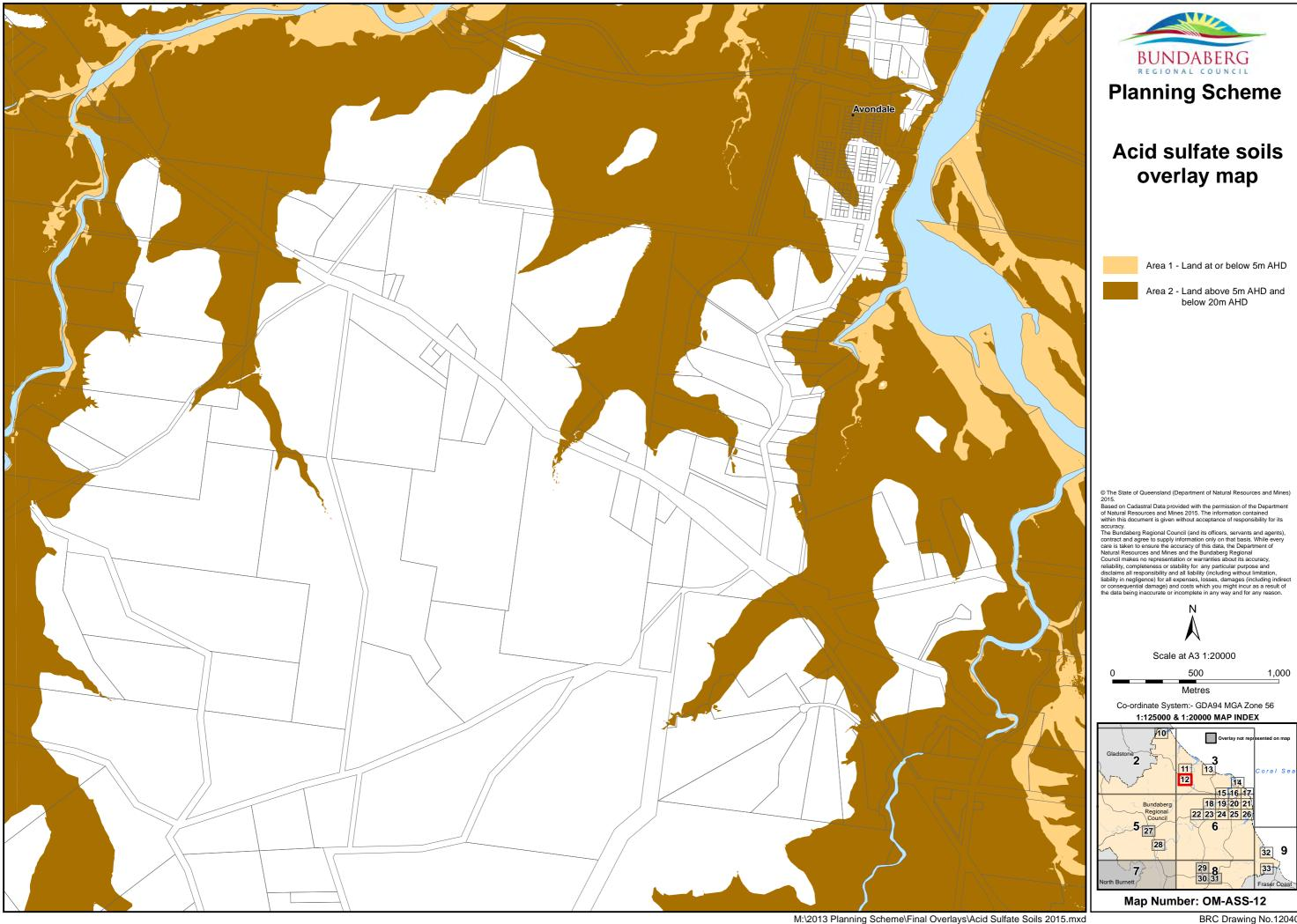
Co-ordinate System:- GDA94 MGA Zone 56 1:125000 & 1:20000 MAP INDEX





32 9 33

1,000



29 **8** 30 31

Scale at A3 1:20000

Metres

Co-ordinate System:- GDA94 MGA Zone 56 1:125000 & 1:20000 MAP INDEX

11 12

15 16 17 18 19 20 21 22 23 24 25 26

1,000

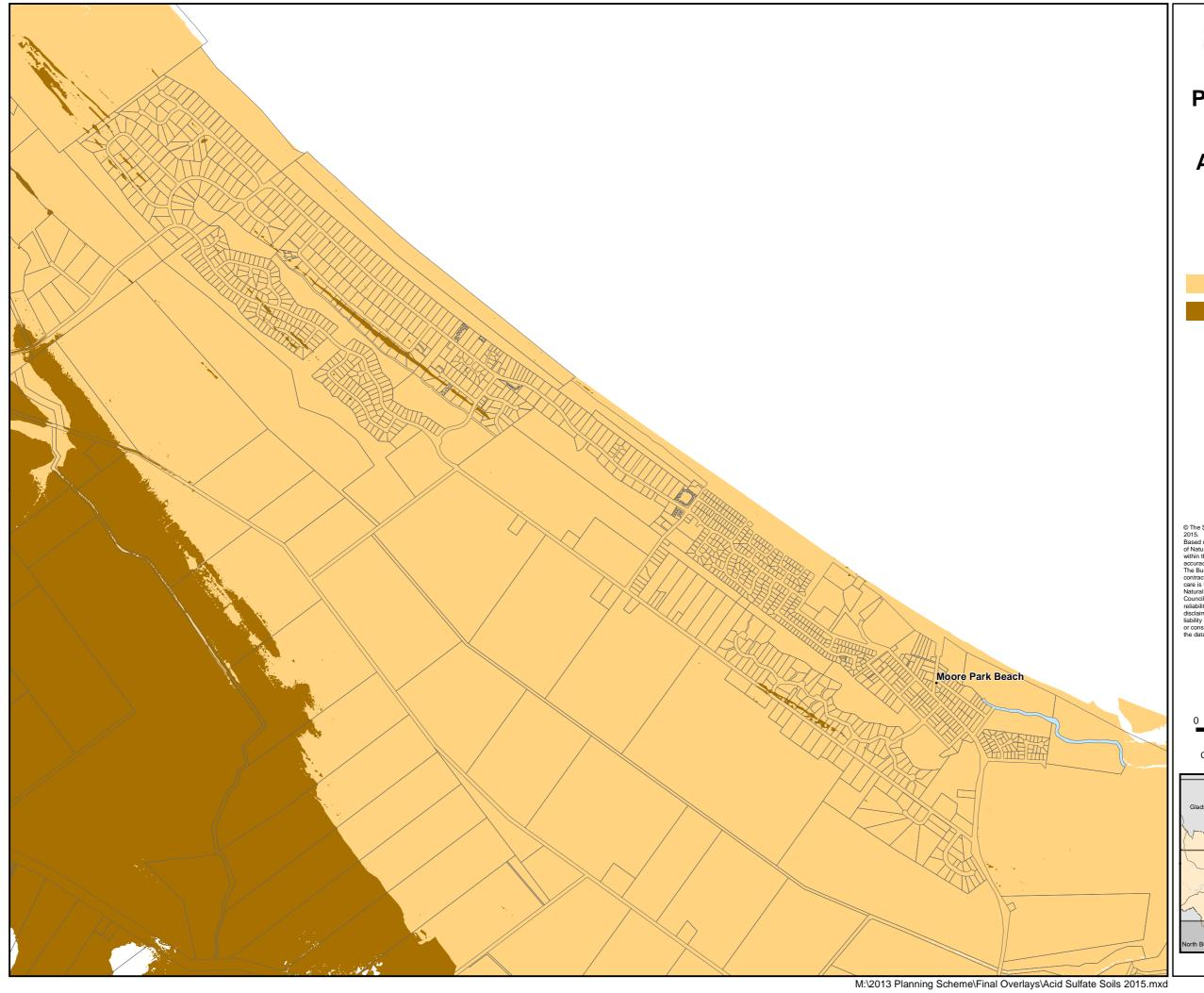
32 9 33 Fraser Co

BUNDABERG REGIONAL COUNCIL

overlay map

Area 1 - Land at or below 5m AHD

Area 2 - Land above 5m AHD and below 20m AHD





Acid sulfate soils overlay map



Area 1 - Land at or below 5m AHD



Area 2 - Land above 5m AHD and below 20m AHD


© The State of Queensland (Department of Natural Resources and Mines) 2015.

Based on Cadastral Data provided with the permission of the Department of Natural Resources and Mines 2015. The information contained within this document is given without acceptance of responsibility for its accuracy.

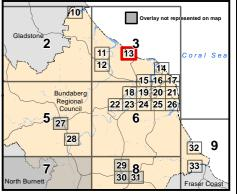
The Bundaberg Regional Council (and its officers, servants and agents), contract and agree to supply information only on that basis. While every care is taken to ensure the accuracy of this data, the Department of Natural Resources and Mines and the Bundaberg Regional Council makes no representation or warranties about its accuracy, reliability, completeness or stability for any particular purpose and disclaims all responsibility and all liability (including without limitation, liability in engligence) for all expenses, losses, damages (including indirect or consequential damage) and costs which you might incur as a result of the data being inaccurate or incomplete in any way and for any reason.

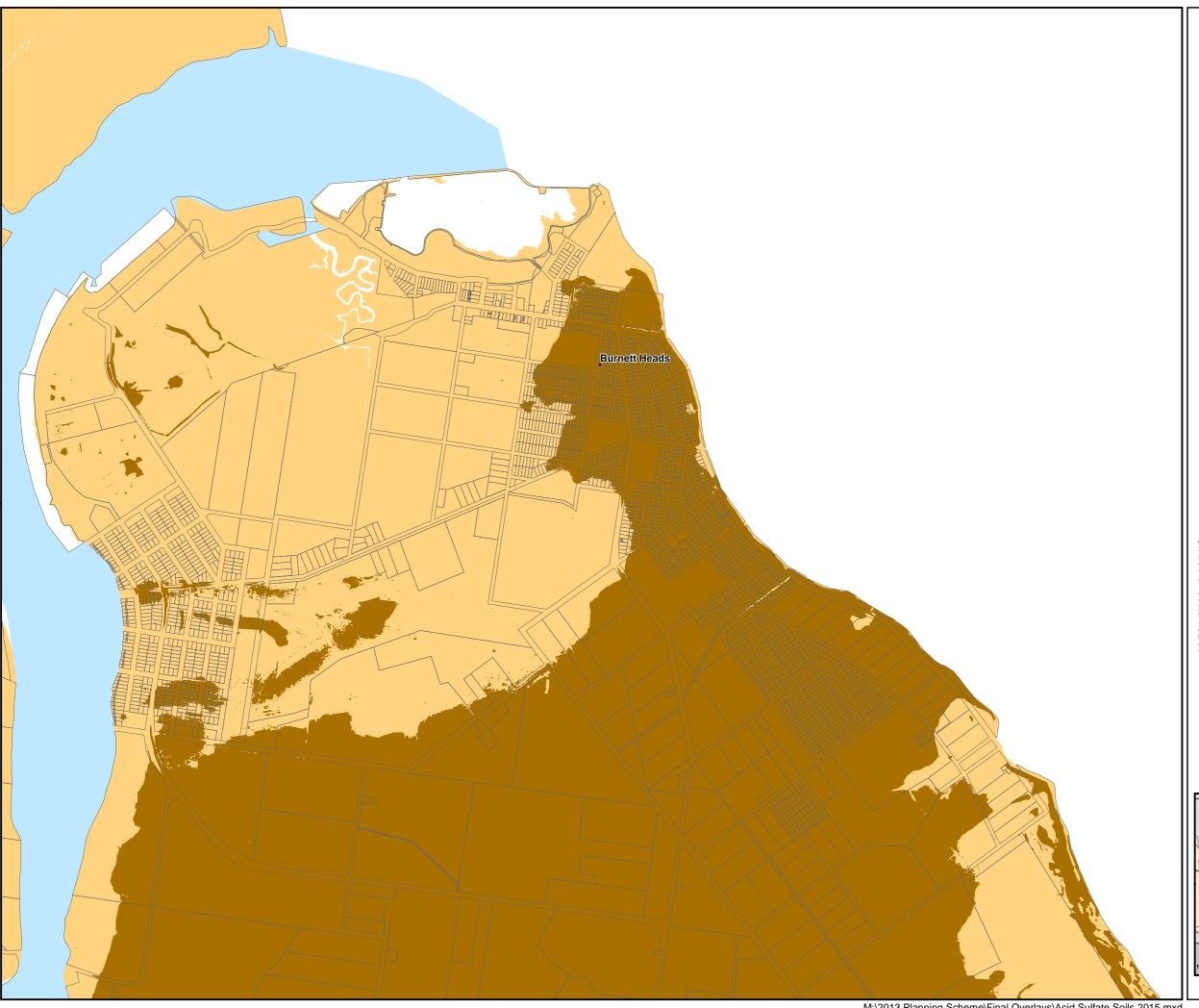


Scale at A3 1:20000



Co-ordinate System:- GDA94 MGA Zone 56 1:125000 & 1:20000 MAP INDEX







Acid sulfate soils overlay map

Area 1 - Land at or below 5m AHD



Area 2 - Land above 5m AHD and below 20m AHD

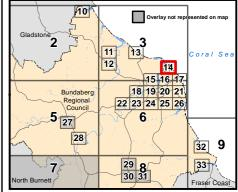
within this document is given without acceptance of responsibility for its accuracy.
The Bundaberg Regional Council (and its officers, servants and agents), contract and agree to supply information only on that basis. While every care is taken to ensure the accuracy of this data, the Department of Natural Resources and Mines and the Bundaberg Regional Council makes no representation or warranties about its accuracy, reliability, completeness or stability for any particular purpose and disclaims all responsibility and all liability (including without limitation, liability in negligence) for all expenses, losses, damages (including indirect or consequential damage) and costs which you might incur as a result of the data being inaccurate or incomplete in any way and for any reason.

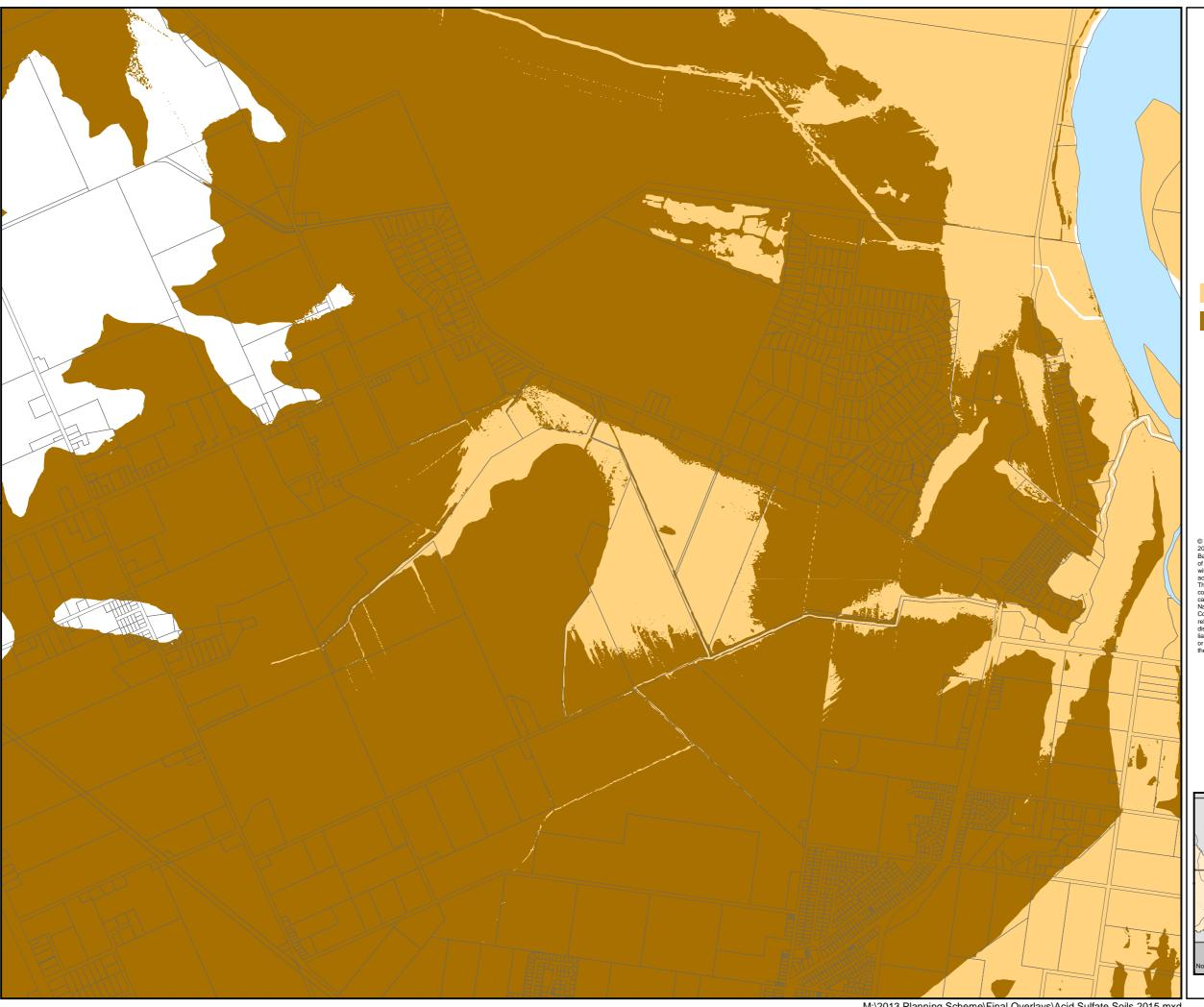


Scale at A3 1:20000

1,000 Metres

Co-ordinate System:- GDA94 MGA Zone 56 1:125000 & 1:20000 MAP INDEX







Acid sulfate soils overlay map

Area 1 - Land at or below 5m AHD

Area 2 - Land above 5m AHD and below 20m AHD

© The State of Queensland (Department of Natural Resources and Mines) 2015.

Based on Cadastral Data provided with the permission of the Department of Natural Resources and Mines 2015. The information contained within this document is given without acceptance of responsibility for its accuracy.

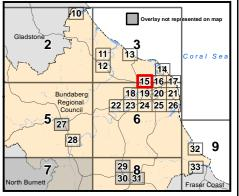
The Bundaberg Regional Council (and its officers, servants and agents), contract and agree to supply information only on that basis. While every care is taken to ensure the accuracy of this data, the Department of Natural Resources and Mines and the Bundaberg Regional Council makes no representation or warranties about its accuracy, reliability, completeness or stability for any particular purpose and disclaims all responsibility and all liability (including without limitation, liability in engligence) for all expenses, losses, damages (including indirect or consequential damage) and costs which you might incur as a result of the data being inaccurate or incomplete in any way and for any reason.

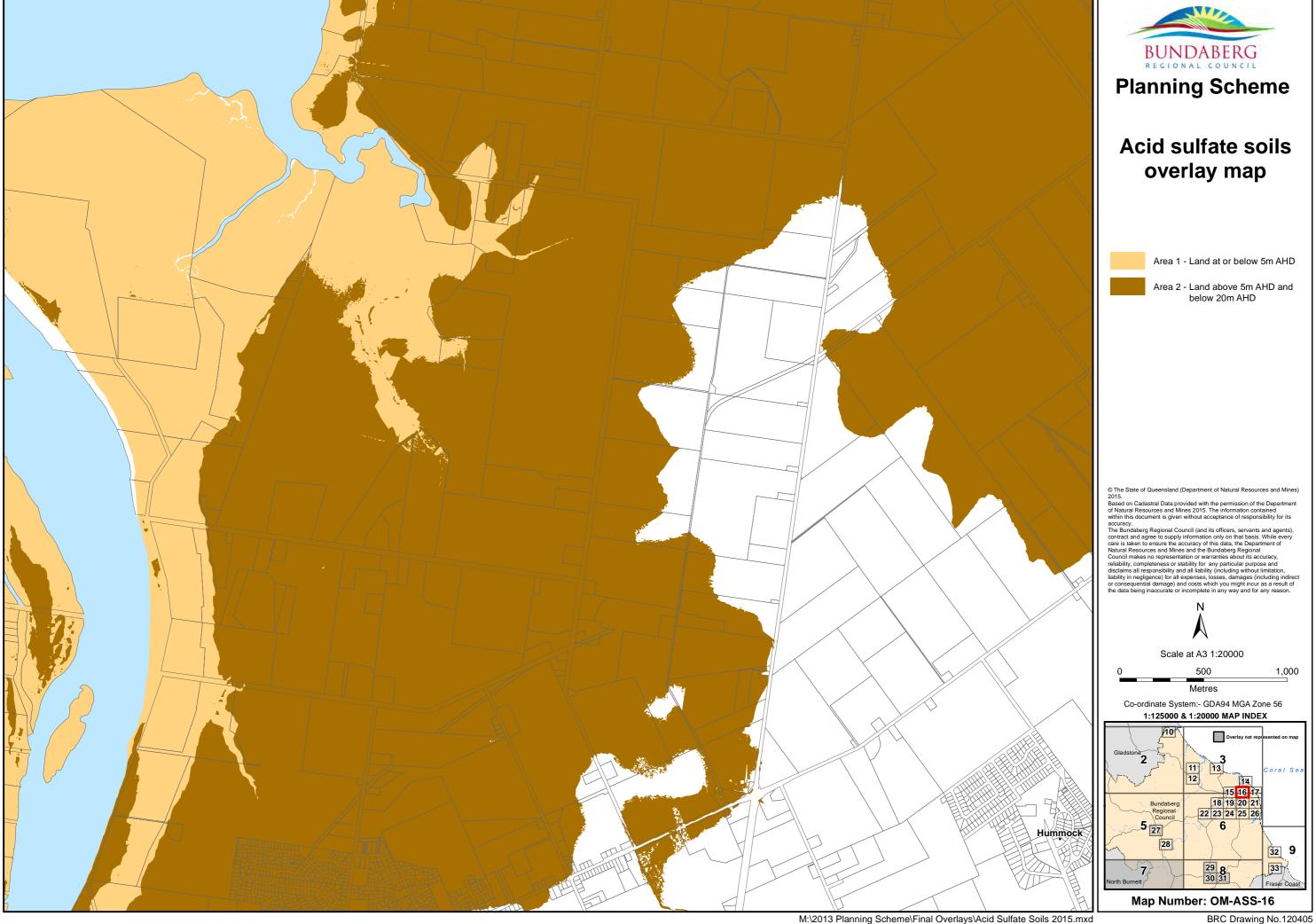


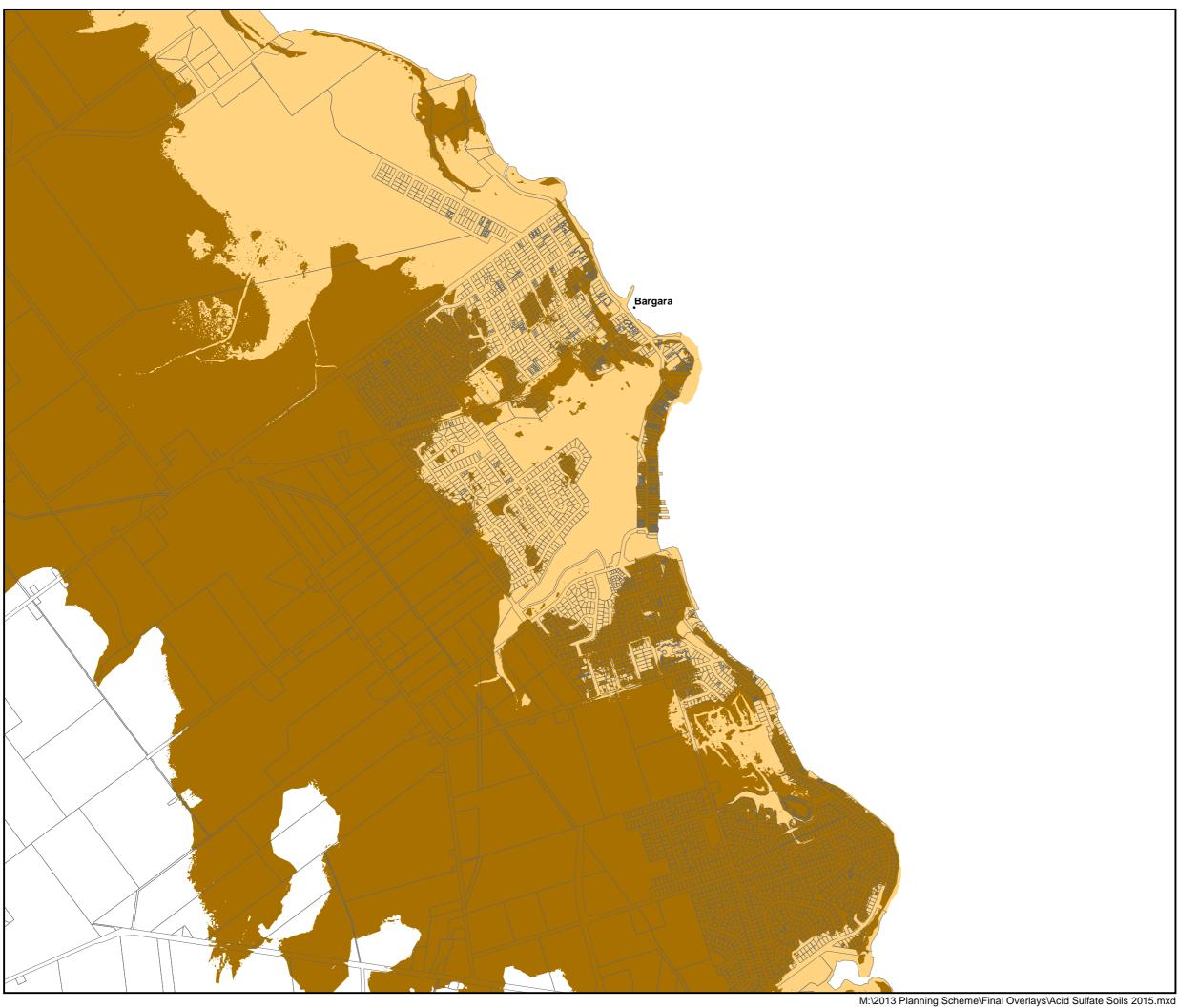
Scale at A3 1:20000

1,000 Metres

Co-ordinate System:- GDA94 MGA Zone 56 1:125000 & 1:20000 MAP INDEX









Acid sulfate soils overlay map

Area 1 - Land at or below 5m AHD



Area 2 - Land above 5m AHD and below 20m AHD

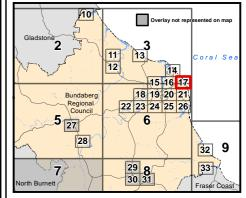
within this document is given without acceptance of responsibility for its accuracy.
The Bundaberg Regional Council (and its officers, servants and agents), contract and agree to supply information only on that basis. While every care is taken to ensure the accuracy of this data, the Department of Natural Resources and Mines and the Bundaberg Regional Council makes no representation or warranties about its accuracy, reliability, completeness or stability for any particular purpose and disclaims all responsibility and all liability (including without limitation, liability in negligence) for all expenses, losses, damages (including indirect or consequential damage) and costs which you might incur as a result of the data being inaccurate or incomplete in any way and for any reason.



Scale at A3 1:20000



Co-ordinate System:- GDA94 MGA Zone 56 1:125000 & 1:20000 MAP INDEX







Acid sulfate soils overlay map

Area 1 - Land at or below 5m AHD

Area 2 - Land above 5m AHD and below 20m AHD

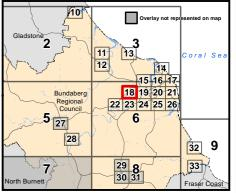
within this document is given without acceptance of responsibility for its accuracy.
The Bundaberg Regional Council (and its officers, servants and agents), contract and agree to supply information only on that basis. While every care is taken to ensure the accuracy of this data, the Department of Natural Resources and Mines and the Bundaberg Regional Council makes no representation or warranties about its accuracy, reliability, completeness or stability for any particular purpose and disclaims all responsibility and all liability (including without limitation, liability in negligence) for all expenses, losses, damages (including indirect or consequential damage) and costs which you might incur as a result of the data being inaccurate or incomplete in any way and for any reason.



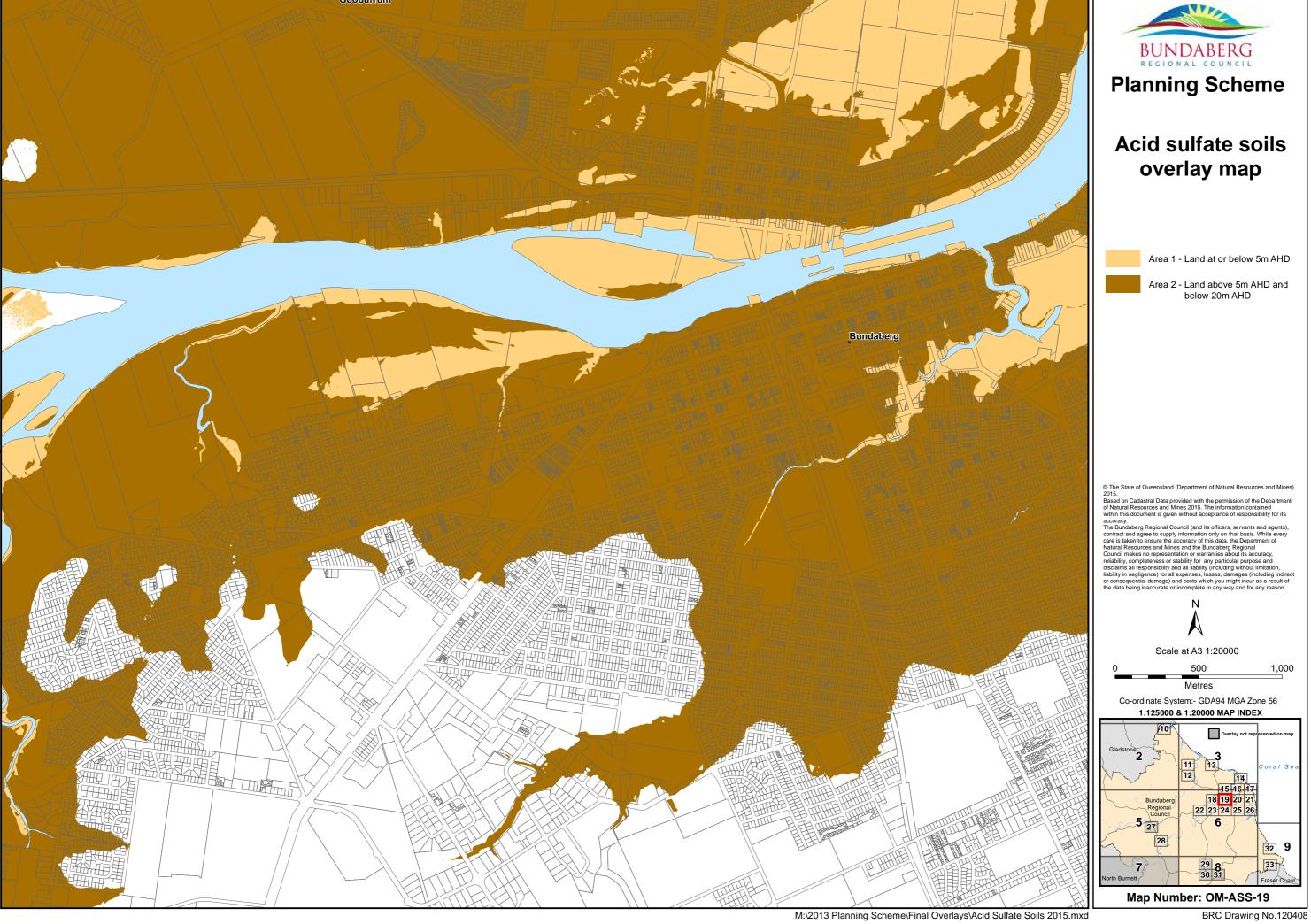
Scale at A3 1:20000

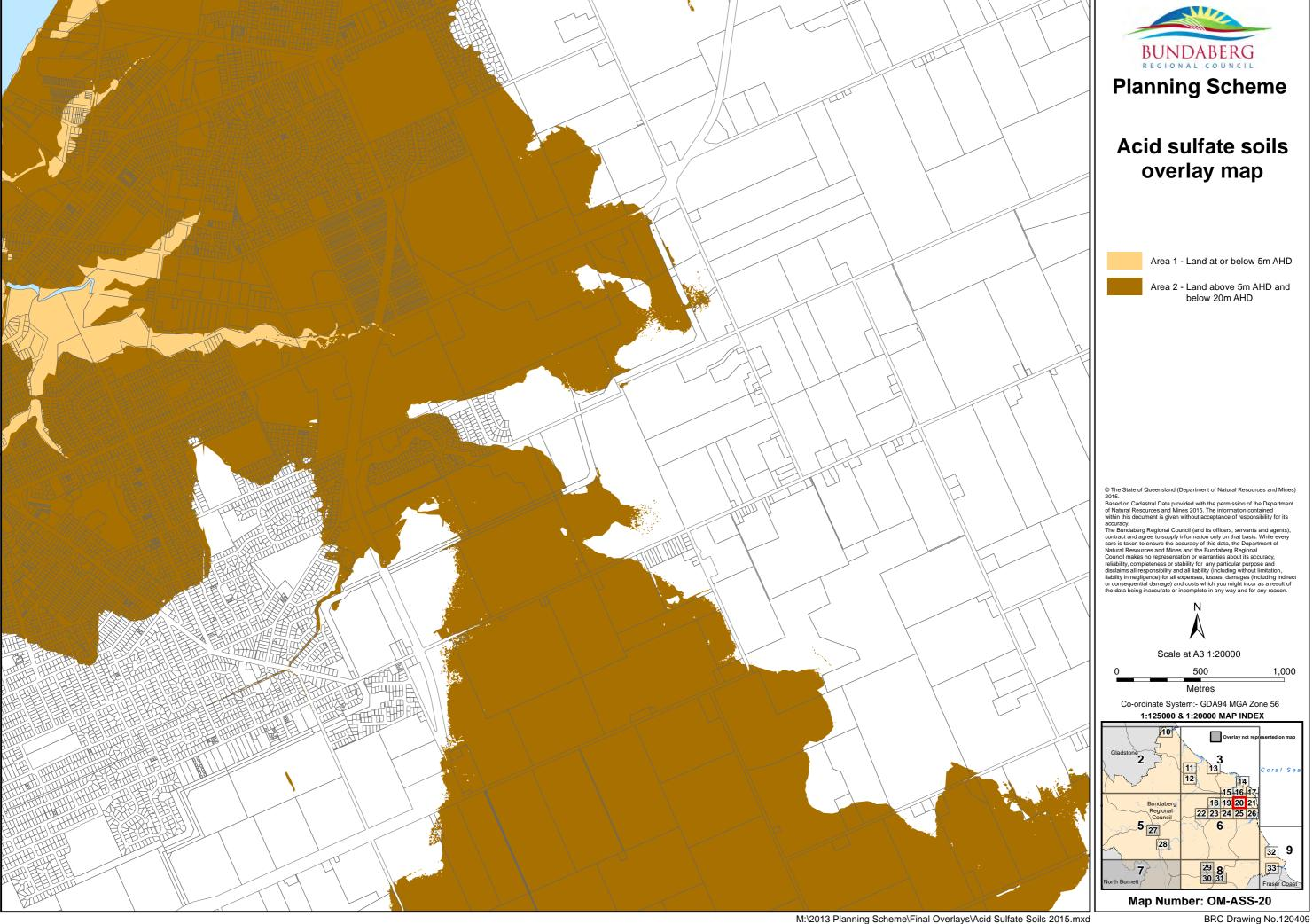
1,000 Metres

Co-ordinate System:- GDA94 MGA Zone 56 1:125000 & 1:20000 MAP INDEX



BRC Drawing No.120407









Acid sulfate soils overlay map

Area 1 - Land at or below 5m AHD

Area 2 - Land above 5m AHD and below 20m AHD

© The State of Queensland (Department of Natural Resources and Mines) 2015.

Based on Cadastral Data provided with the permission of the Department of Natural Resources and Mines 2015. The information contained within this document is given without acceptance of responsibility for its accuracy.

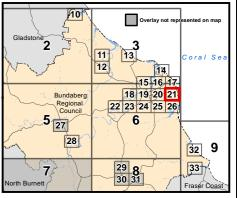
The Bundaberg Regional Council (and its officers, servants and agents), contract and agree to supply information only on that basis. While every care is taken to ensure the accuracy of this data, the Department of Natural Resources and Mines and the Bundaberg Regional Council makes no representation or warranties about its accuracy, reliability, completeness or stability for any particular purpose and disclaims all responsibility and all liability (including without limitation, liability in negligence) for all expenses, losses, damages (including indirect or consequential damage) and costs which you might incur as a result of the data being inaccurate or incomplete in any way and for any reason.

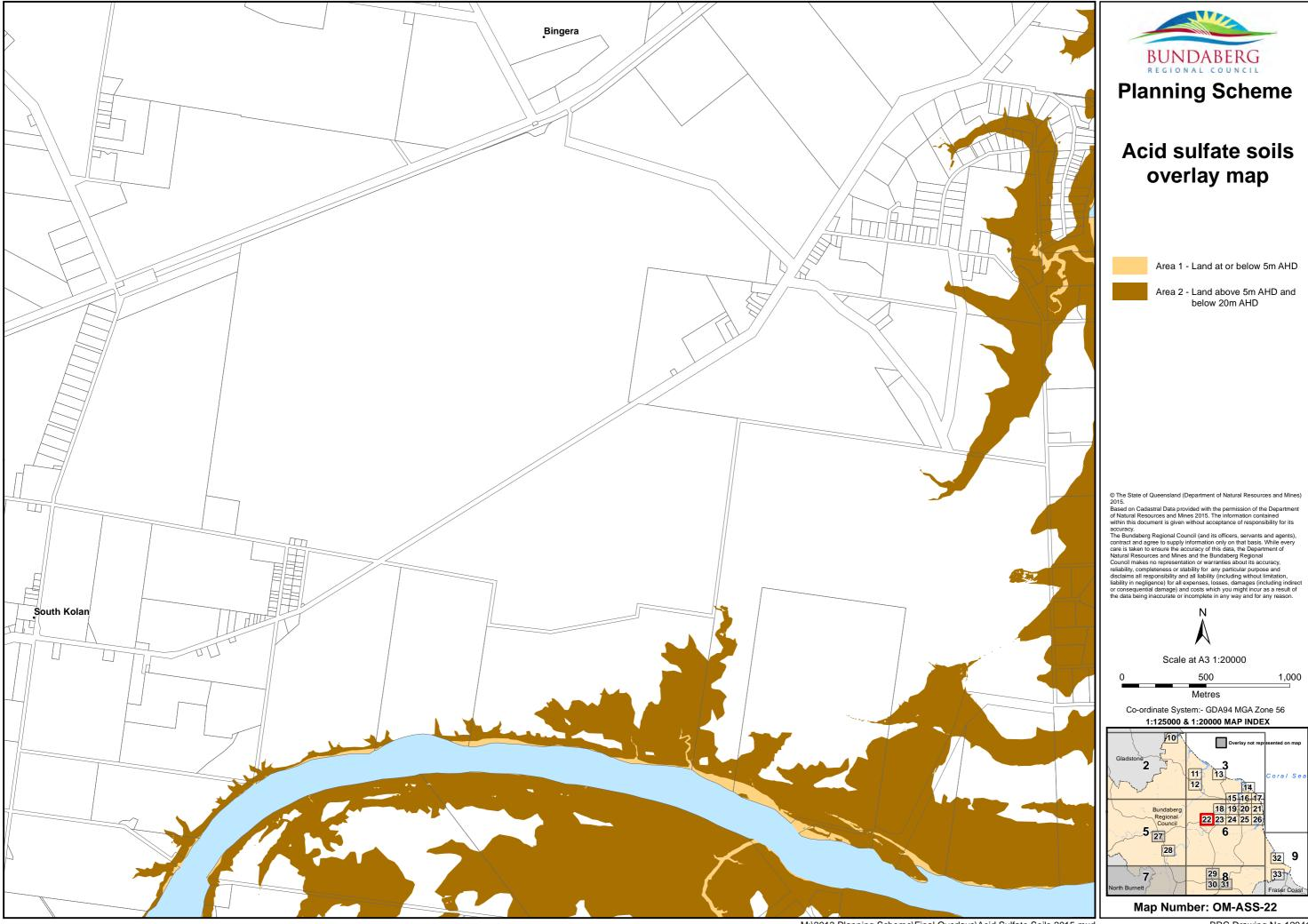


Scale at A3 1:20000

1,000 Metres

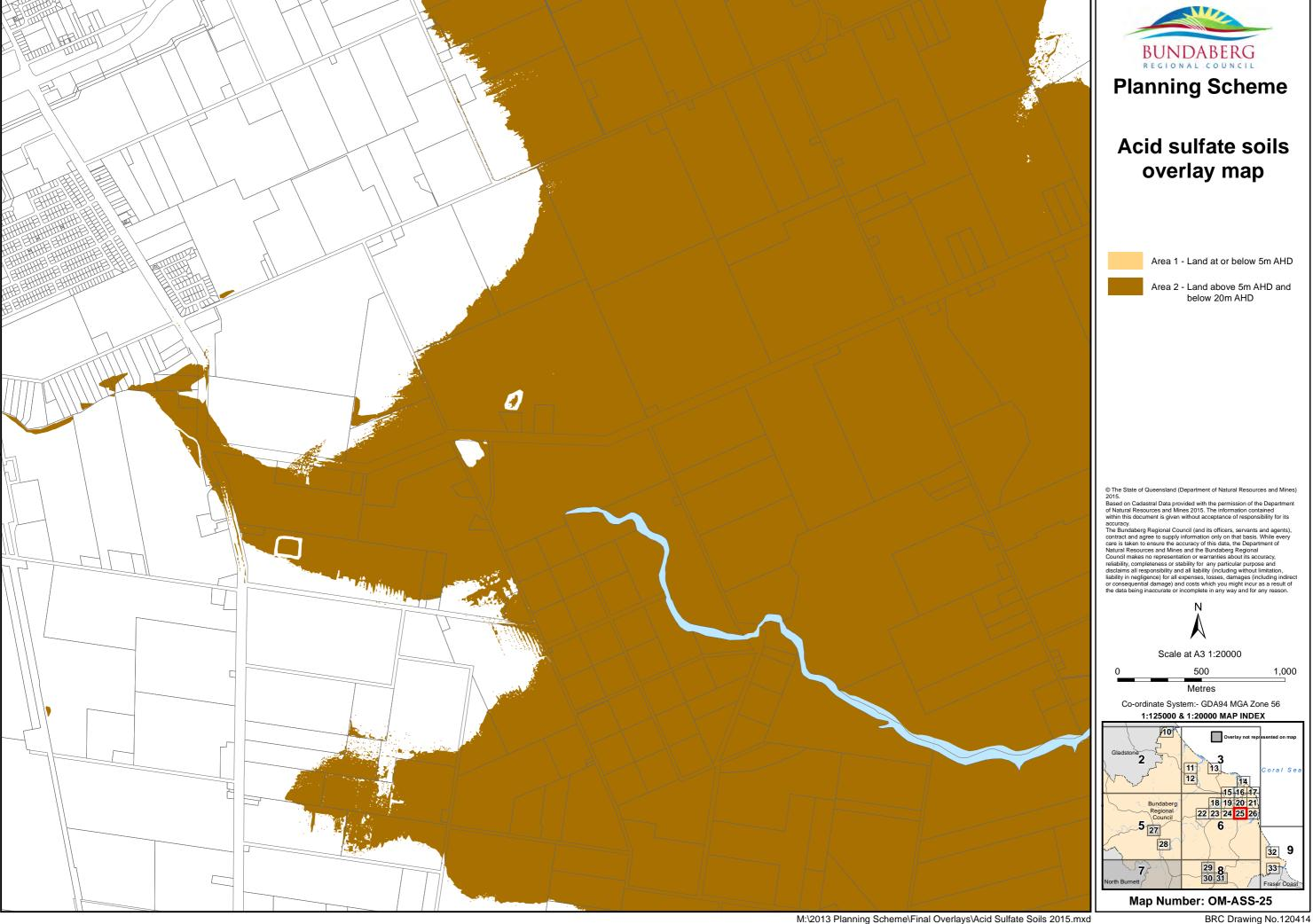
Co-ordinate System:- GDA94 MGA Zone 56 1:125000 & 1:20000 MAP INDEX















Acid sulfate soils overlay map

Area 1 - Land at or below 5m AHD

Area 2 - Land above 5m AHD and below 20m AHD

The State of Queensland (Department of Natural Resources and Mines) 115.

Based on Cadastral Data provided with the permission of the Department of Natural Resources and Mines 2015. The information contained within this document is given without acceptance of responsibility for its

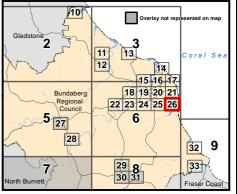
contract and agree to supply information only on that basis. While every care is taken to ensure the accuracy of this data, the Department of Natural Resources and Mines and the Bundaberg Regional Council makes no representation or warranties about its accuracy, reliability, completeness or stability for any particular purpose and disclaims all responsibility and all liability (including without limitation, liability in negligence) for all expenses, losses, damages (including indirec or consequential damage) and costs which you might incur as a result of the data being inaccurate or incomplete in any way and for any reason.

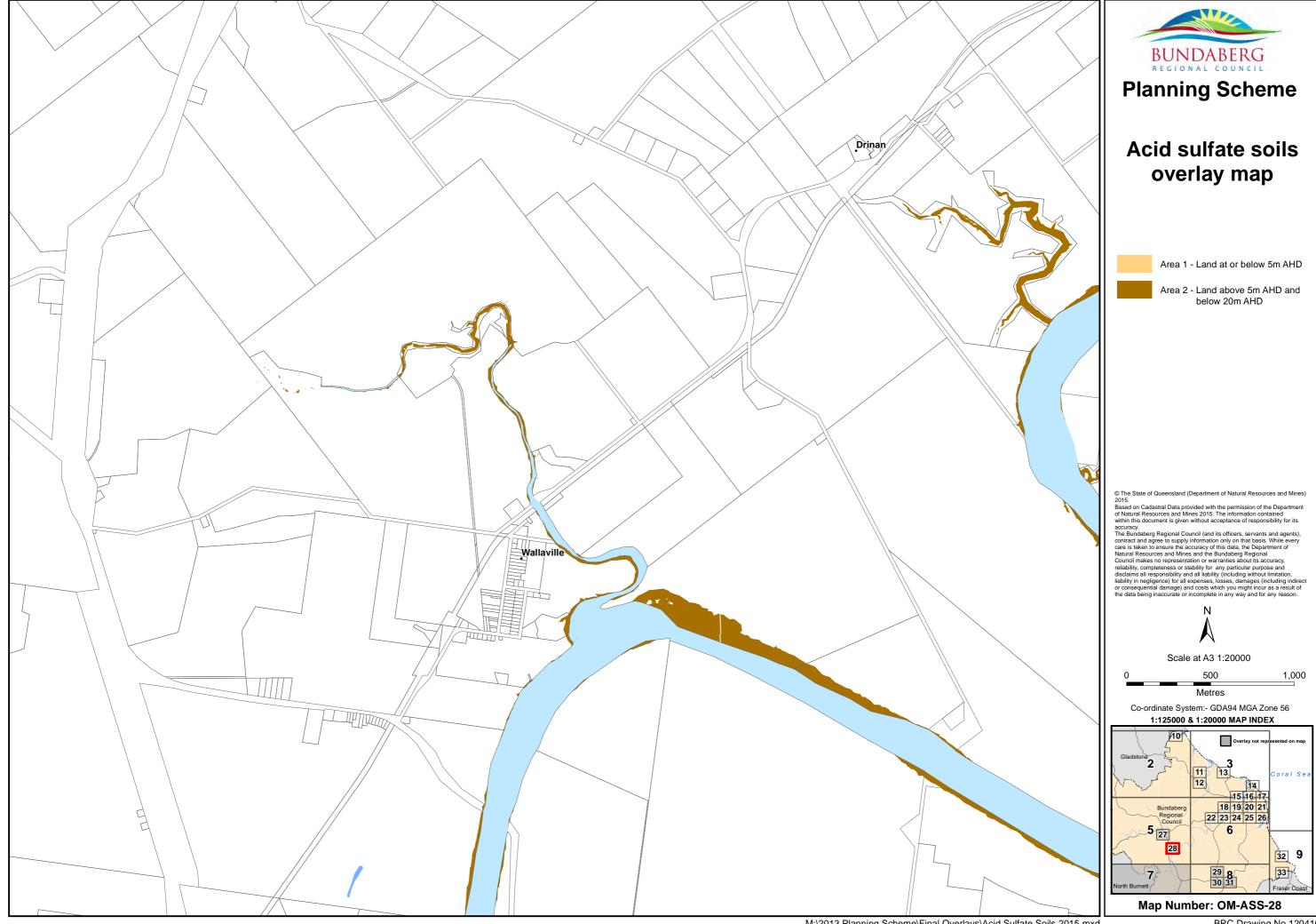


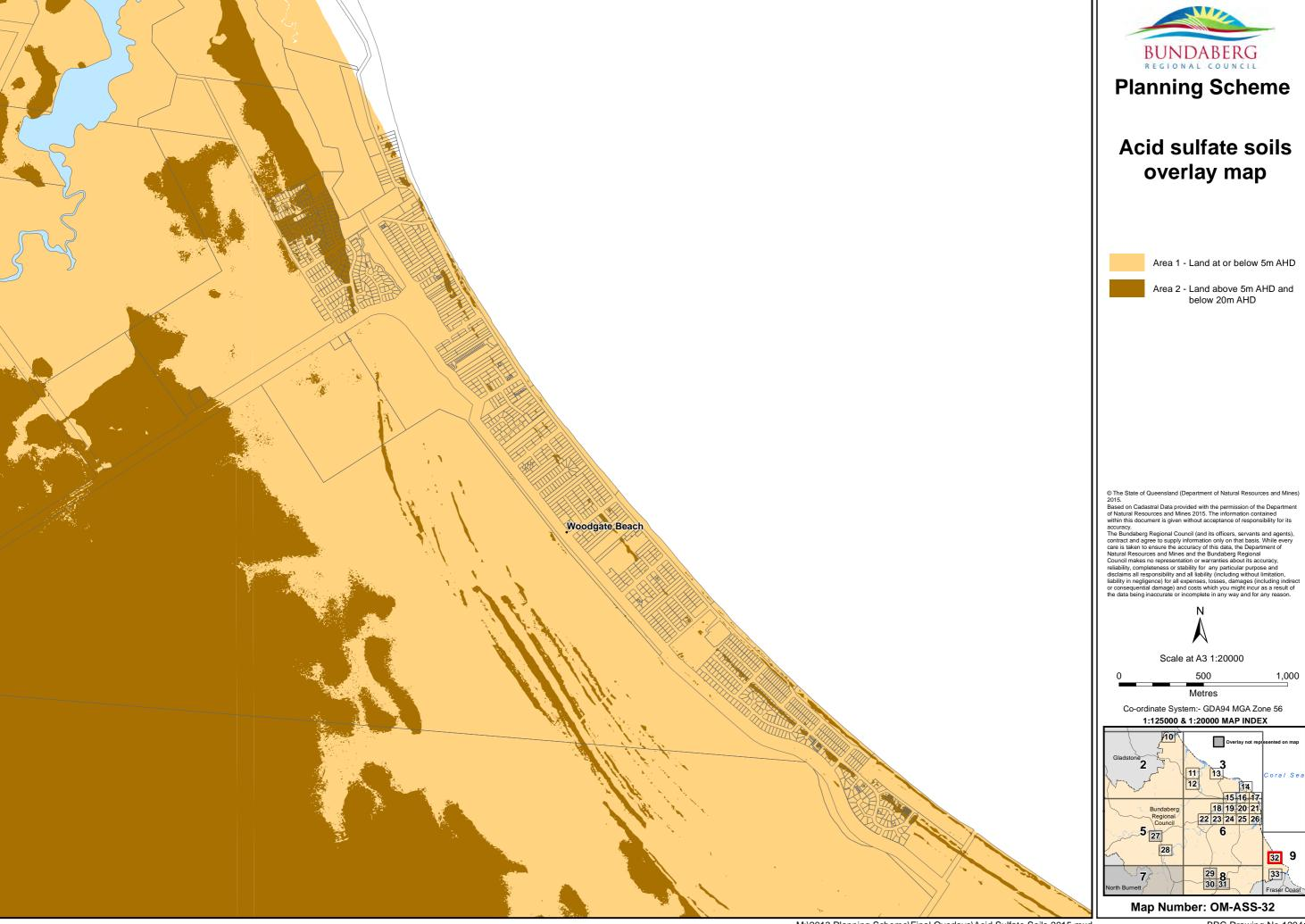
Scale at A3 1:20000

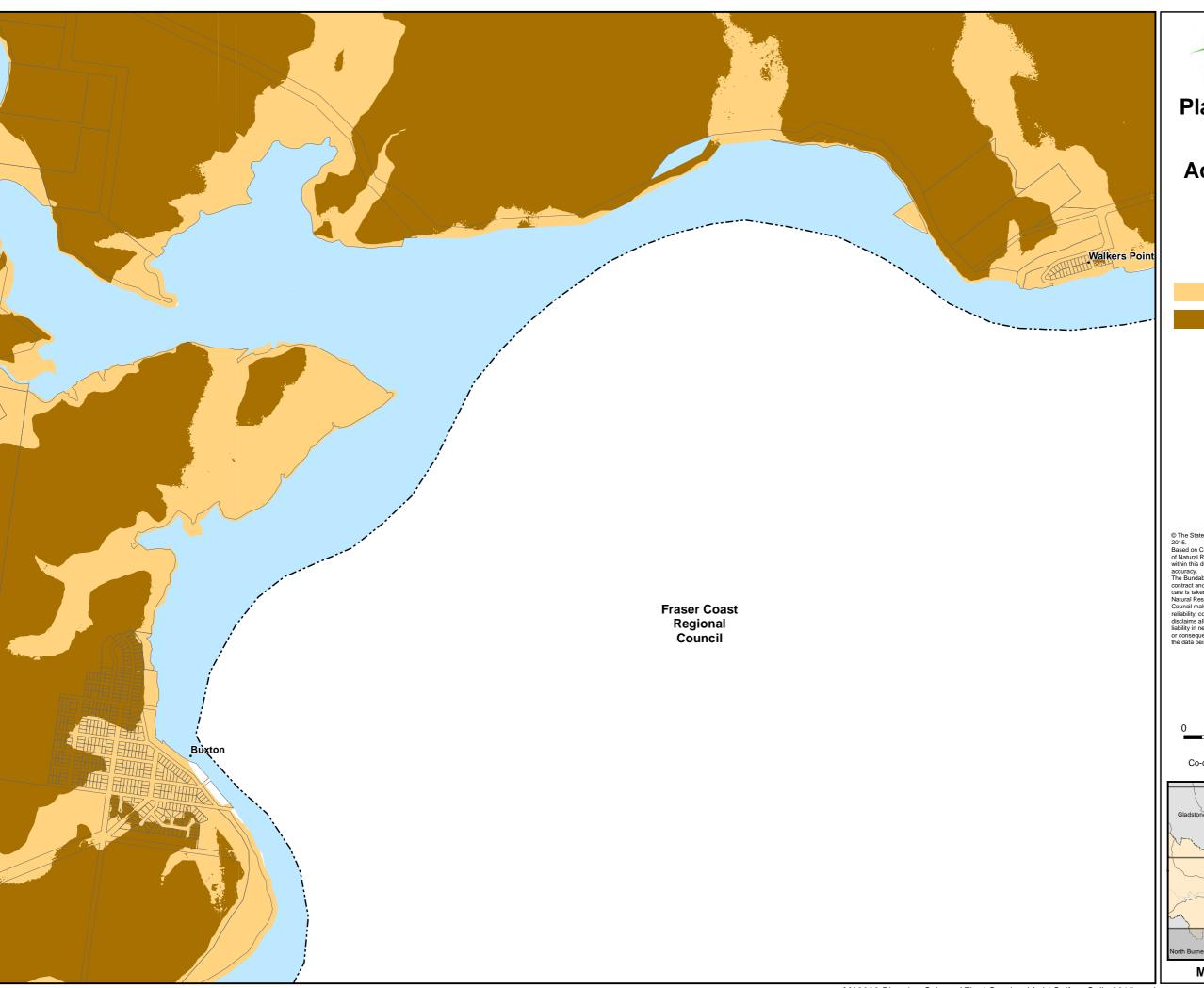
500 1,000 Metres

Co-ordinate System:- GDA94 MGA Zone 56 1:125000 & 1:20000 MAP INDEX











Acid sulfate soils overlay map

Area 1 - Land at or below 5m AHD

Area 2 - Land above 5m AHD and below 20m AHD

© The State of Queensland (Department of Natural Resources and Mines) 2015.

Based on Cadastral Data provided with the permission of the Department of Natural Resources and Mines 2015. The information contained within this document is given without acceptance of responsibility for its accuracy.

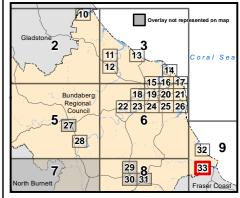
The Bundaberg Regional Council (and its officers, servants and agents), contract and agree to supply information only on that basis. While every care is taken to ensure the accuracy of this data, the Department of Natural Resources and Mines and the Bundaberg Regional Council makes no representation or warranties about its accuracy, reliability, completeness or stability for any particular purpose and disclaims all responsibility and all liability (including without limitation, liability in engligence) for all expenses, losses, damages (including indirect or consequential damage) and costs which you might incur as a result of the data being inaccurate or incomplete in any way and for any reason.

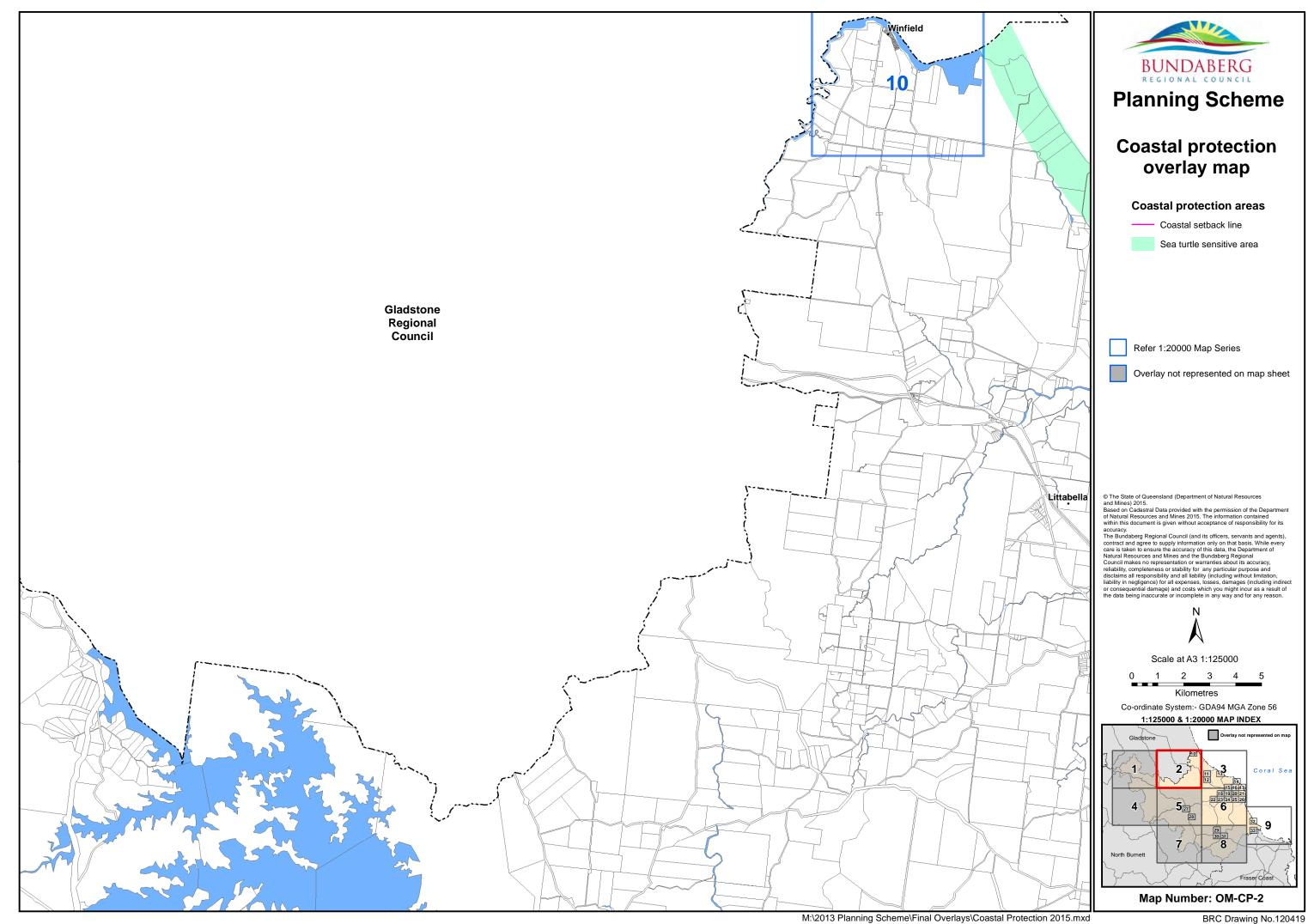


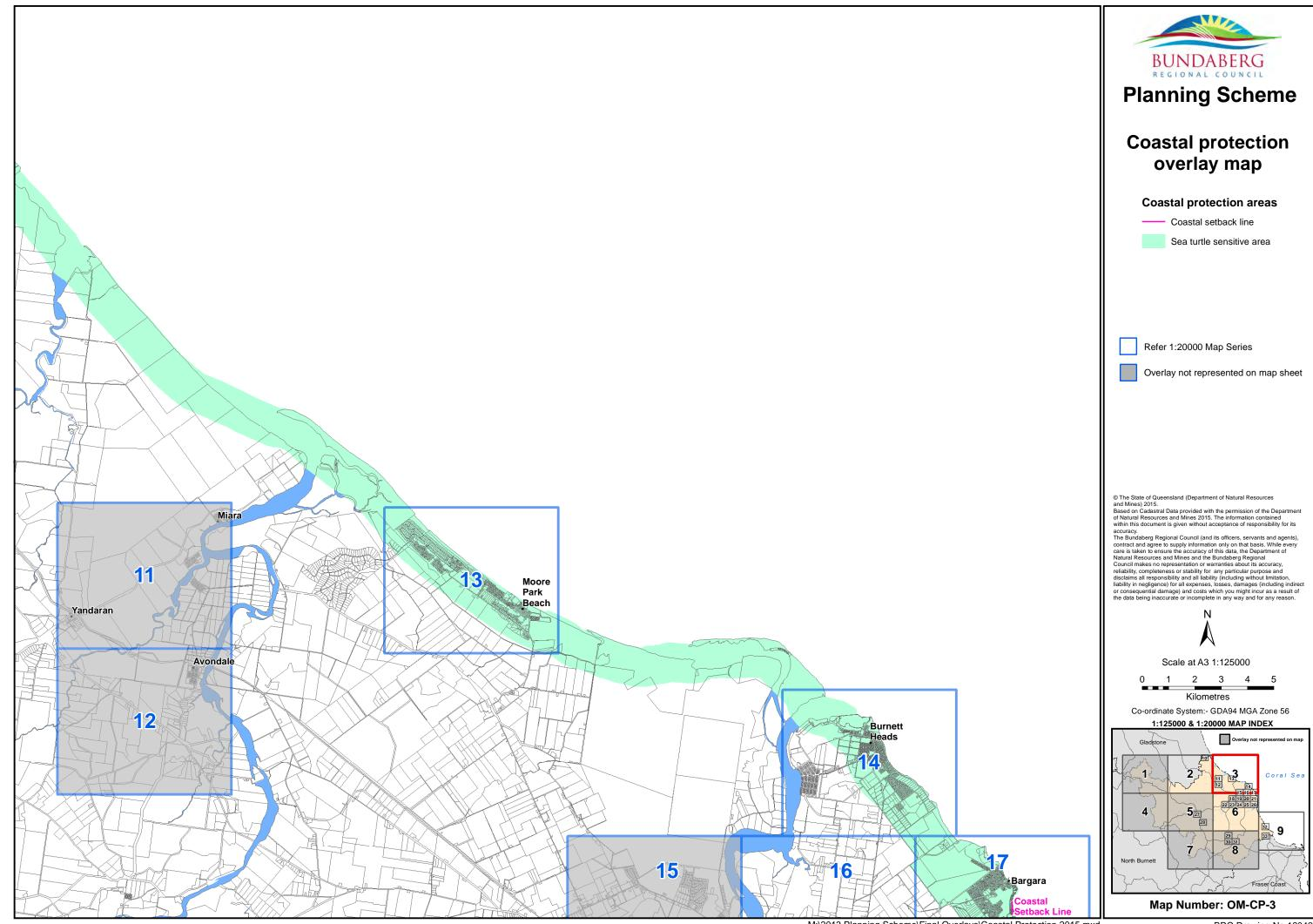
Scale at A3 1:20000

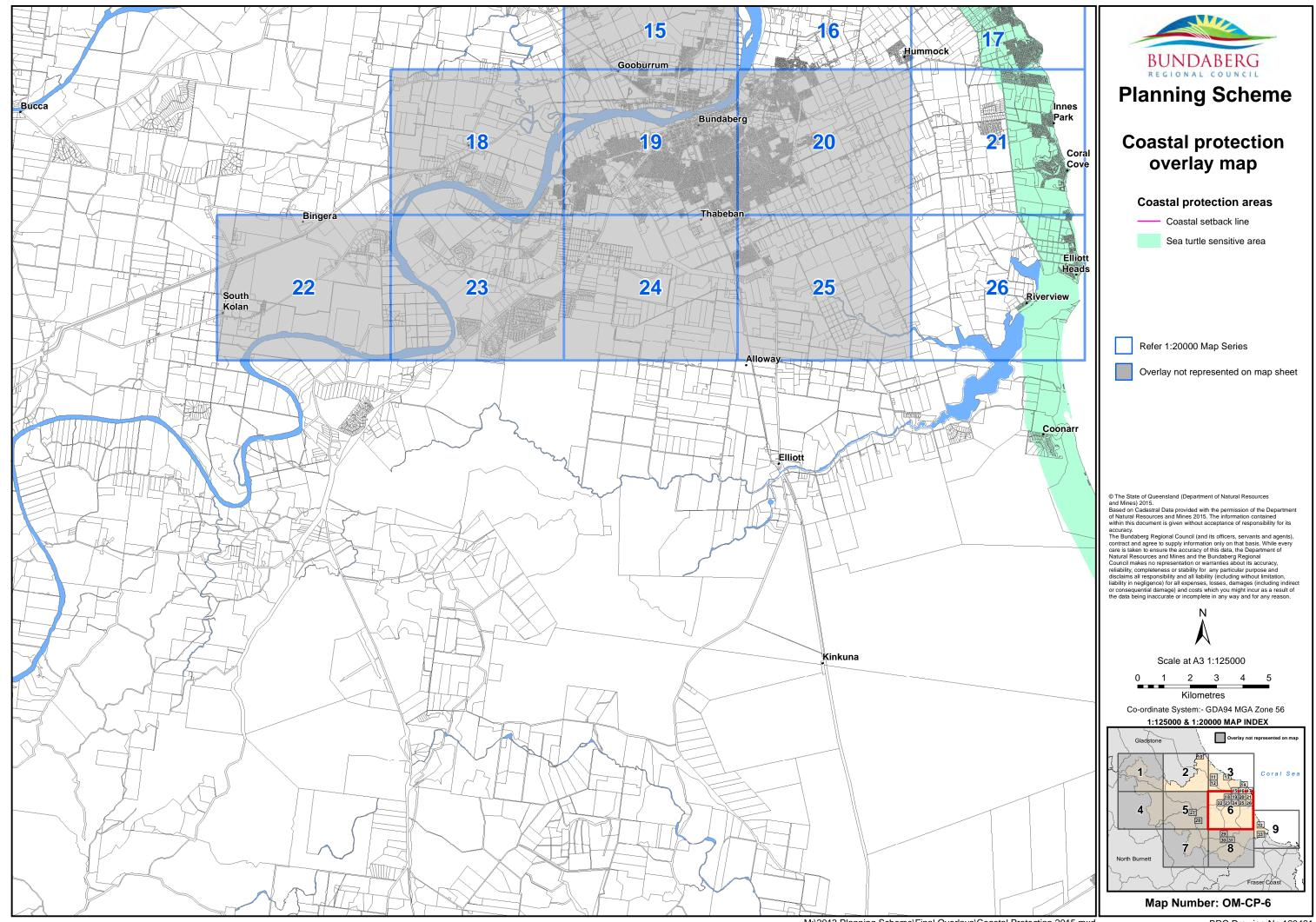
1,000 Metres

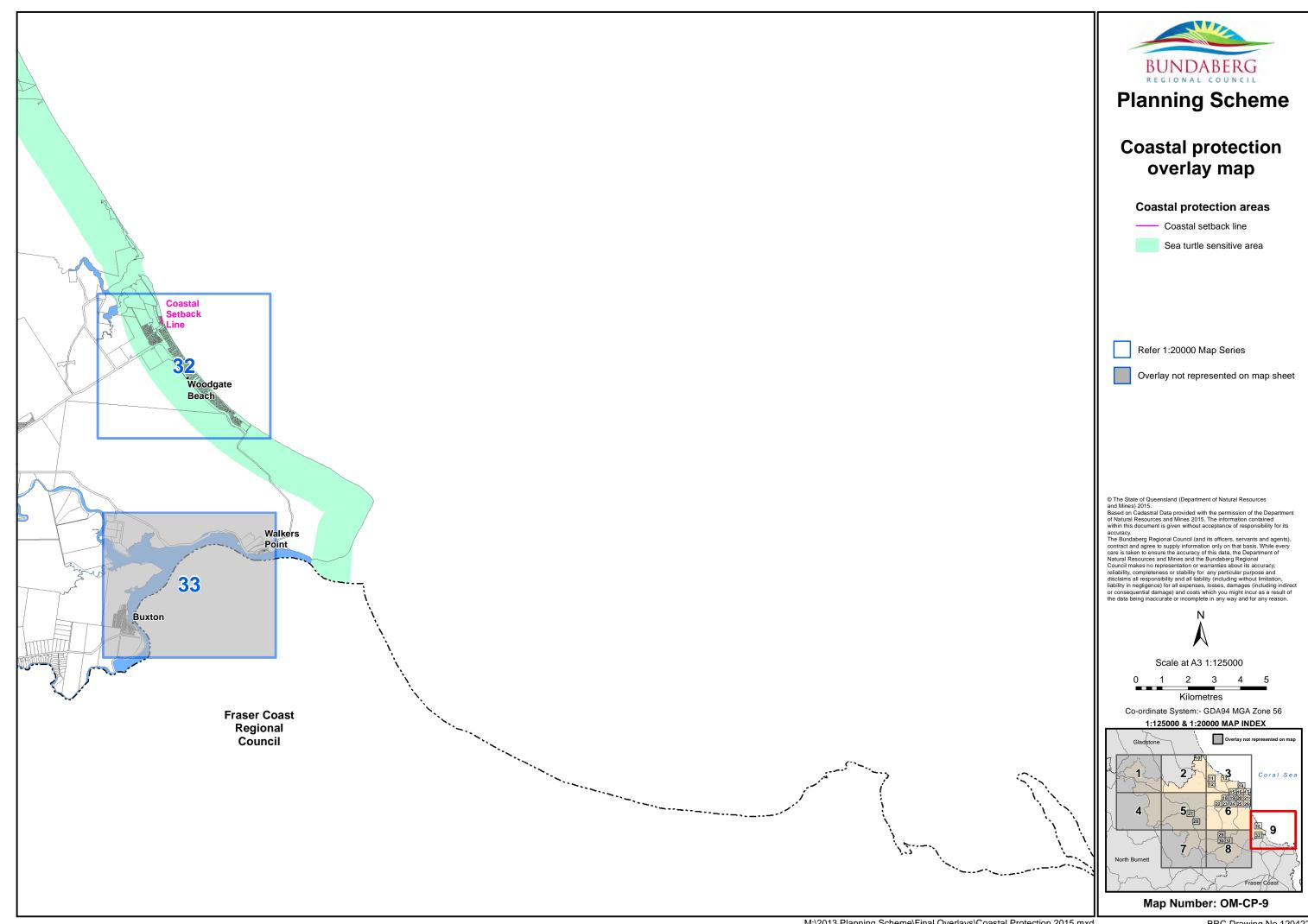
Co-ordinate System:- GDA94 MGA Zone 56 1:125000 & 1:20000 MAP INDEX



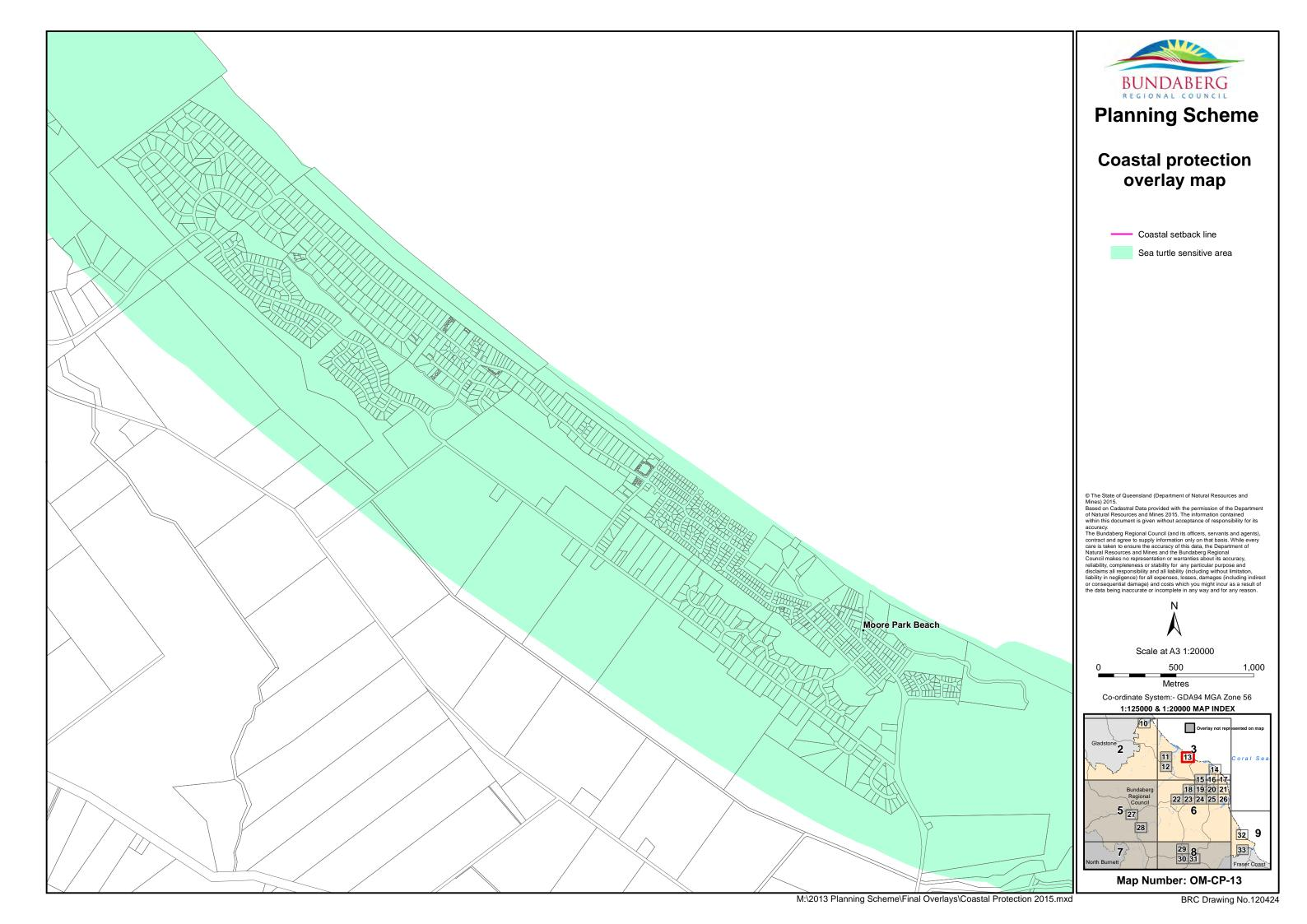


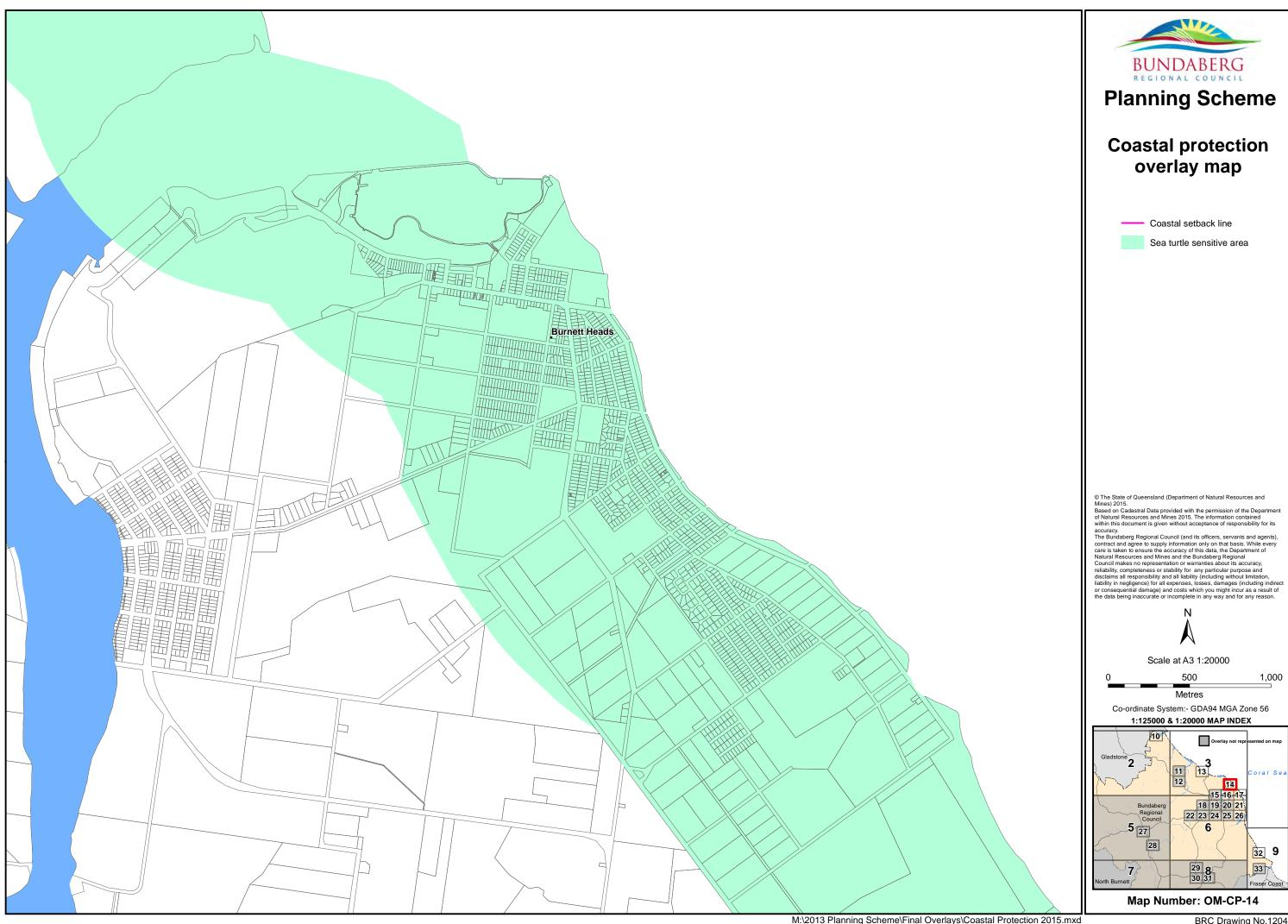




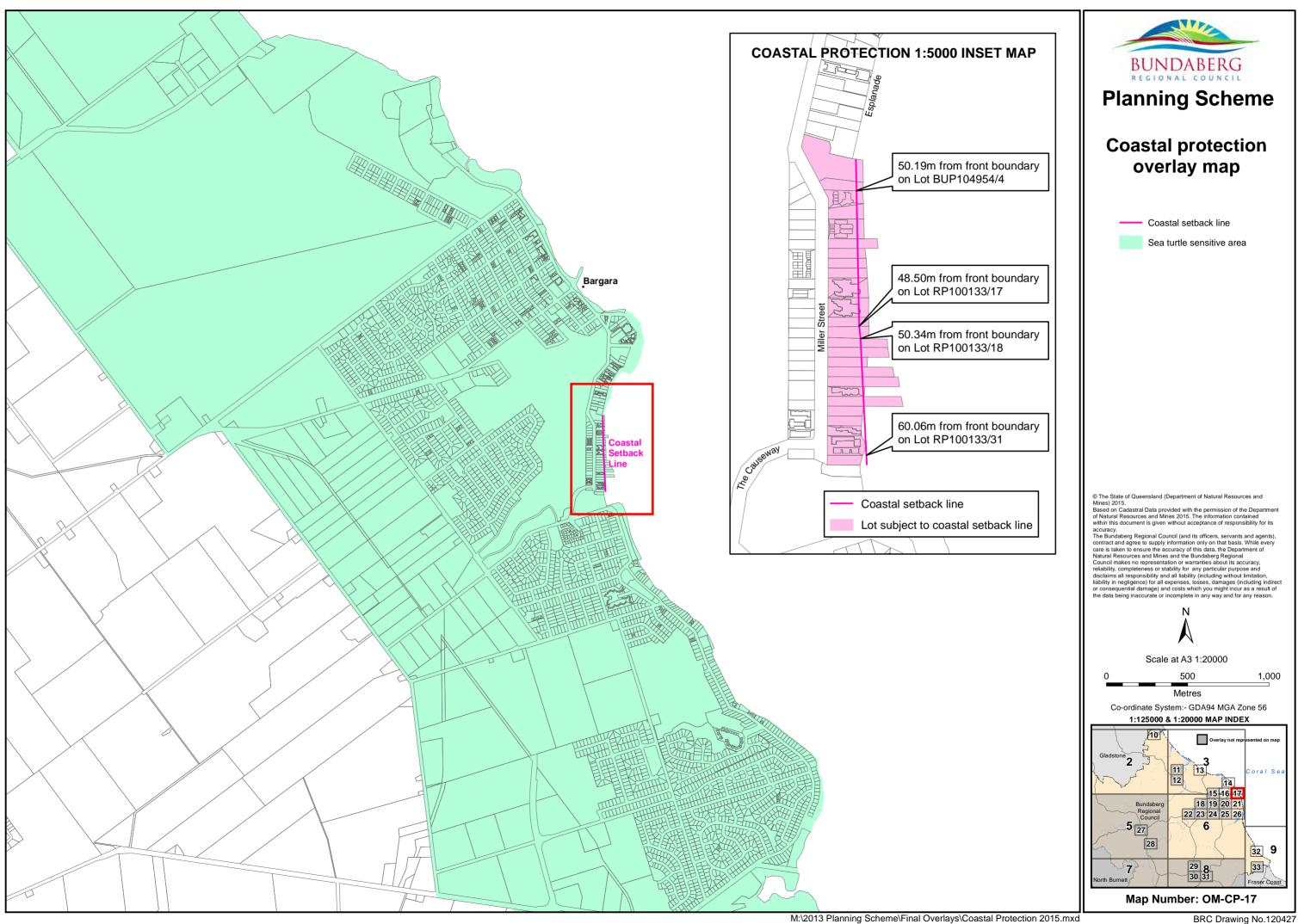


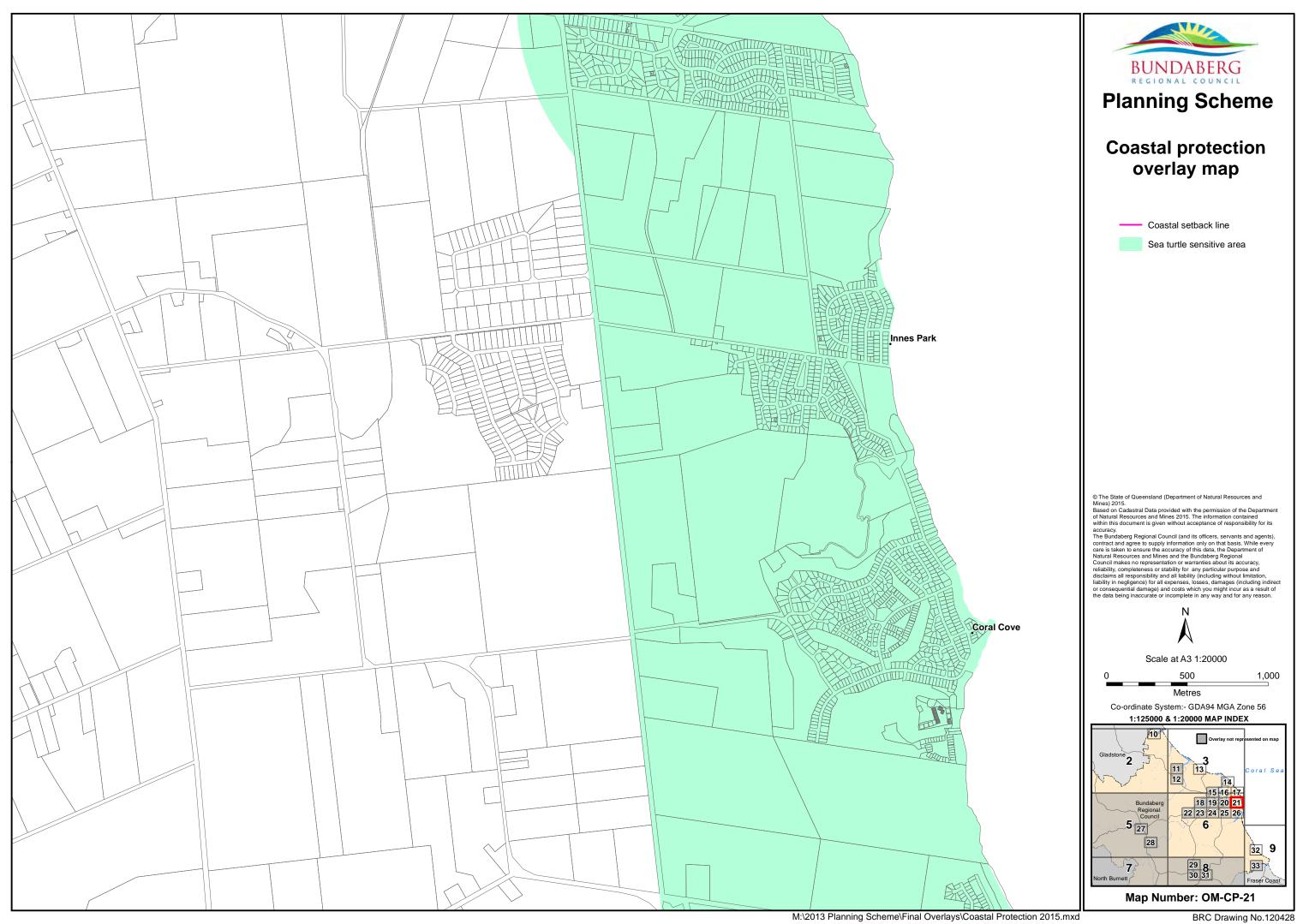


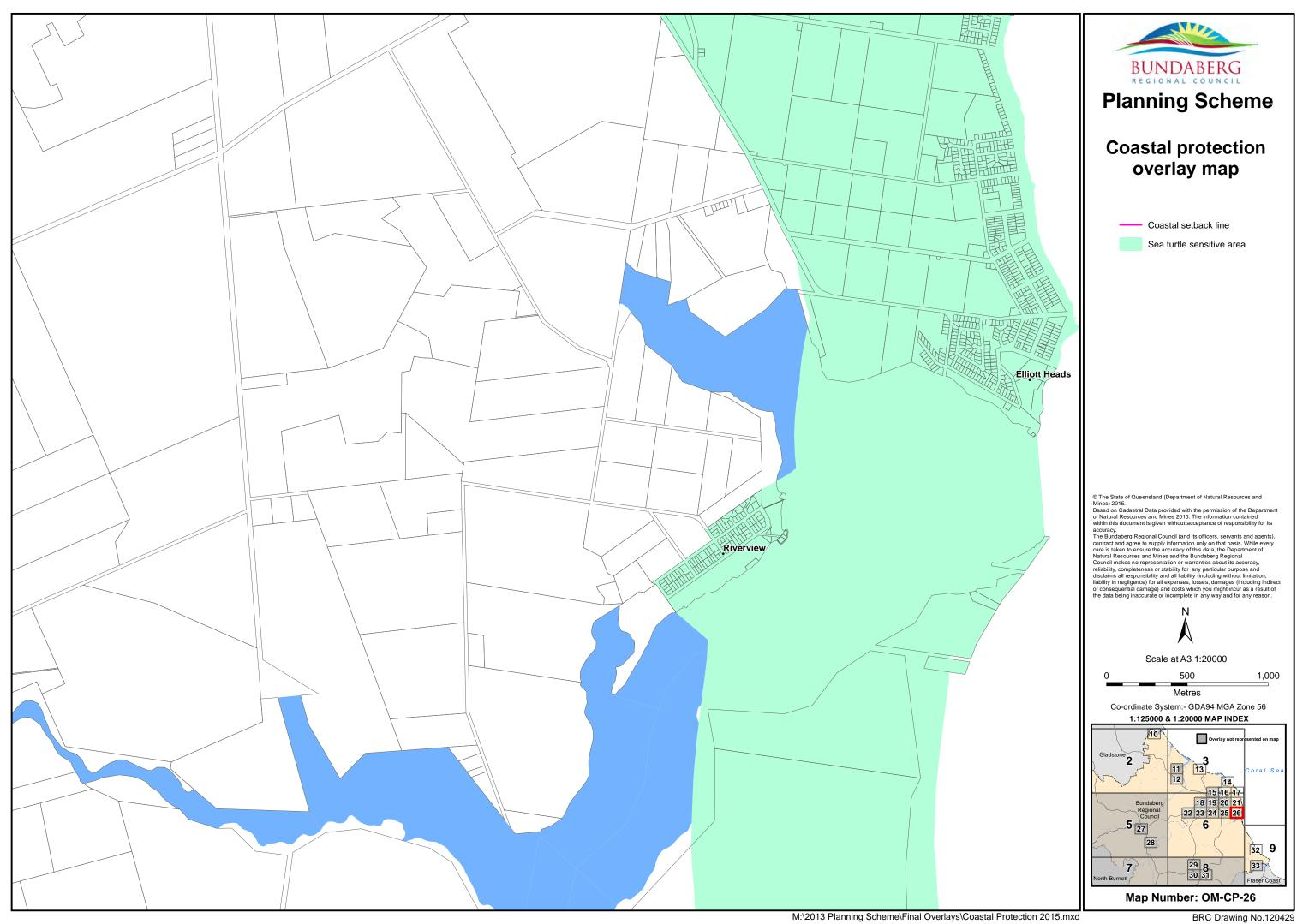


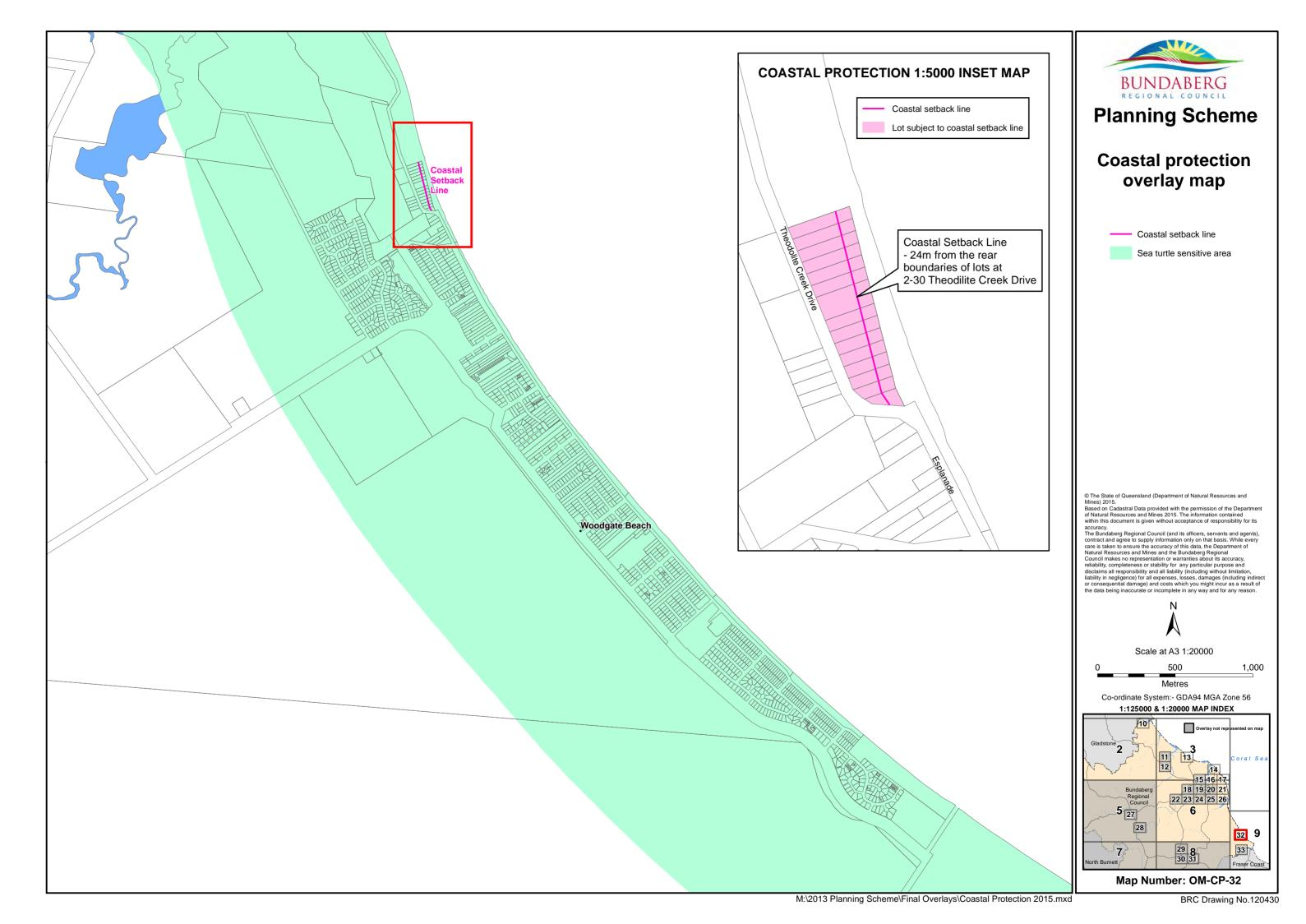


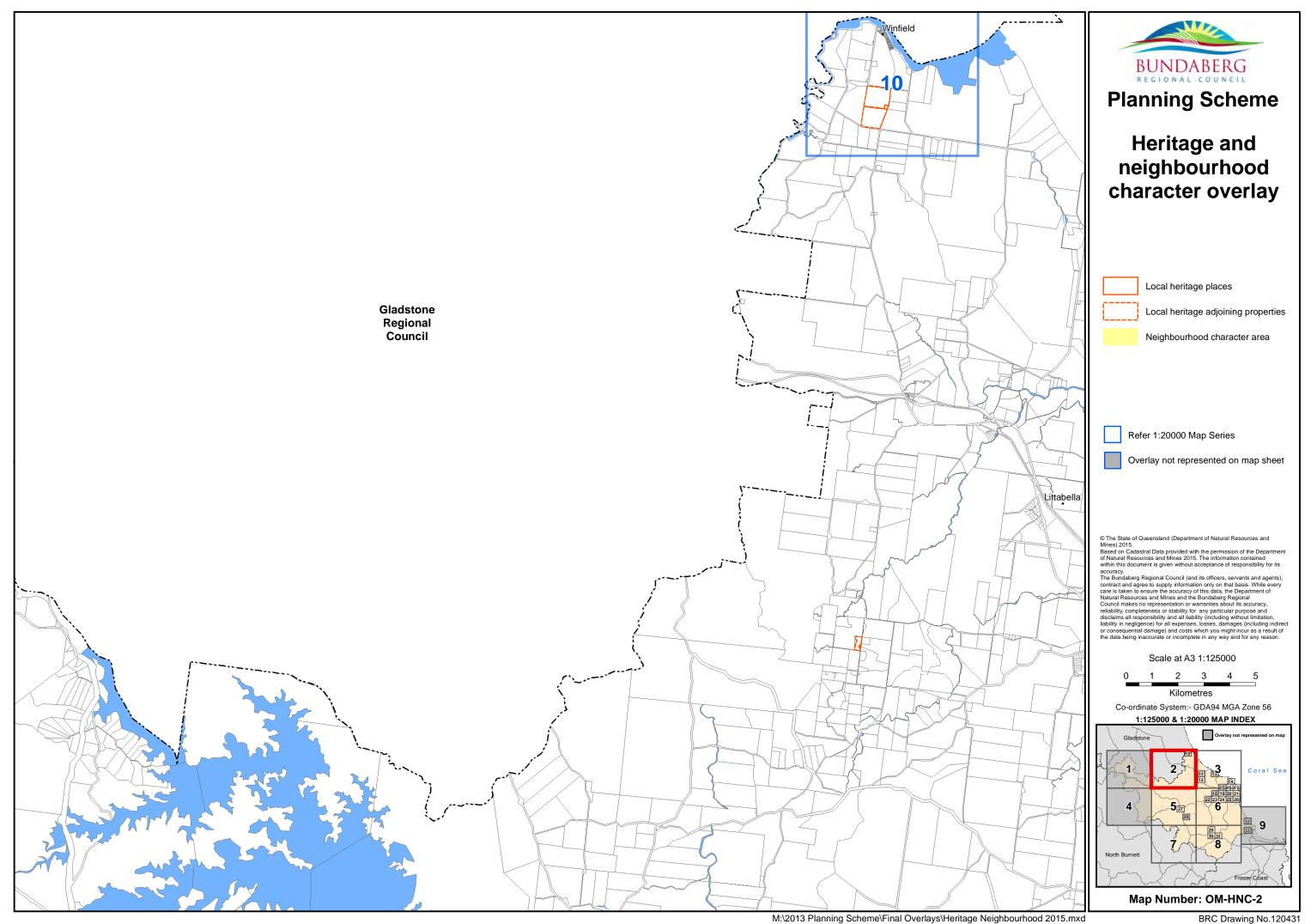




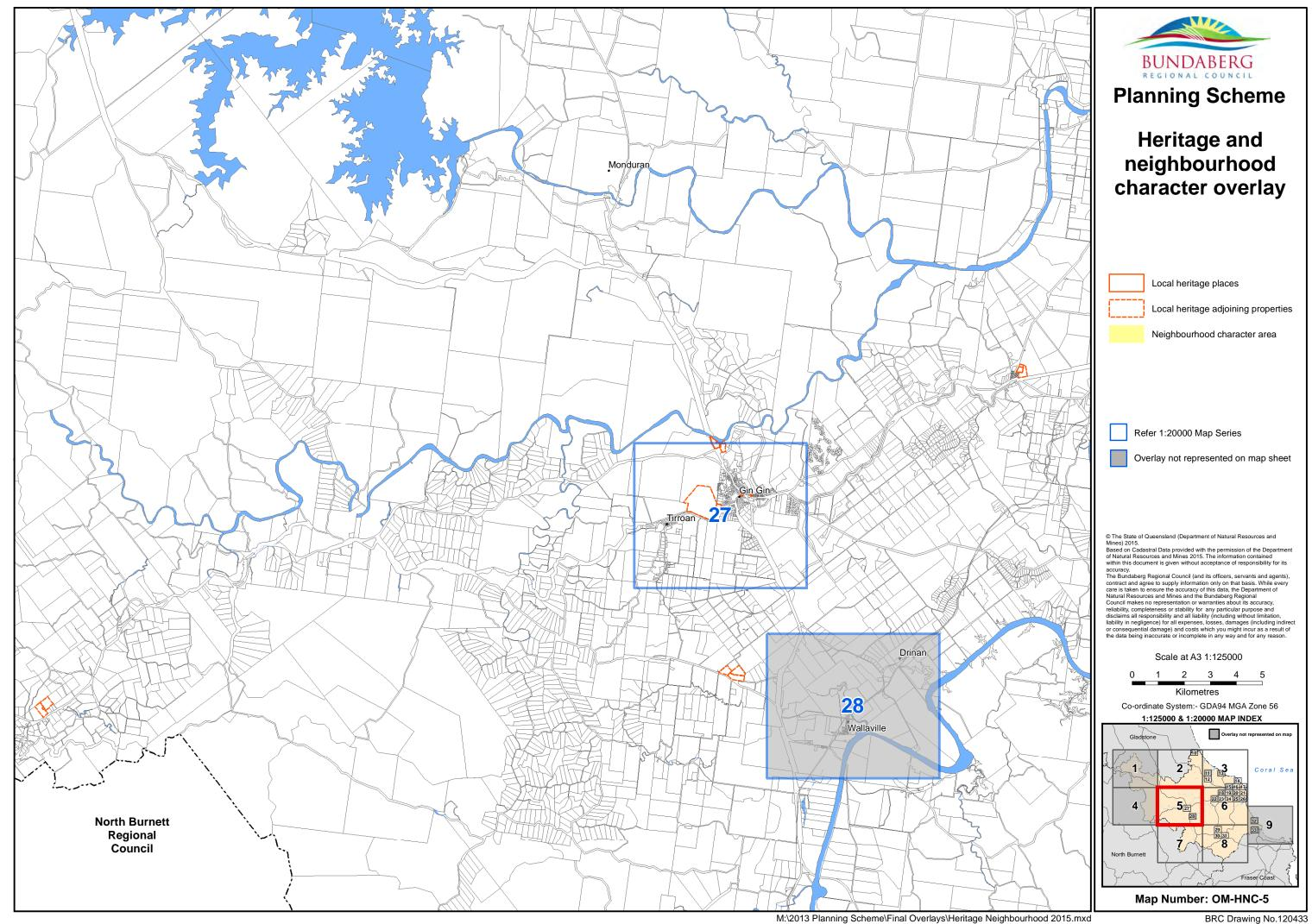


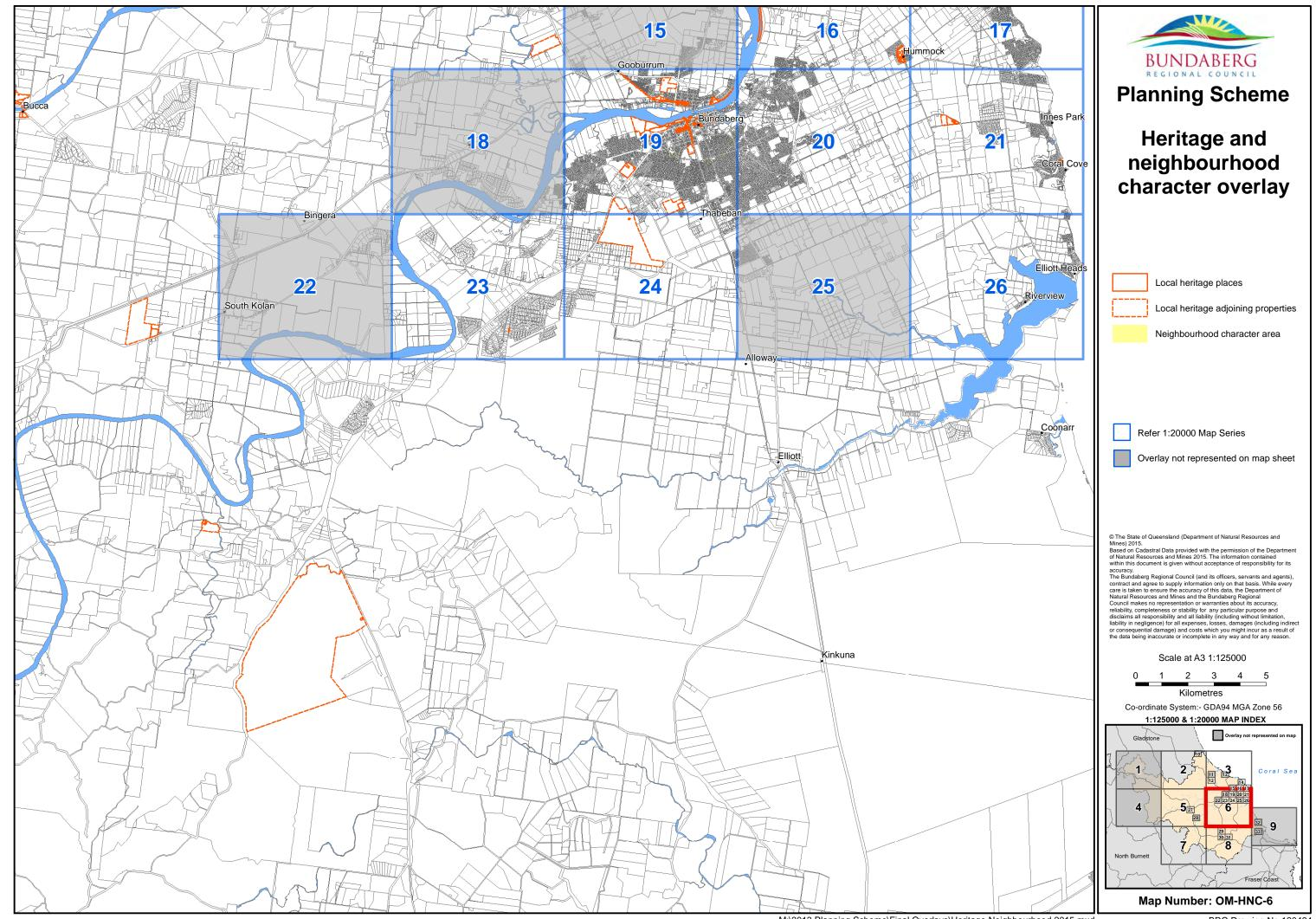


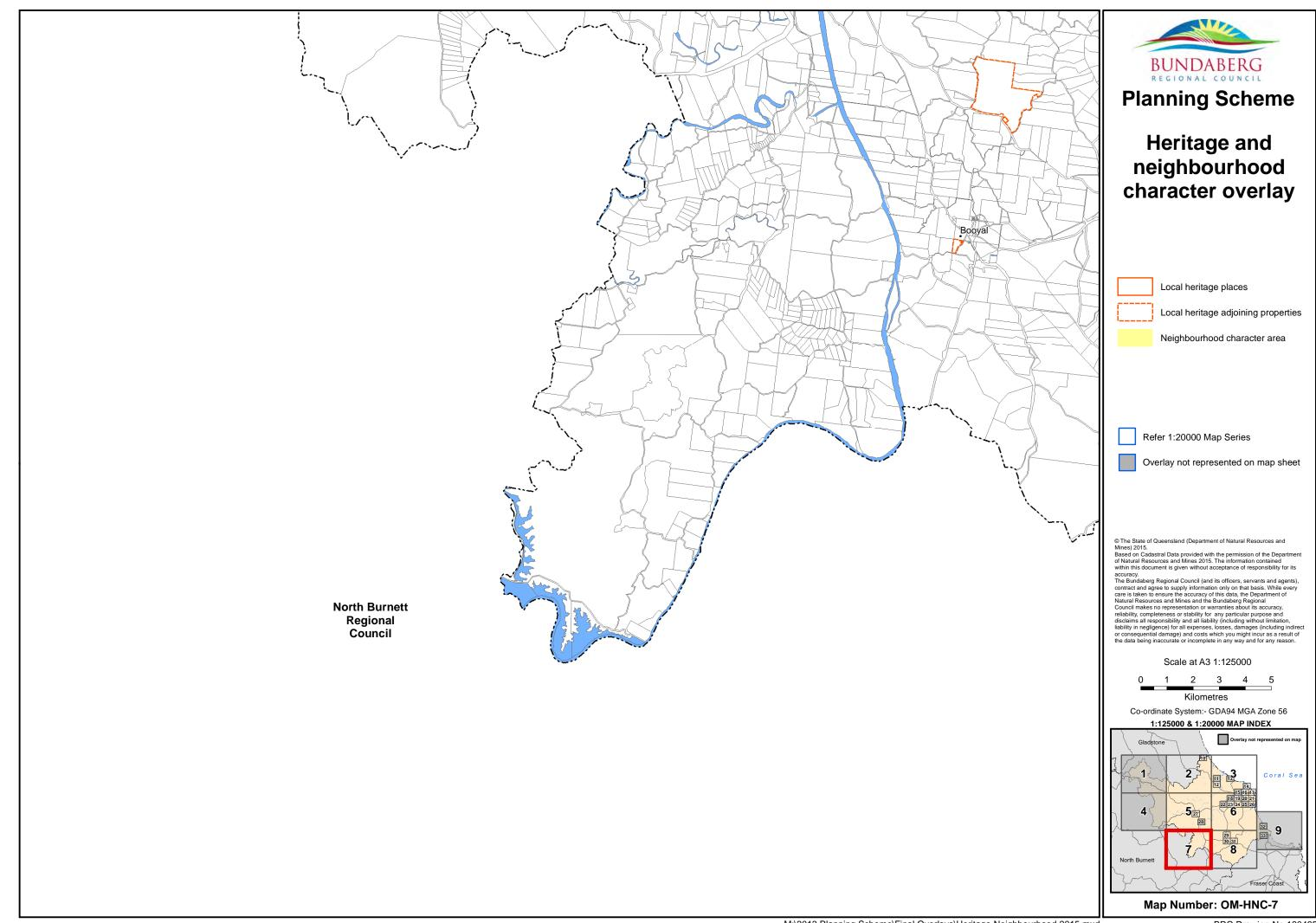


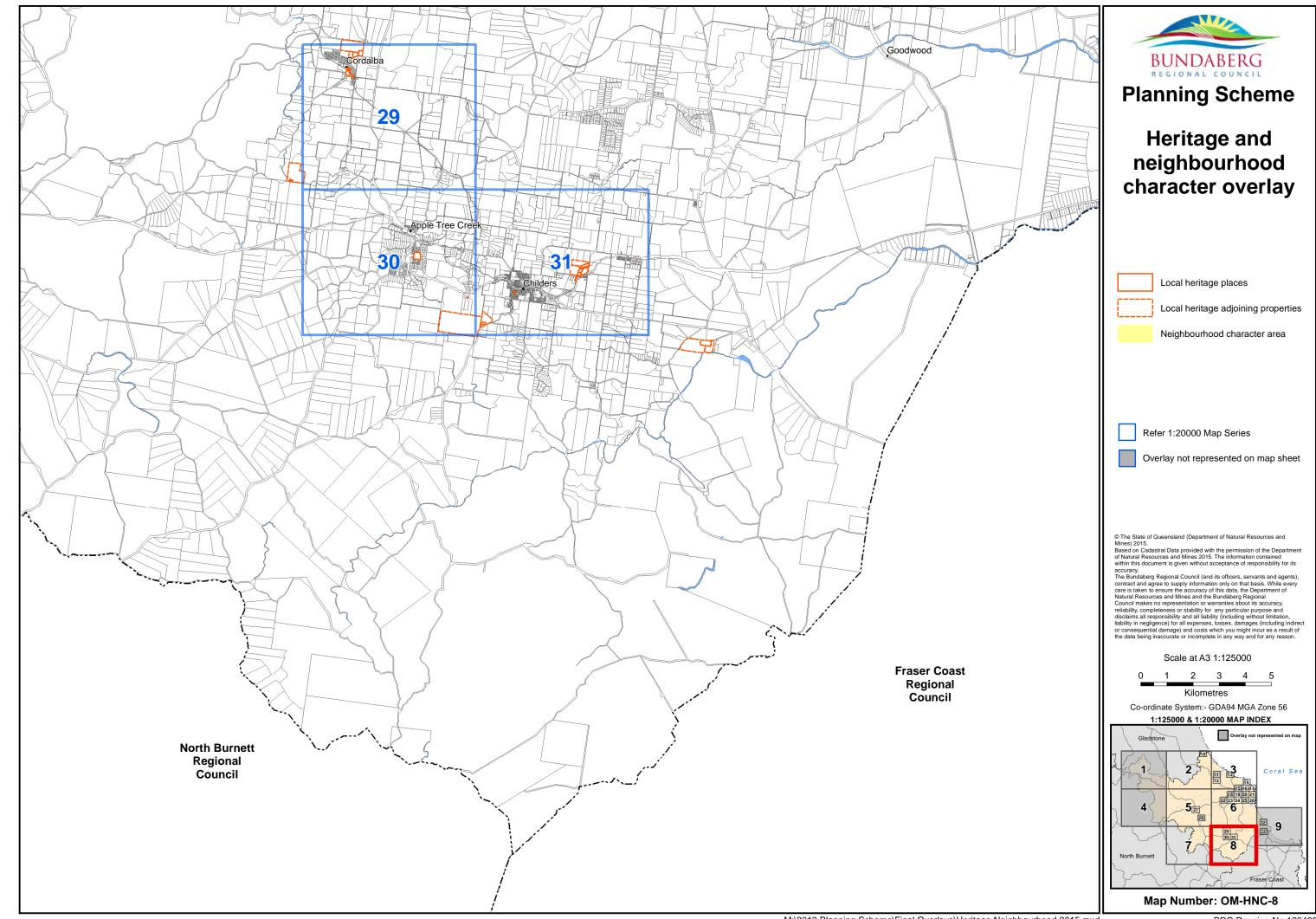




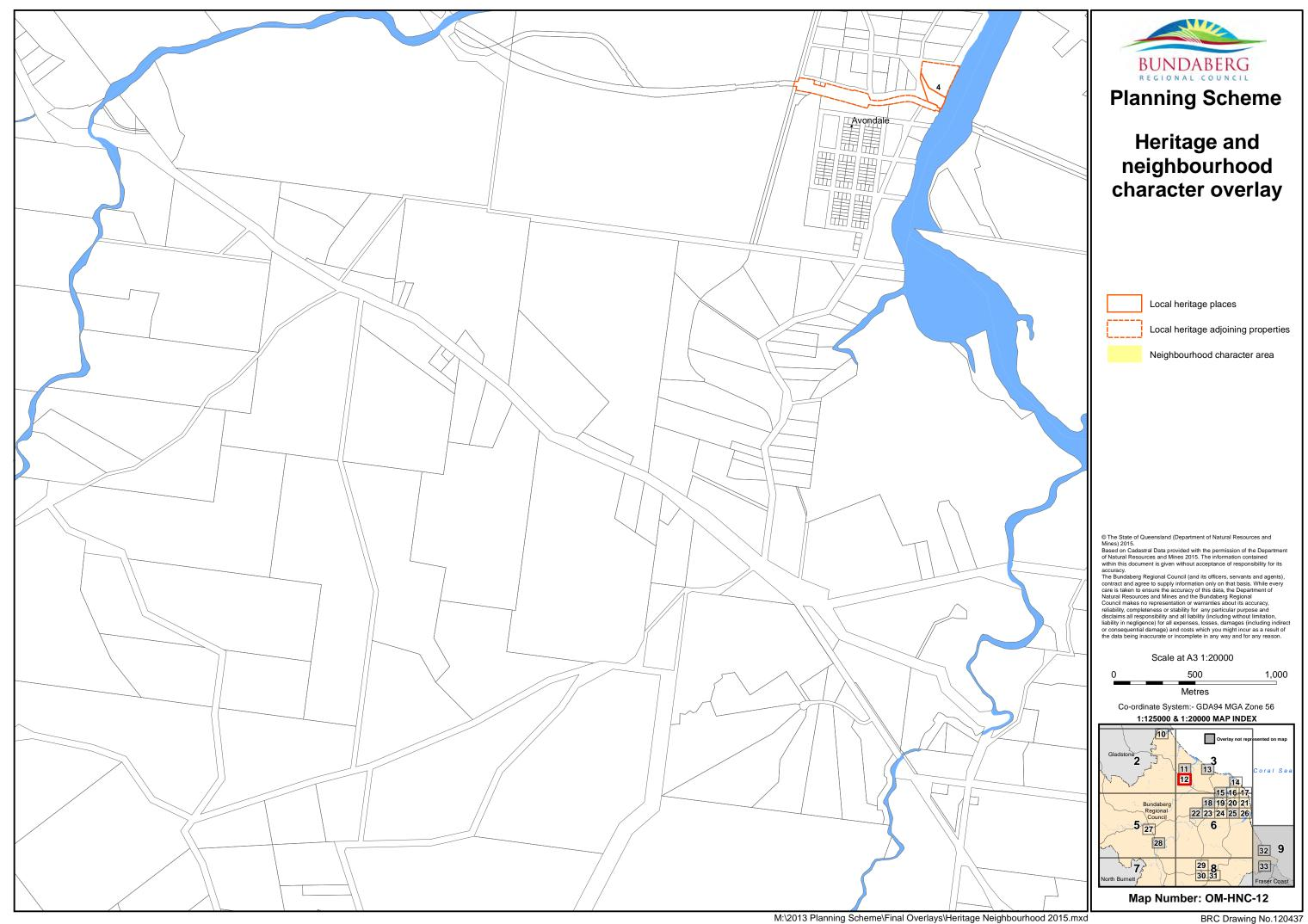








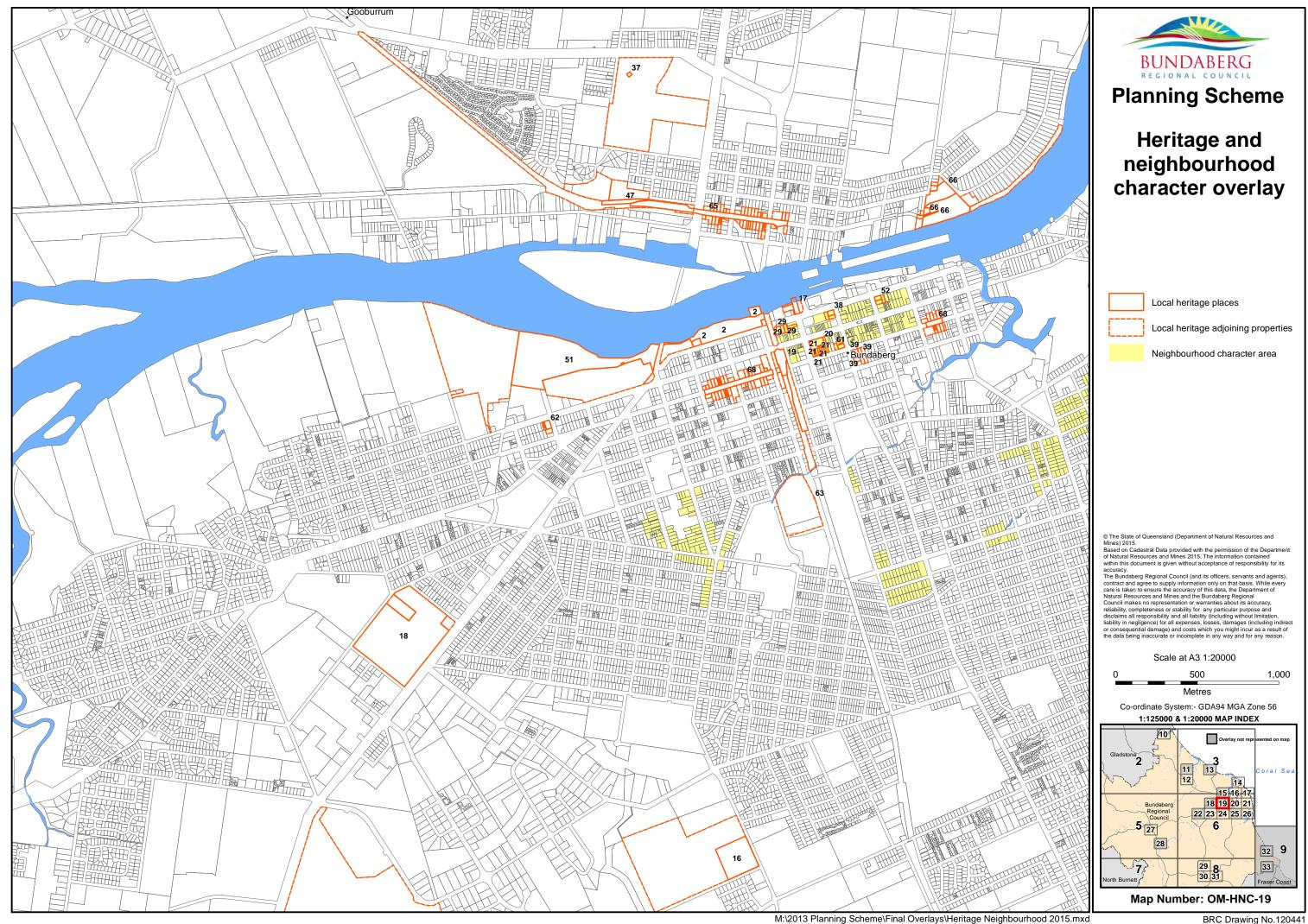


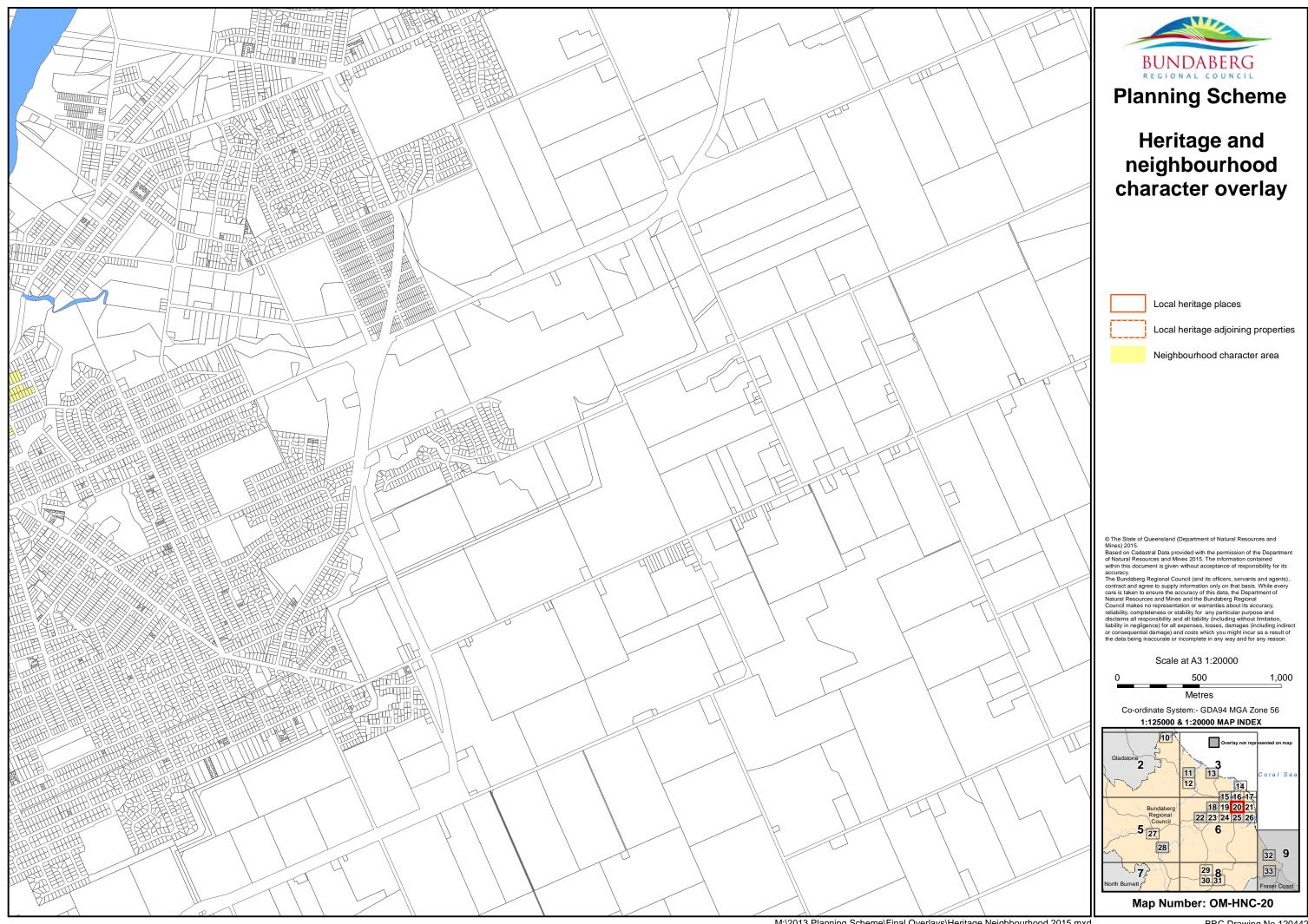






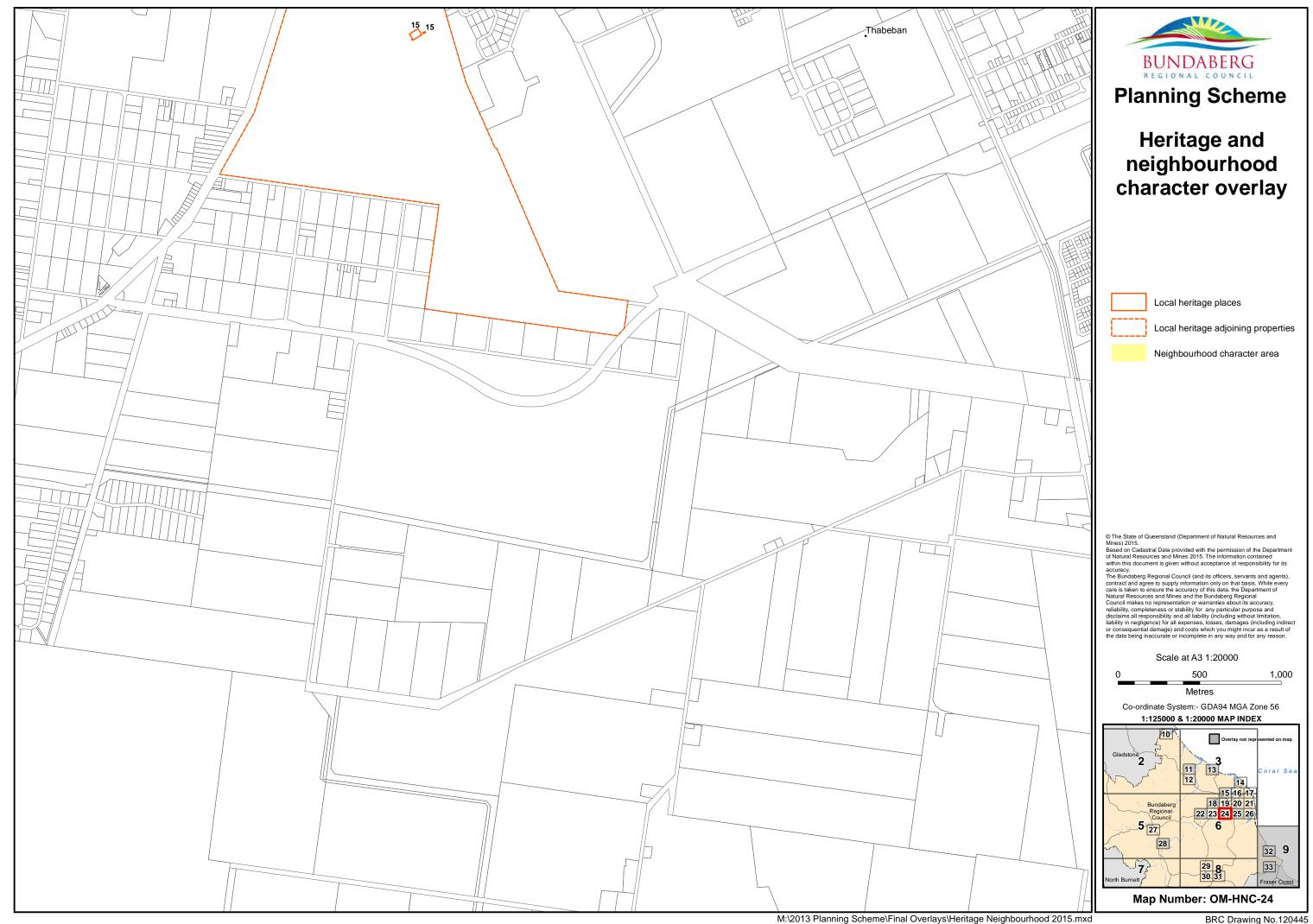












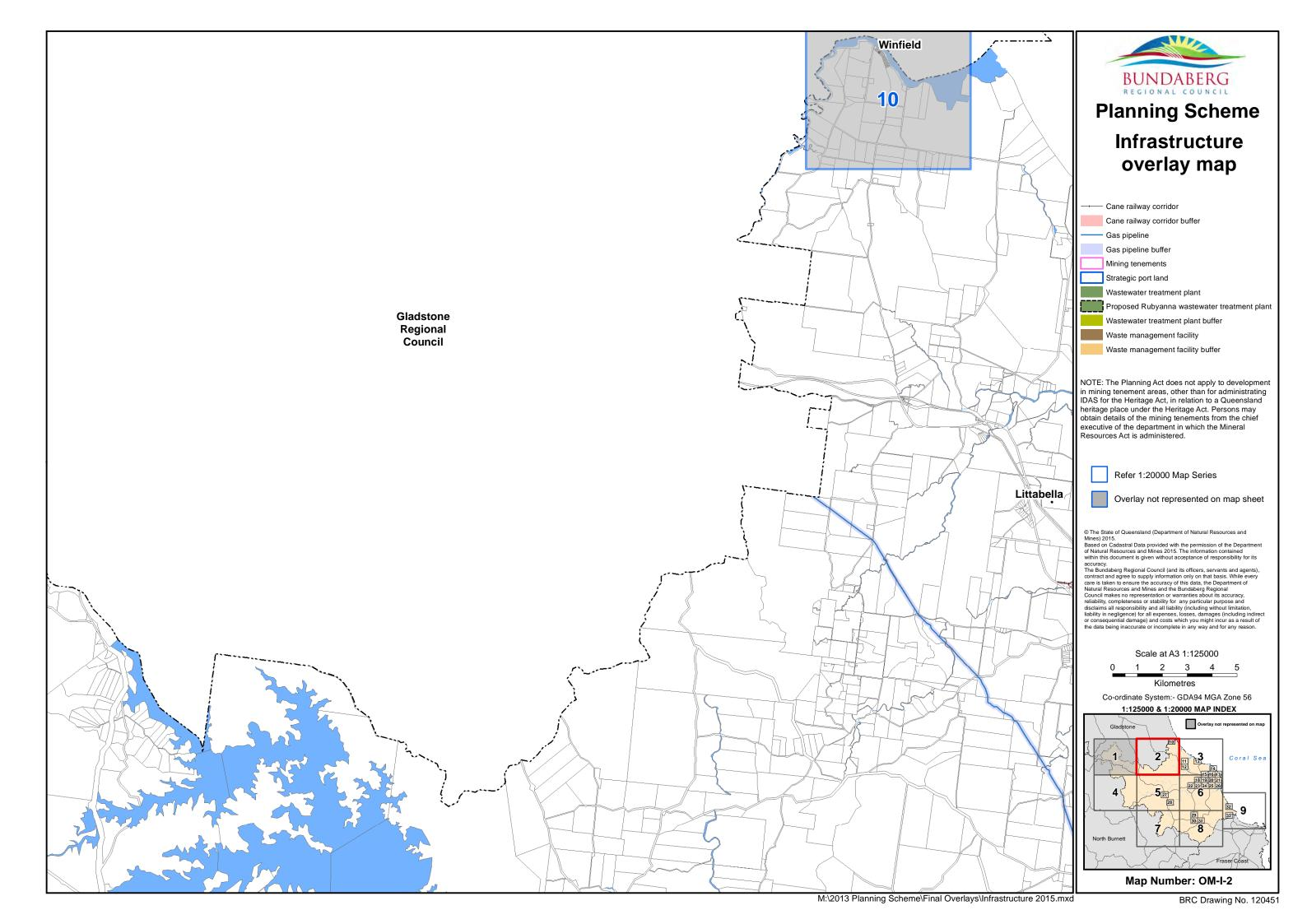


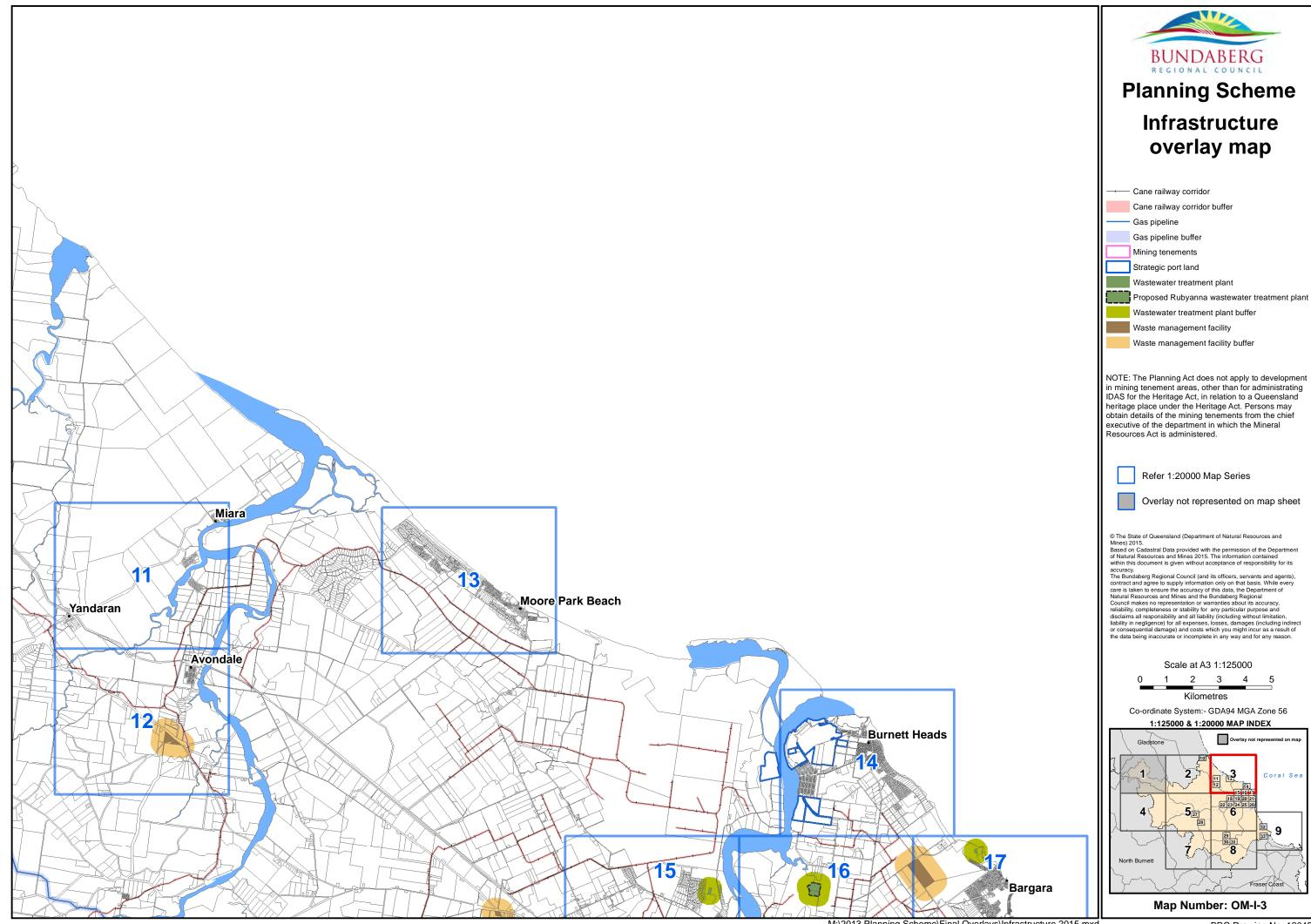


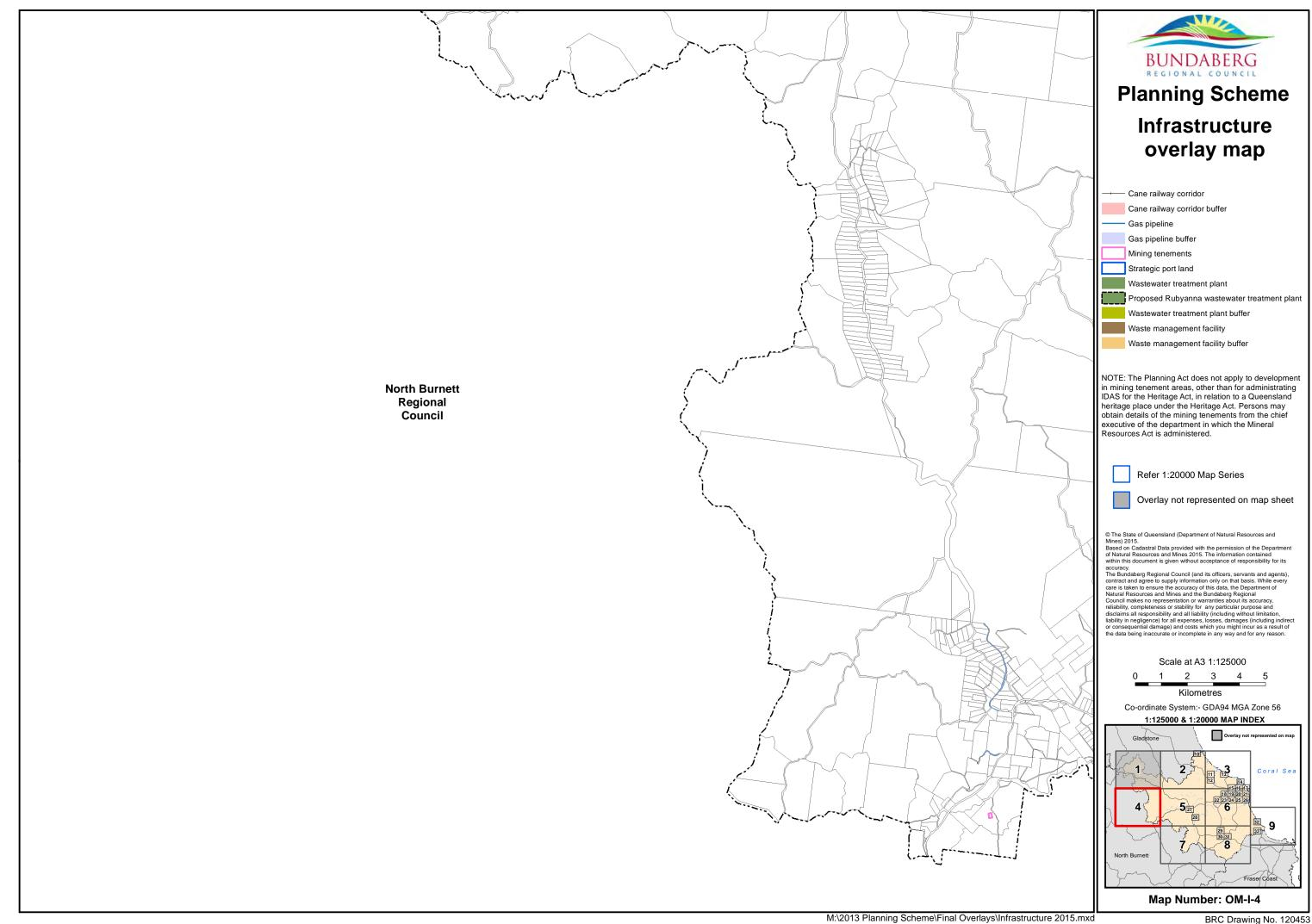


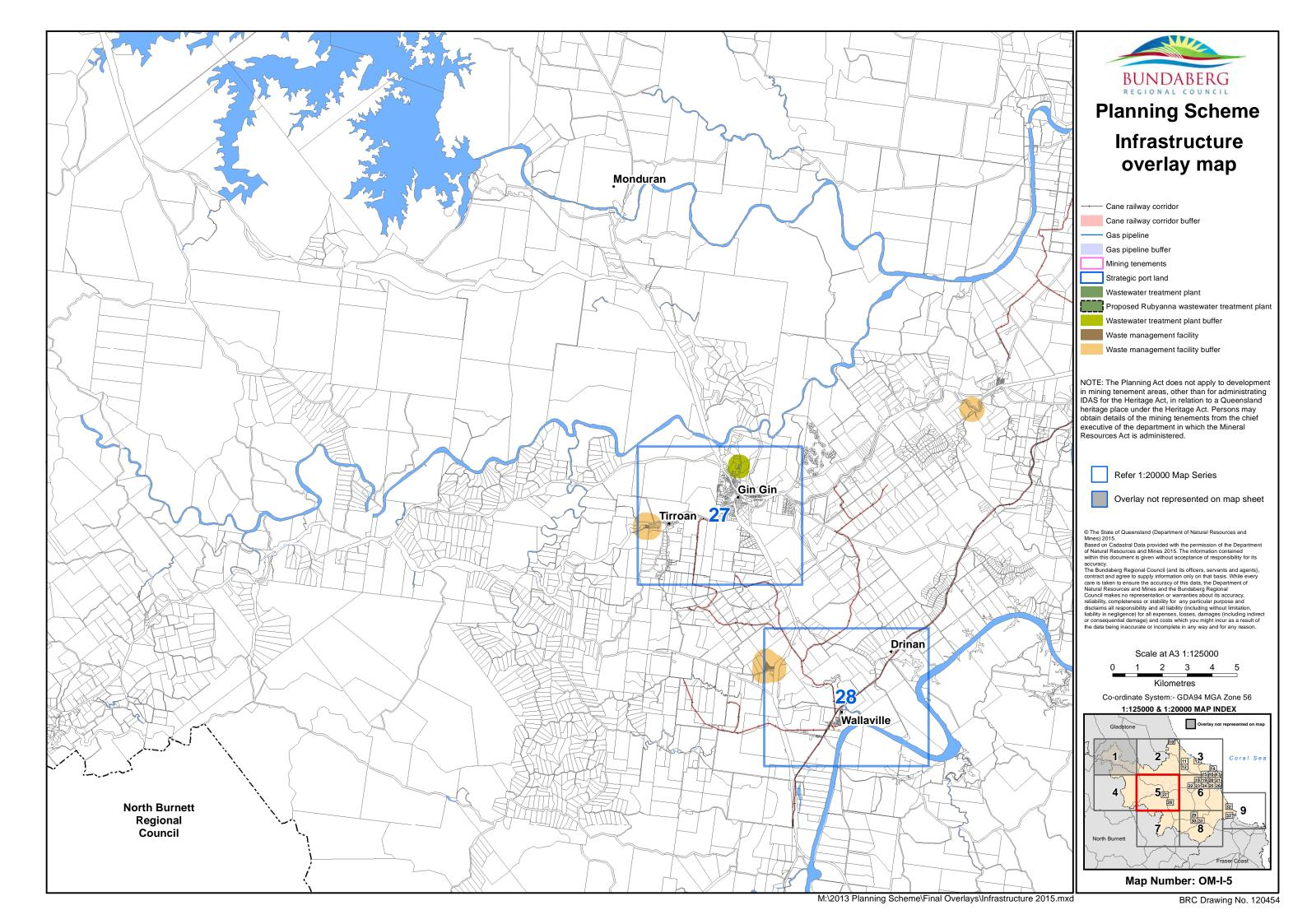


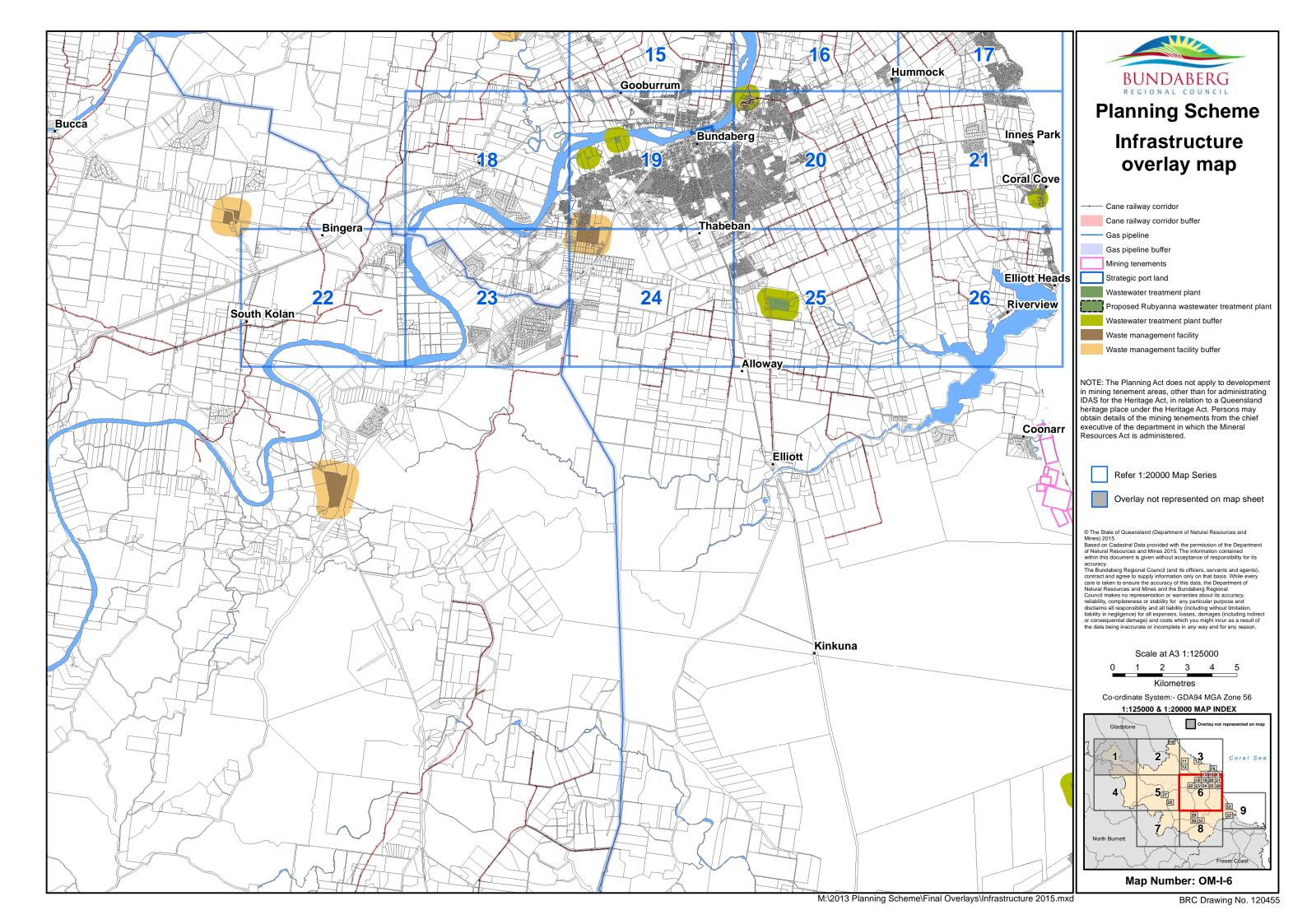


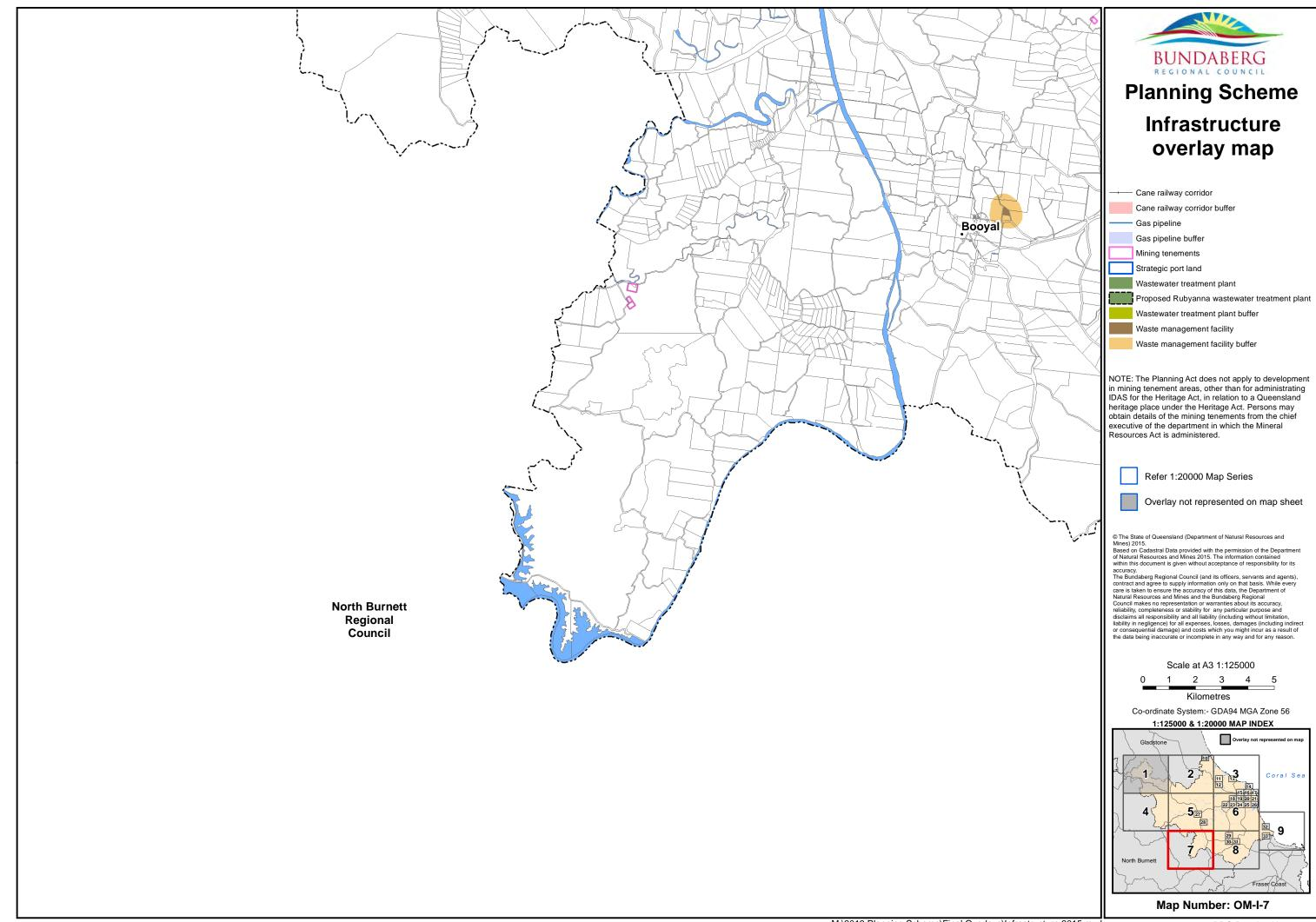


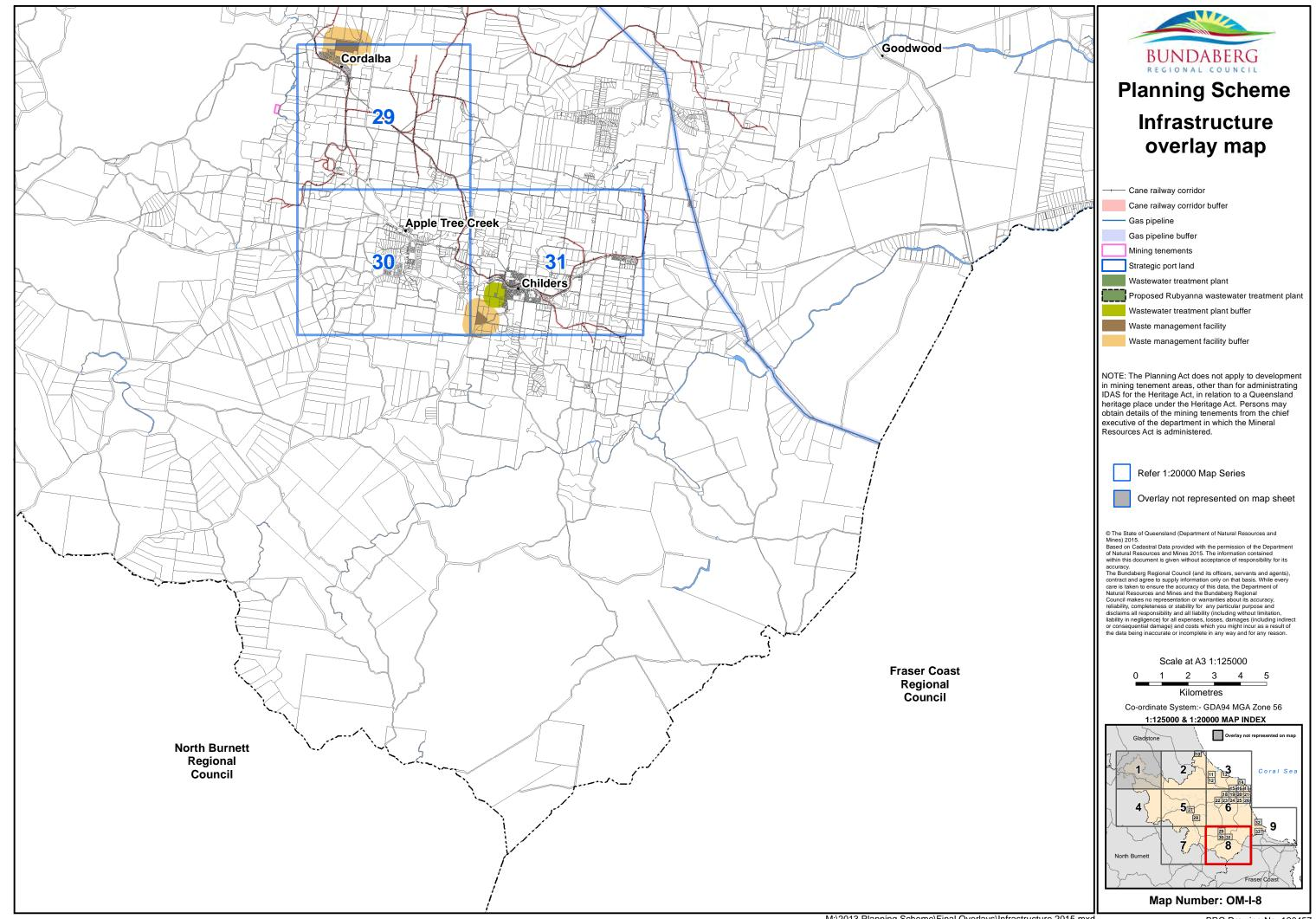




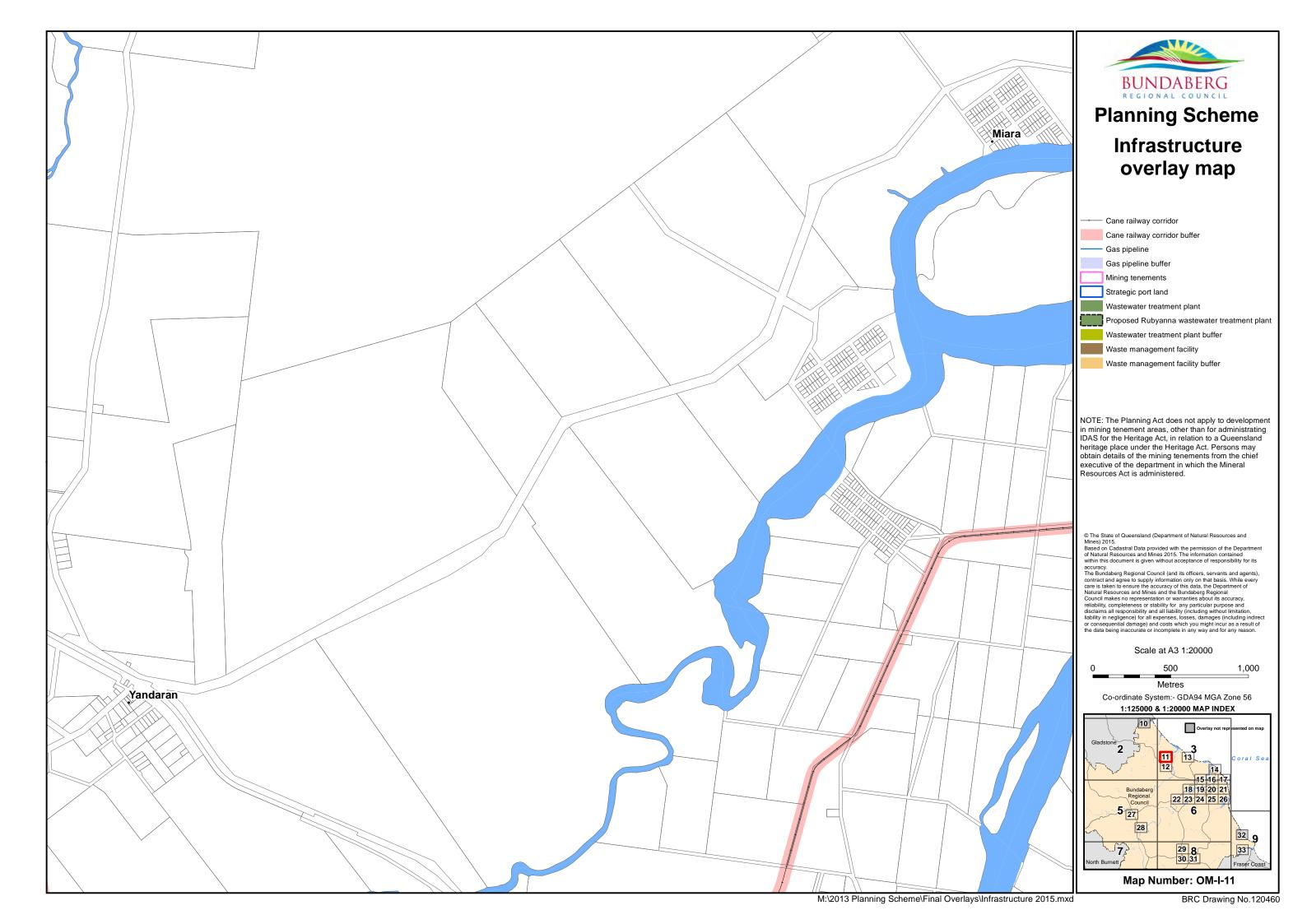


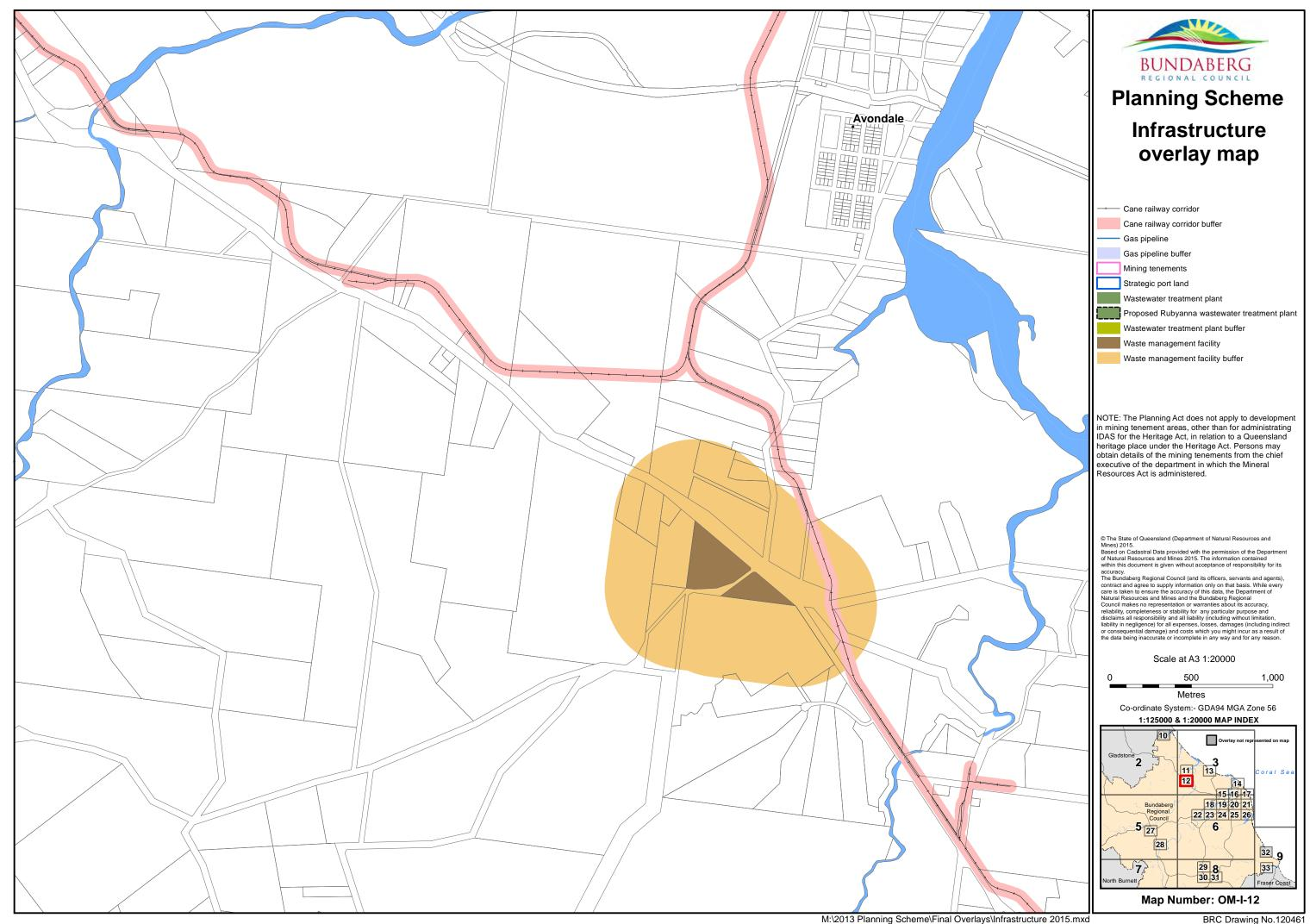




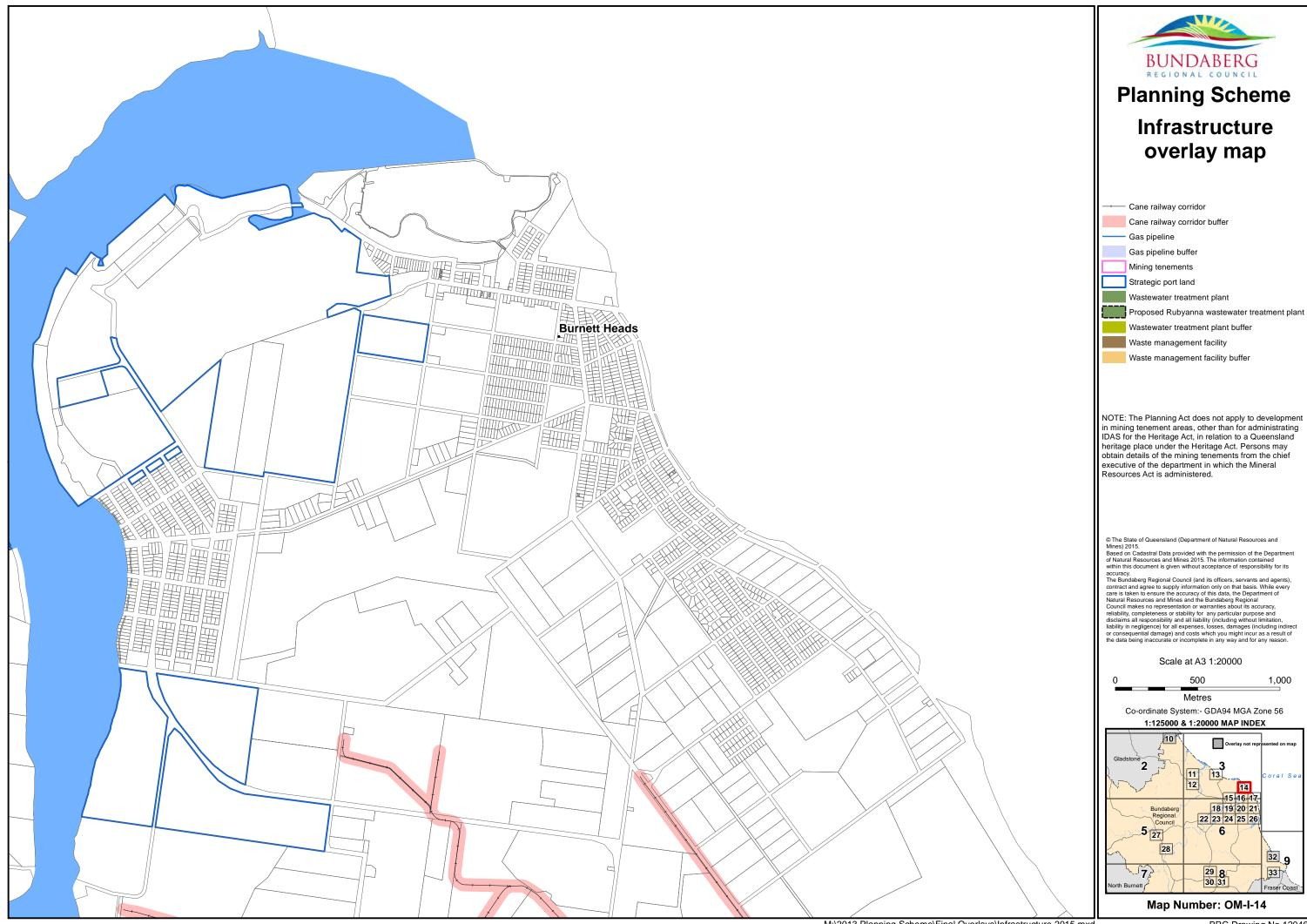


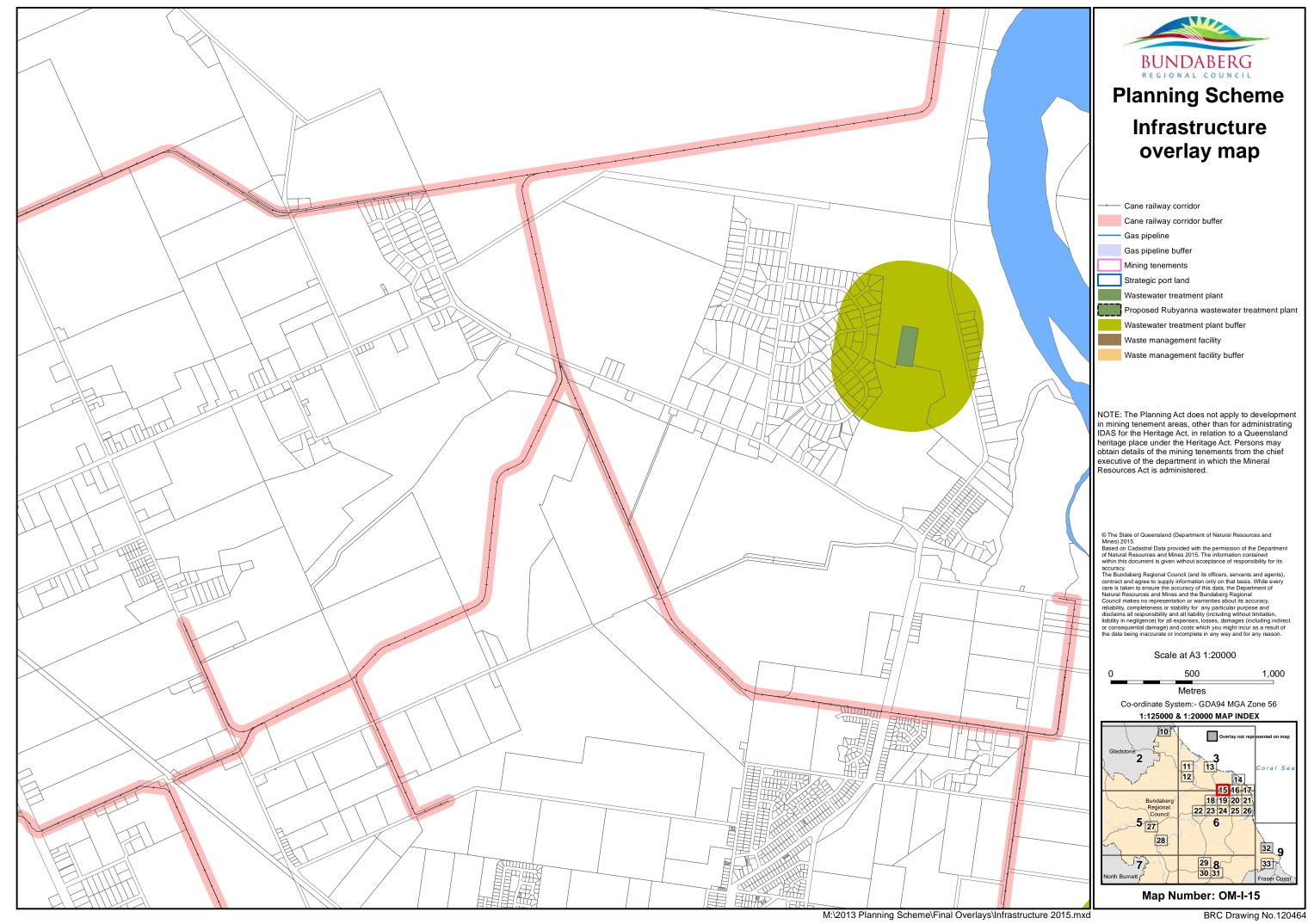


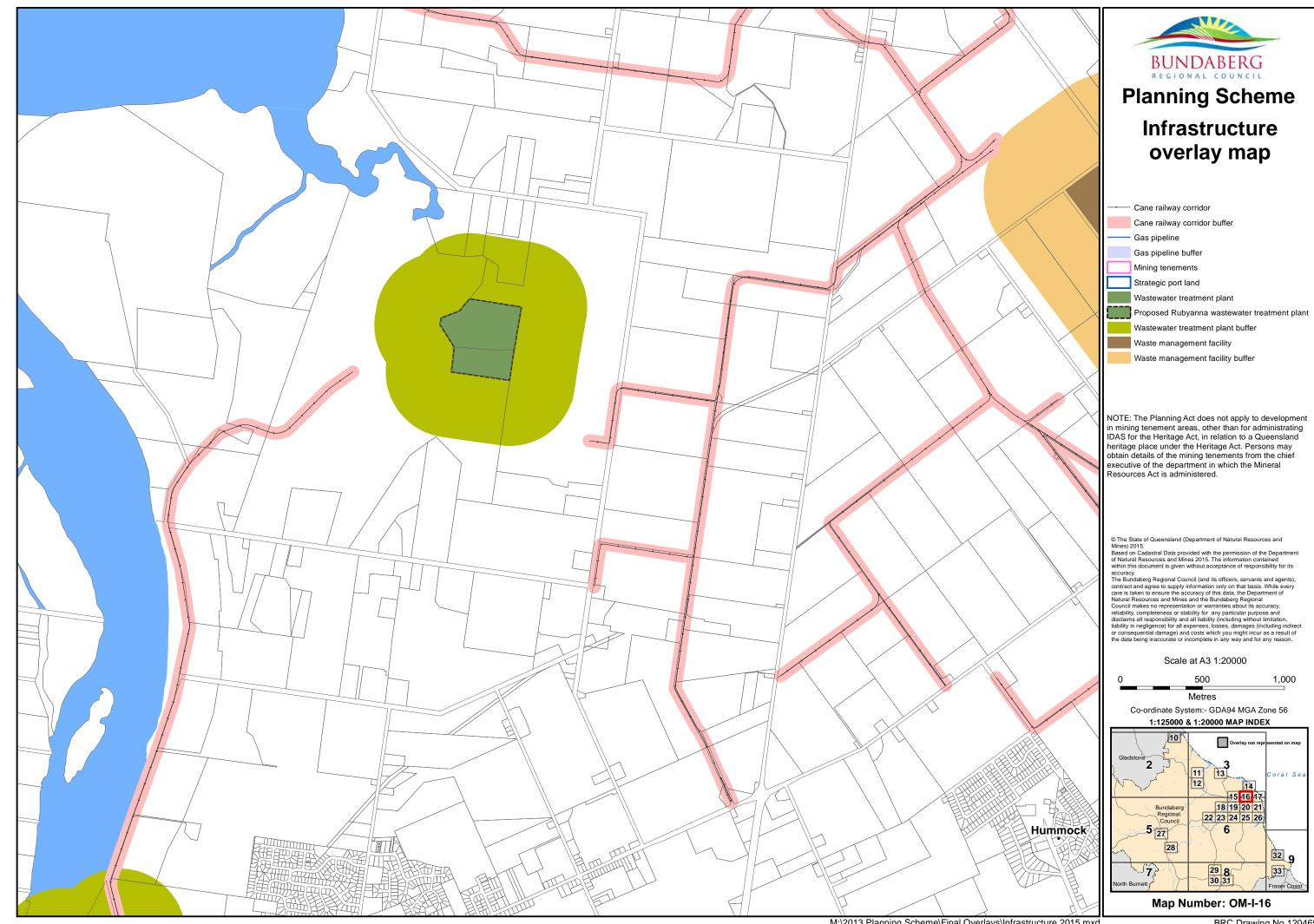


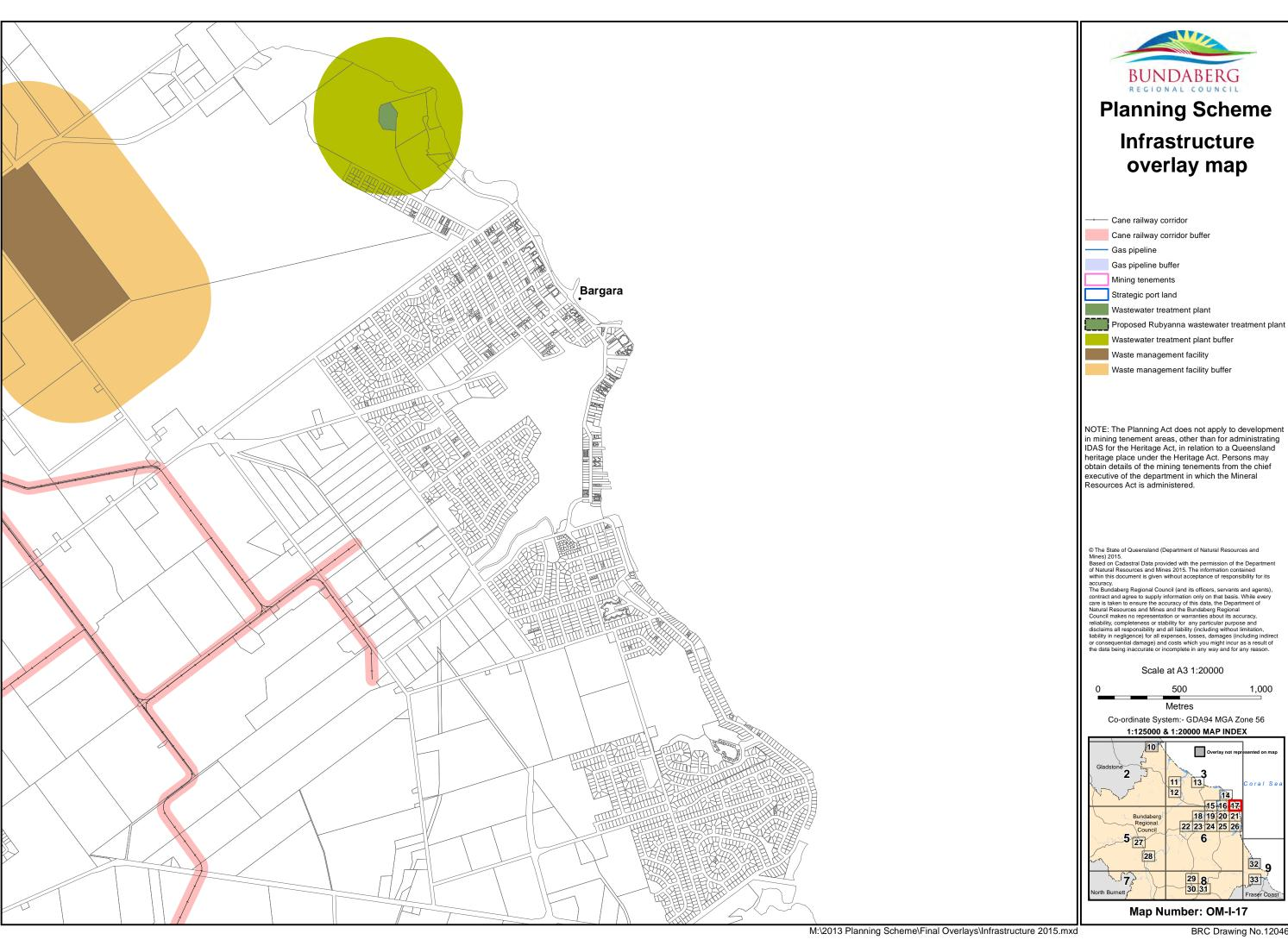








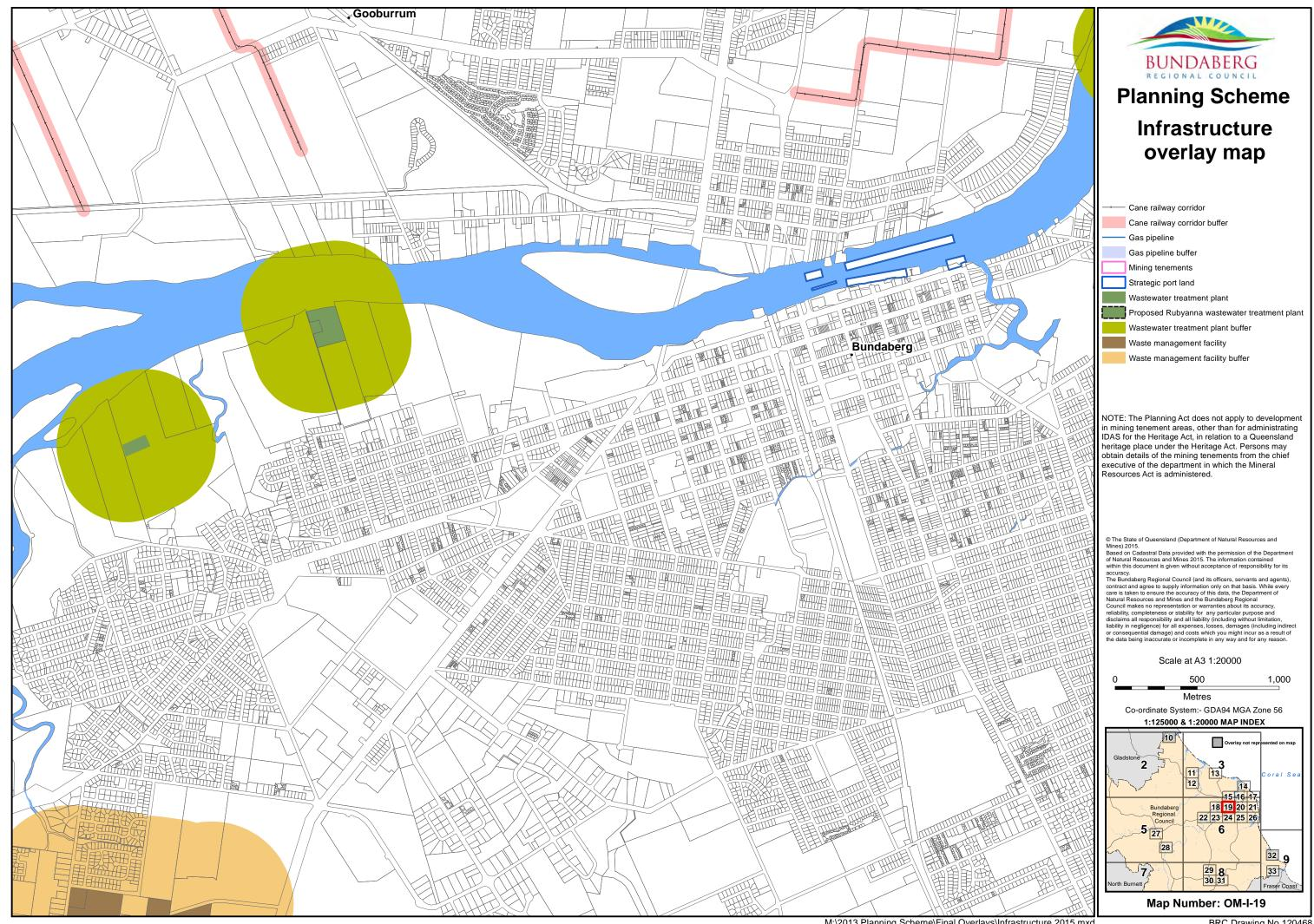


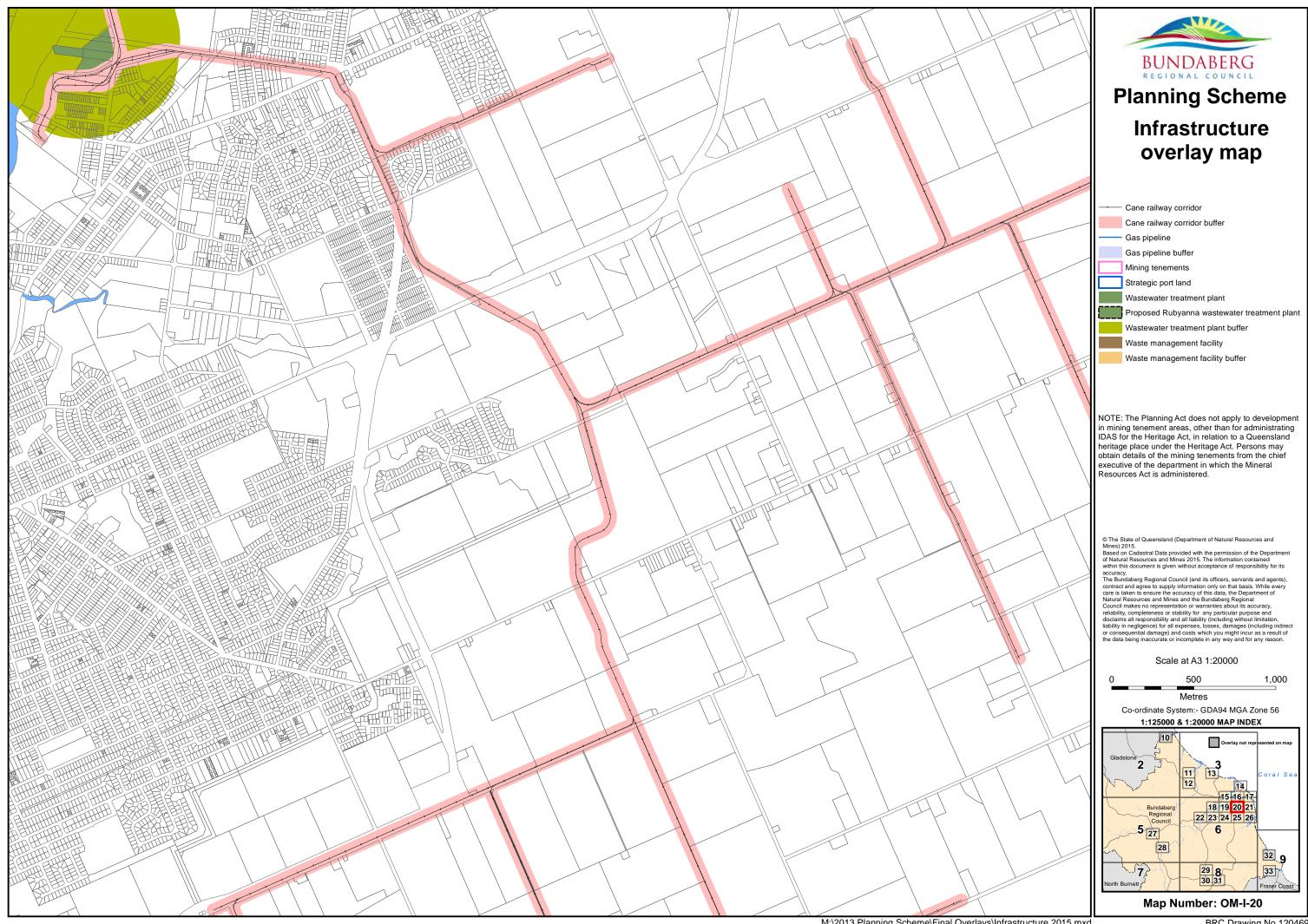


32 9

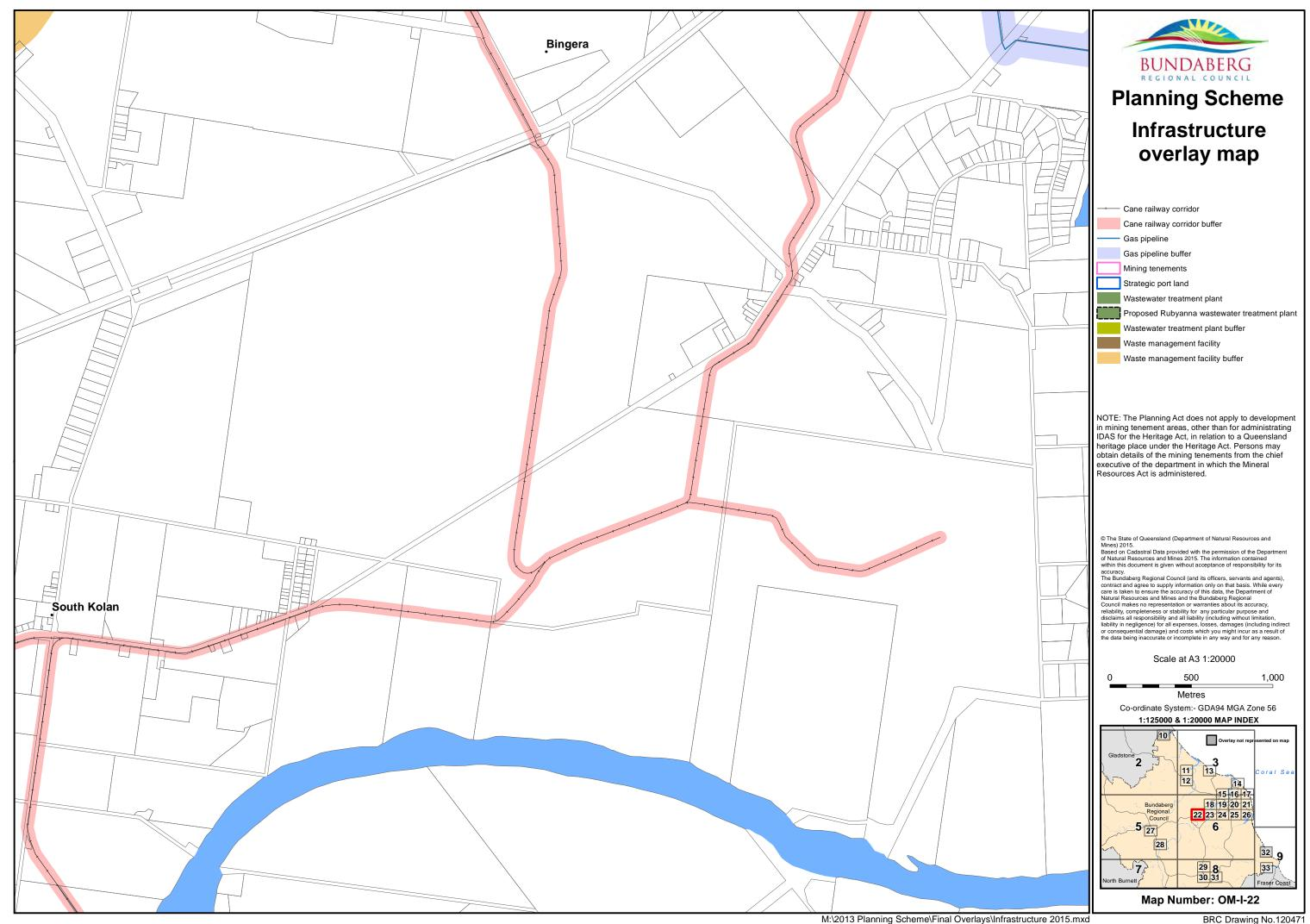
1,000

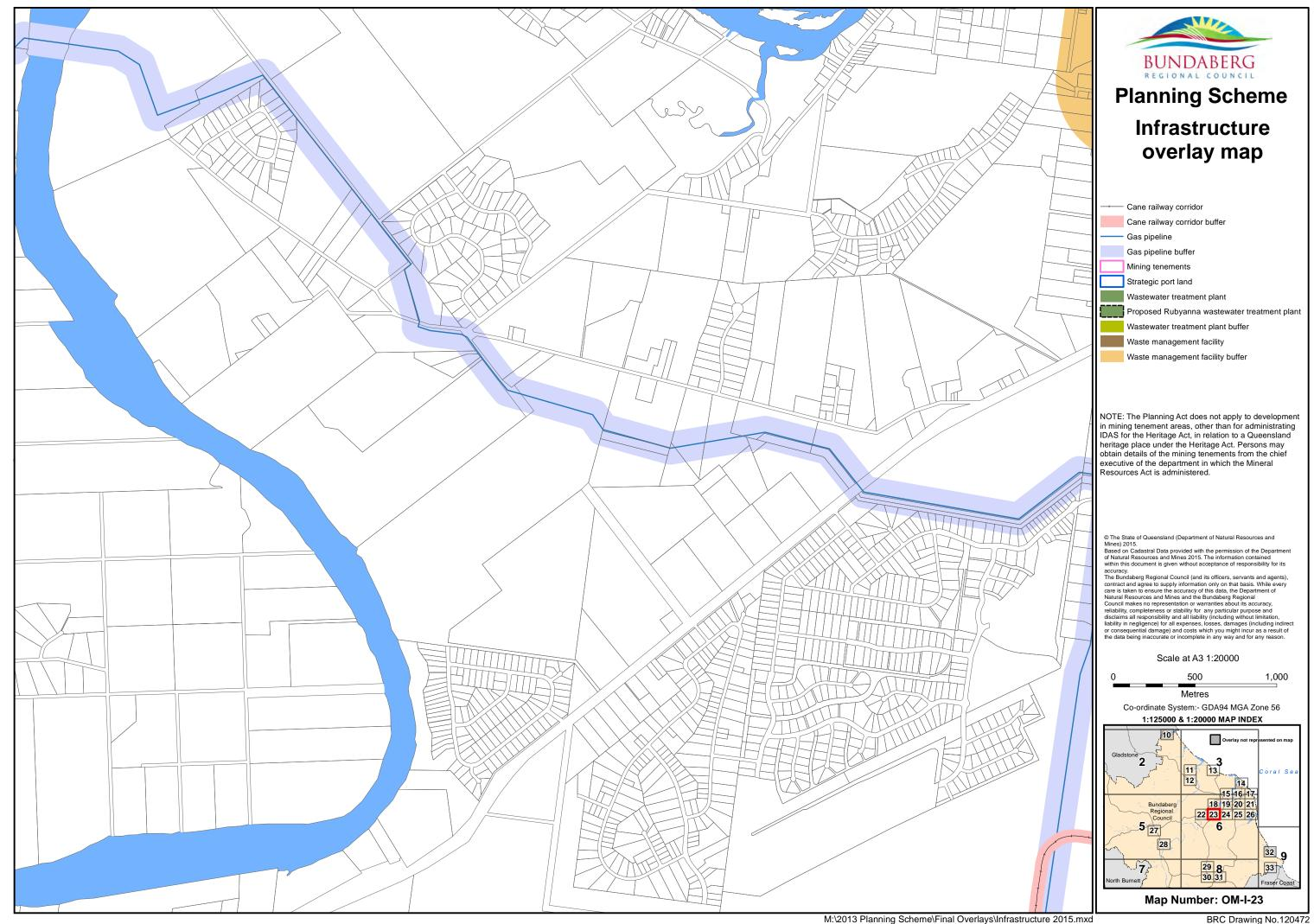




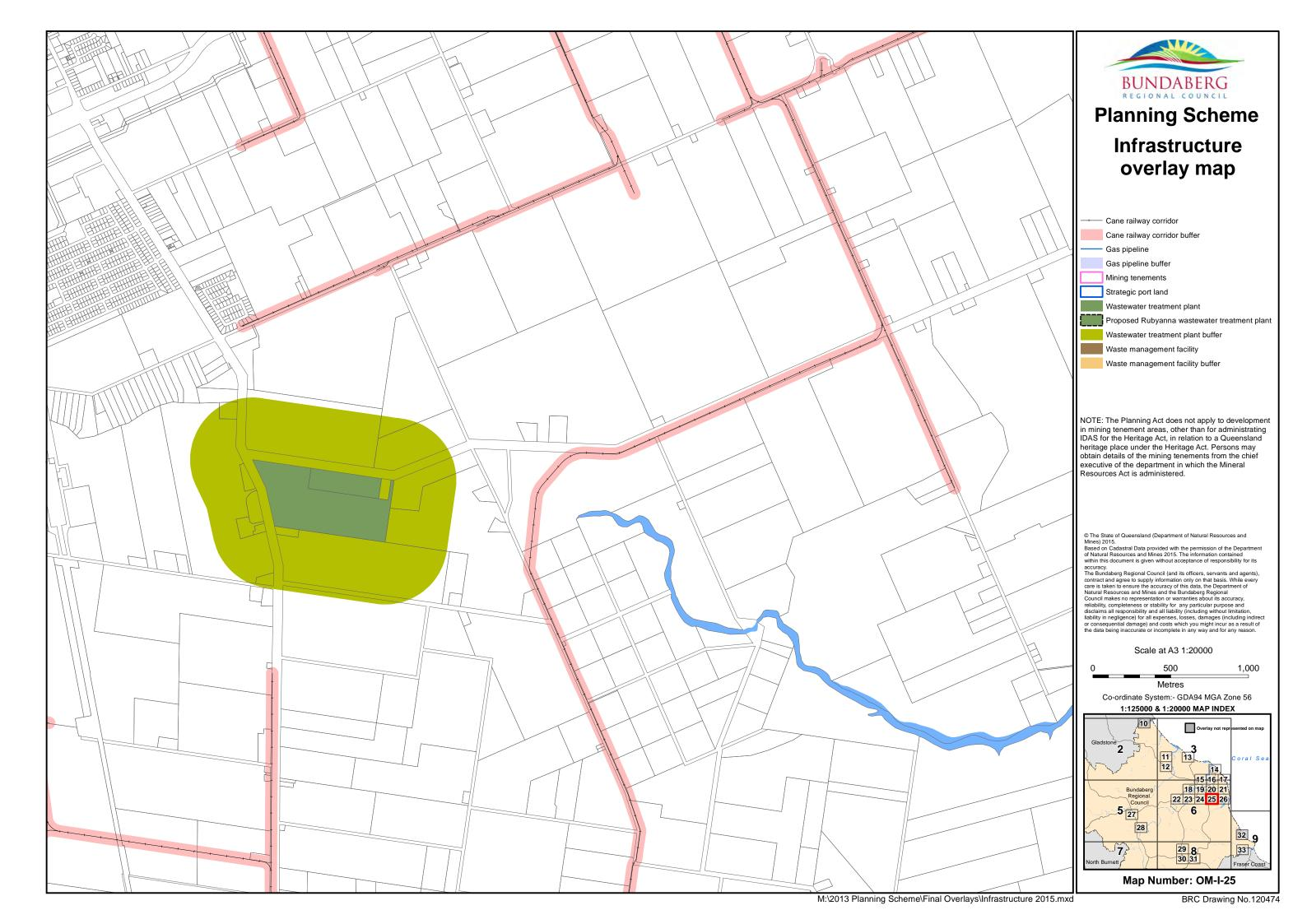


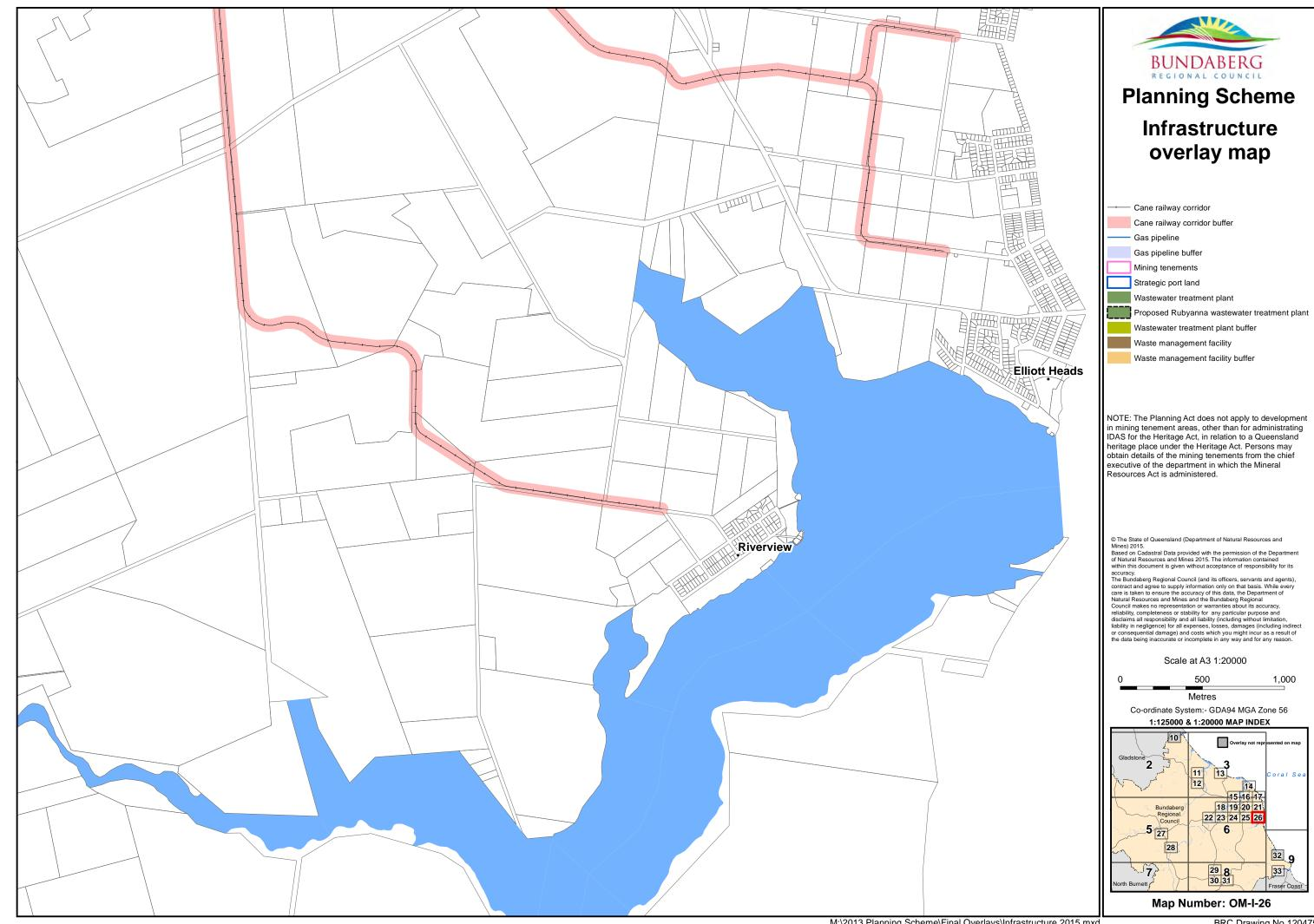


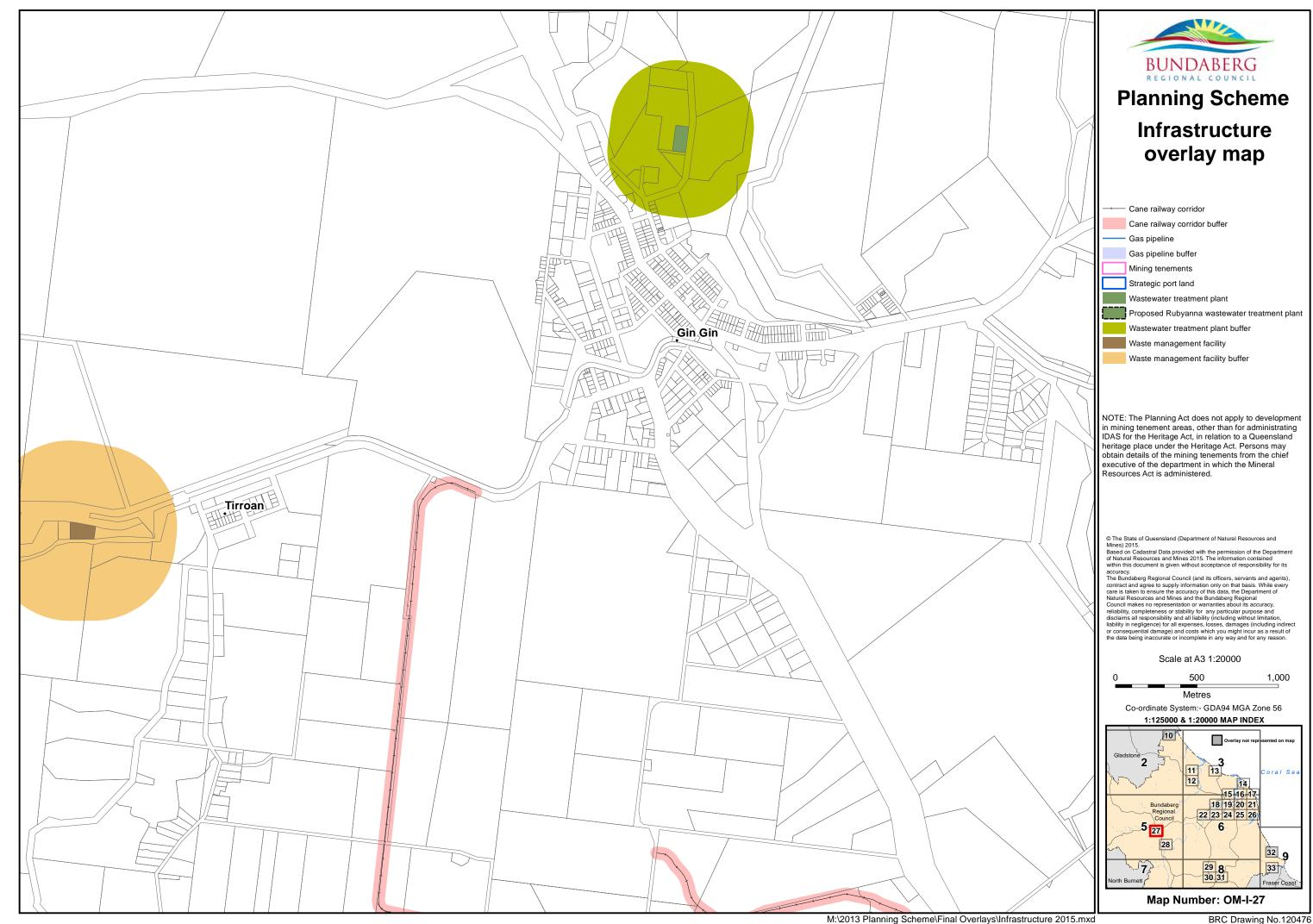


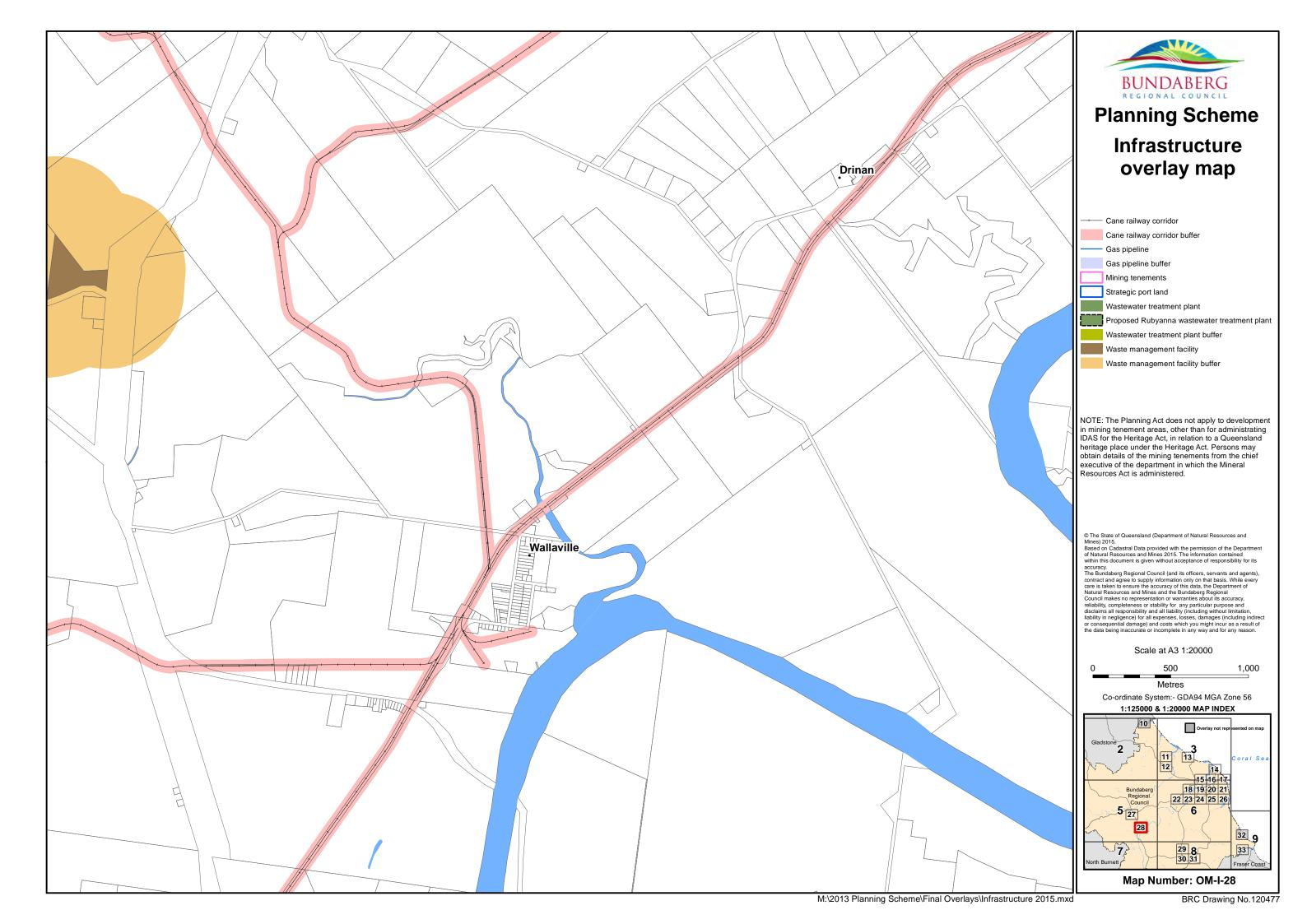


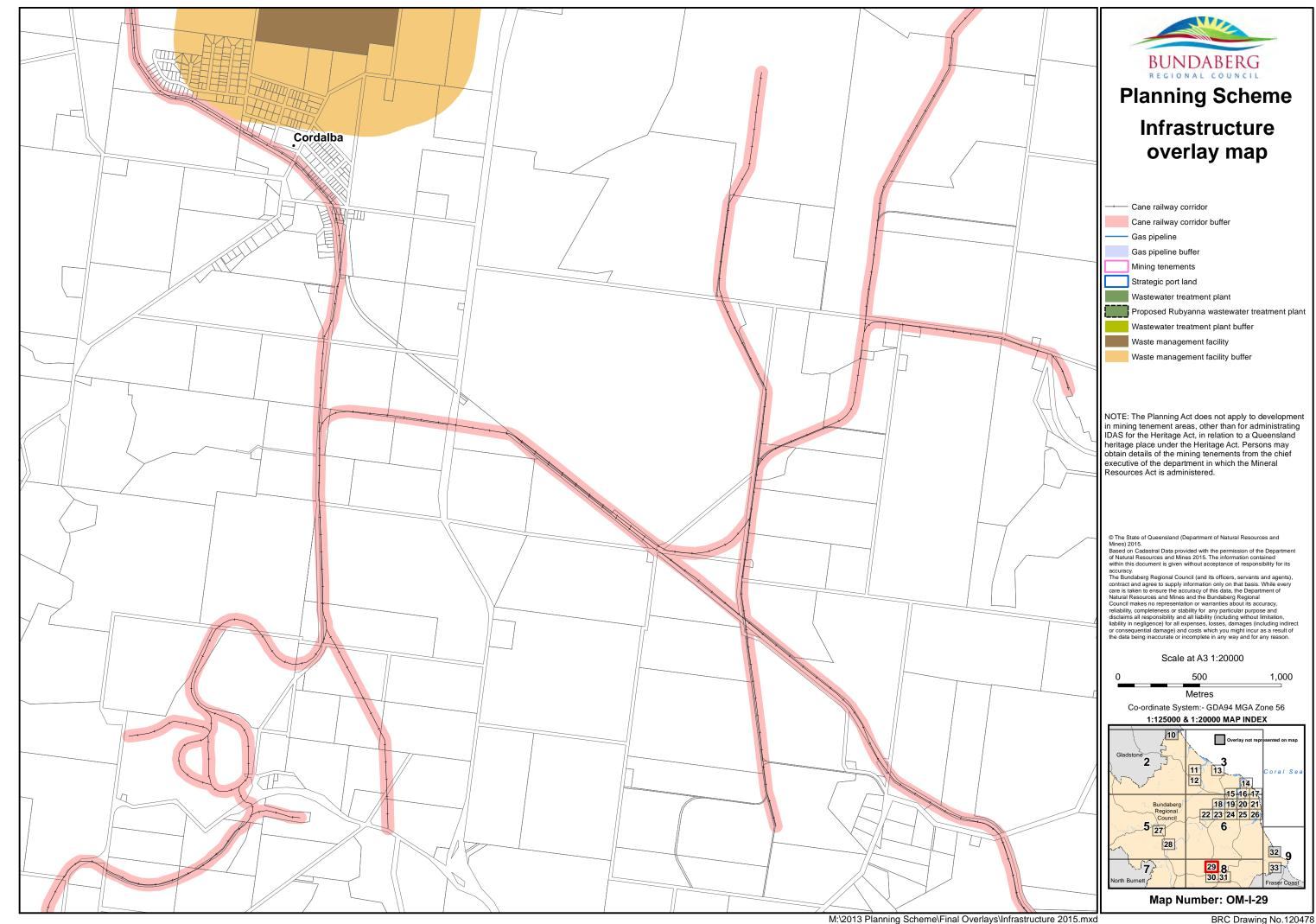






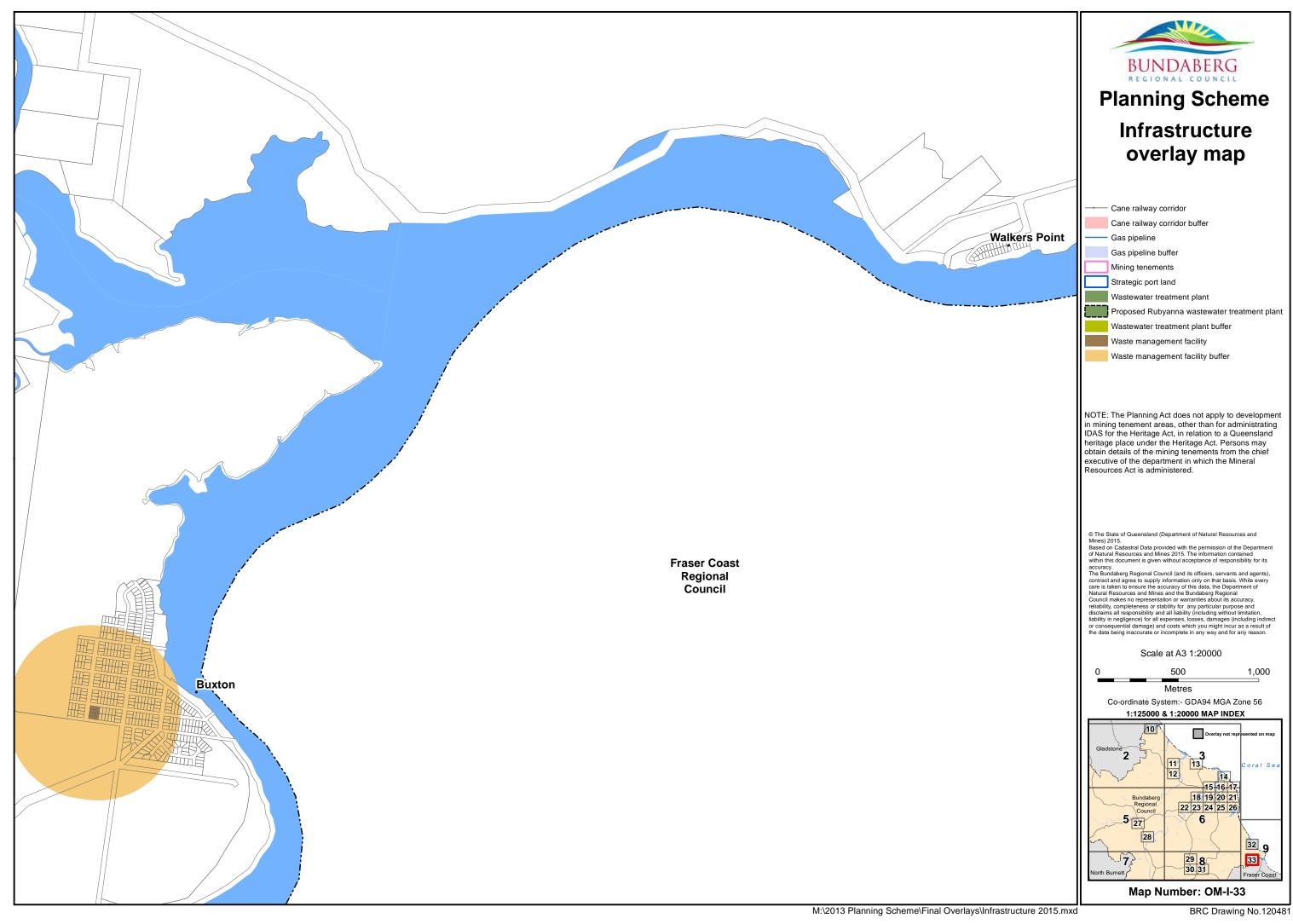


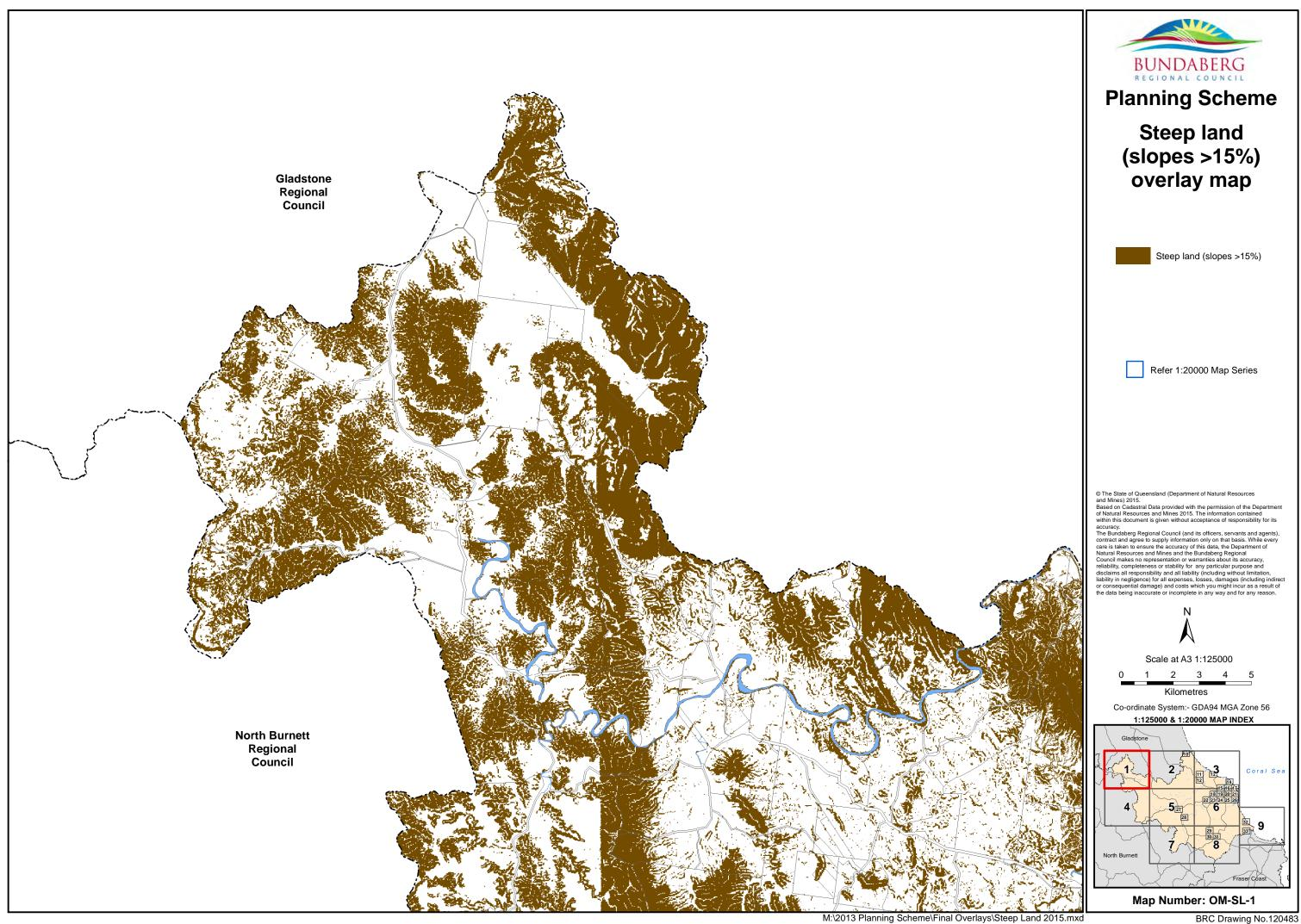


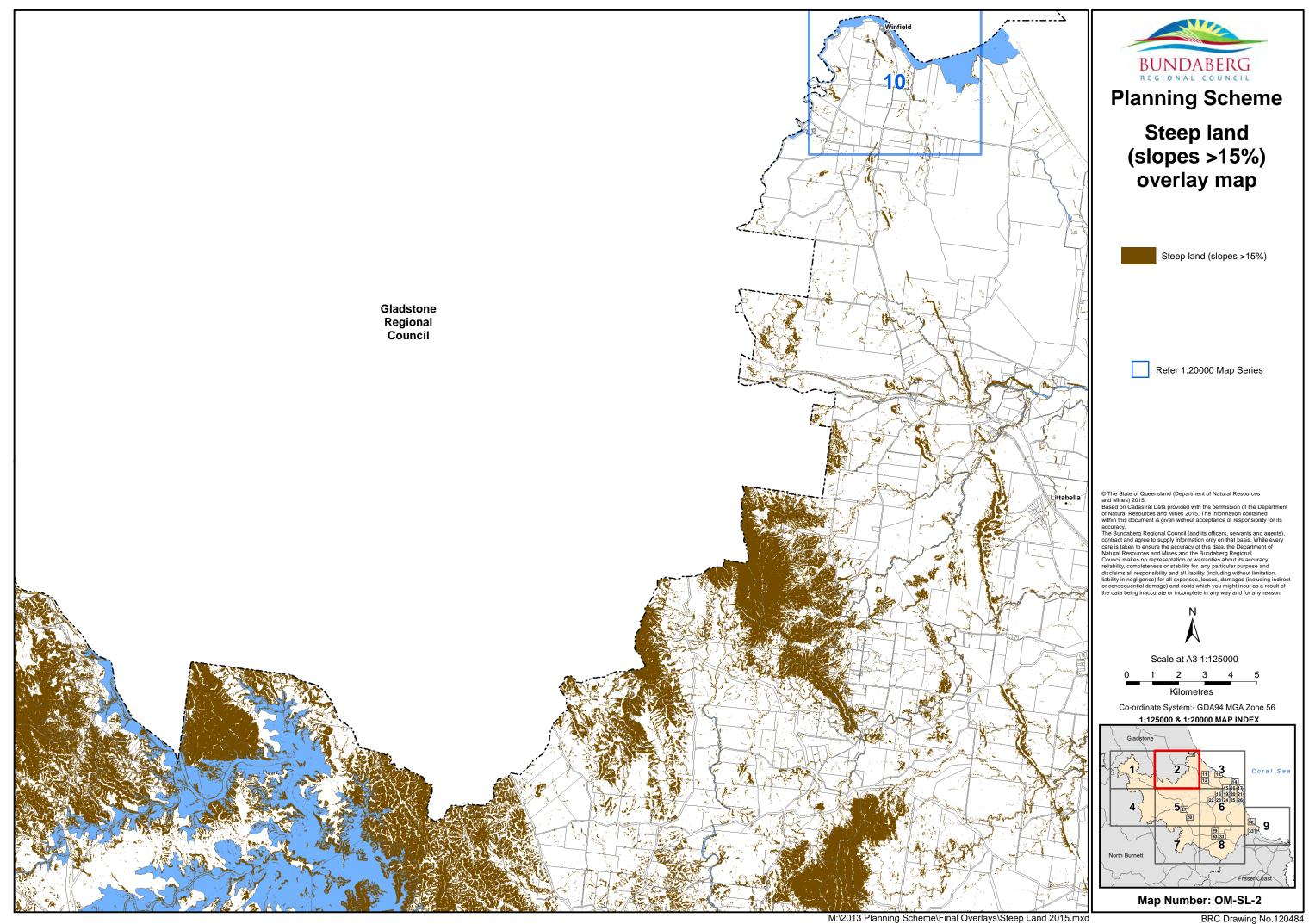




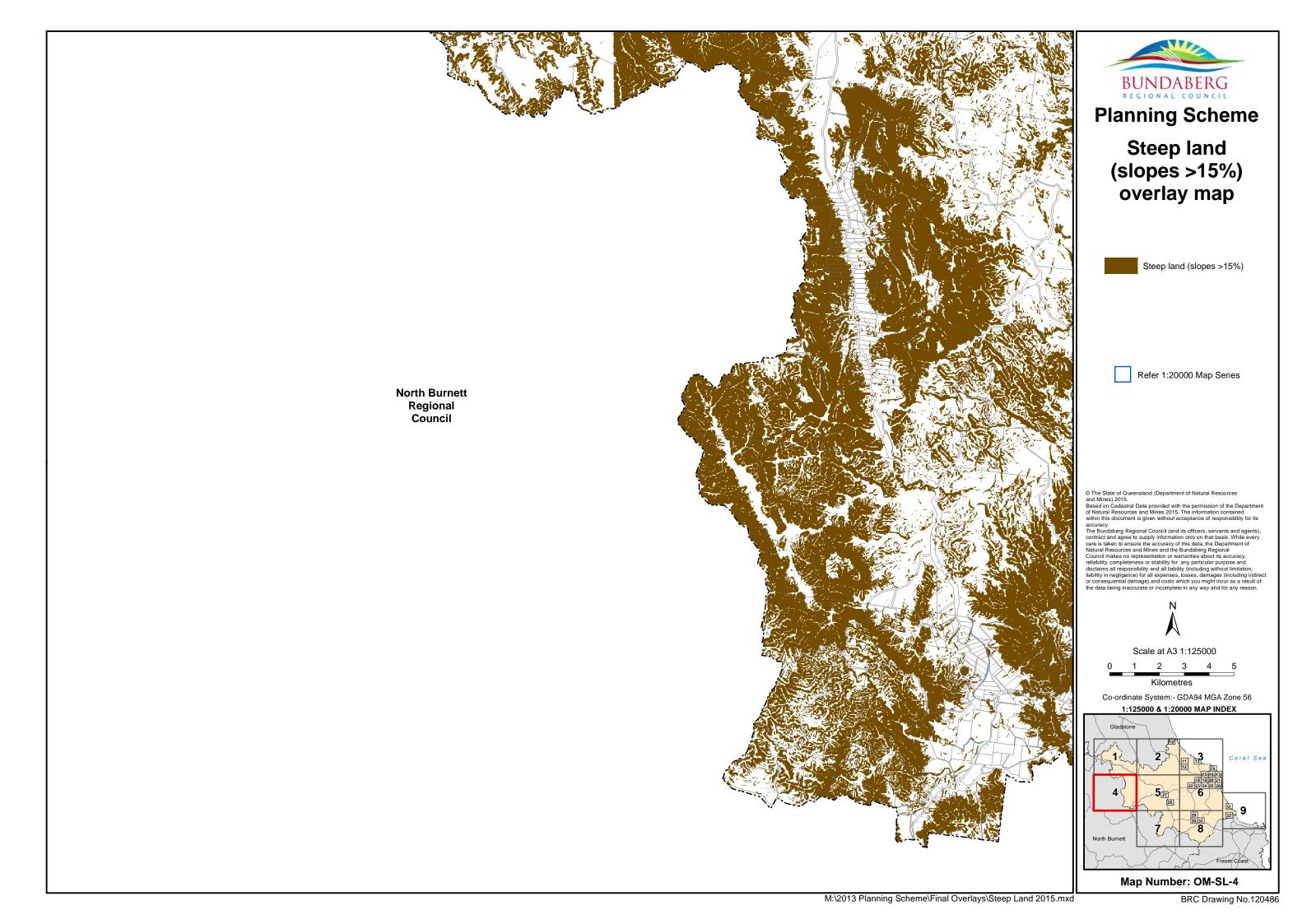


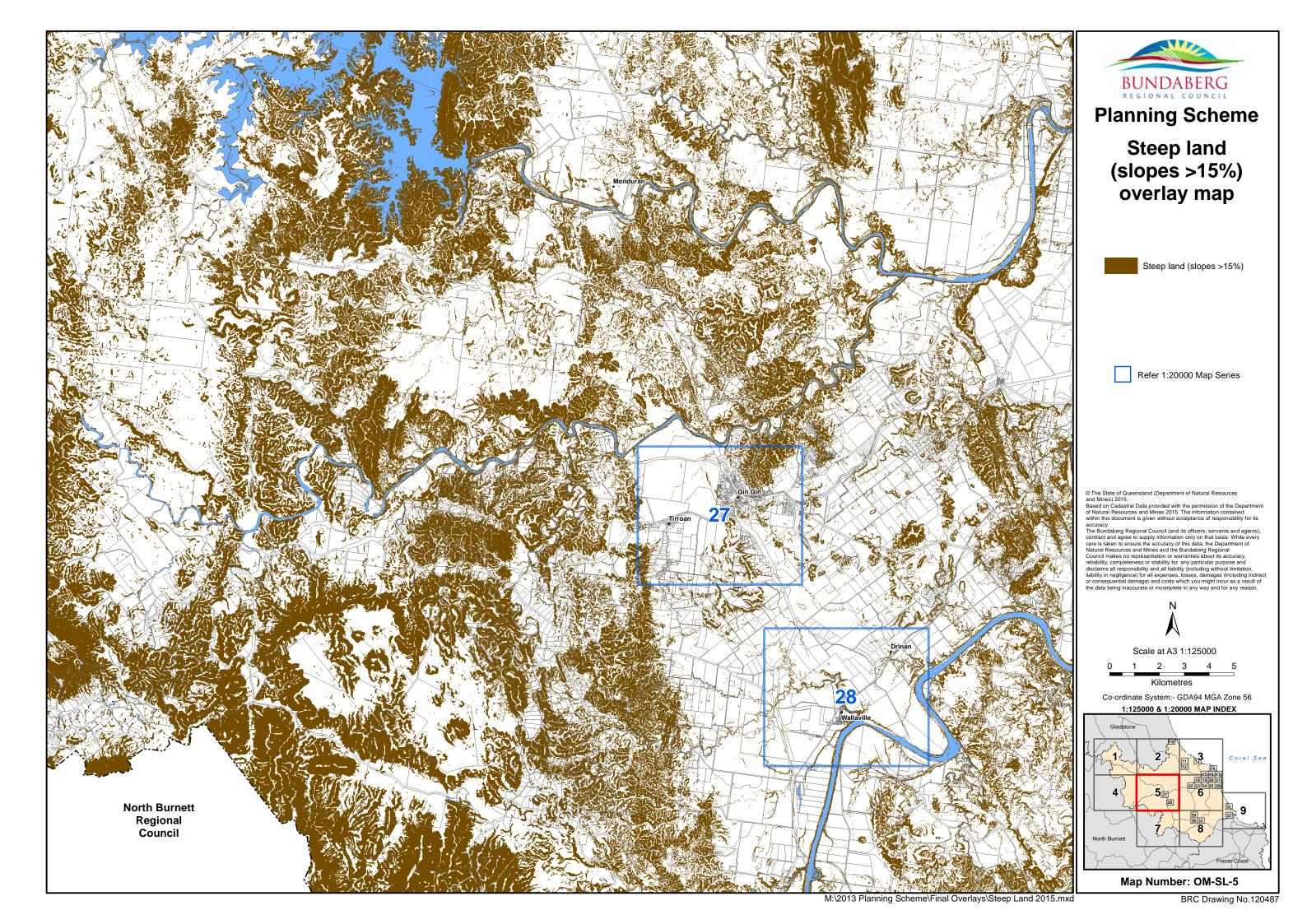


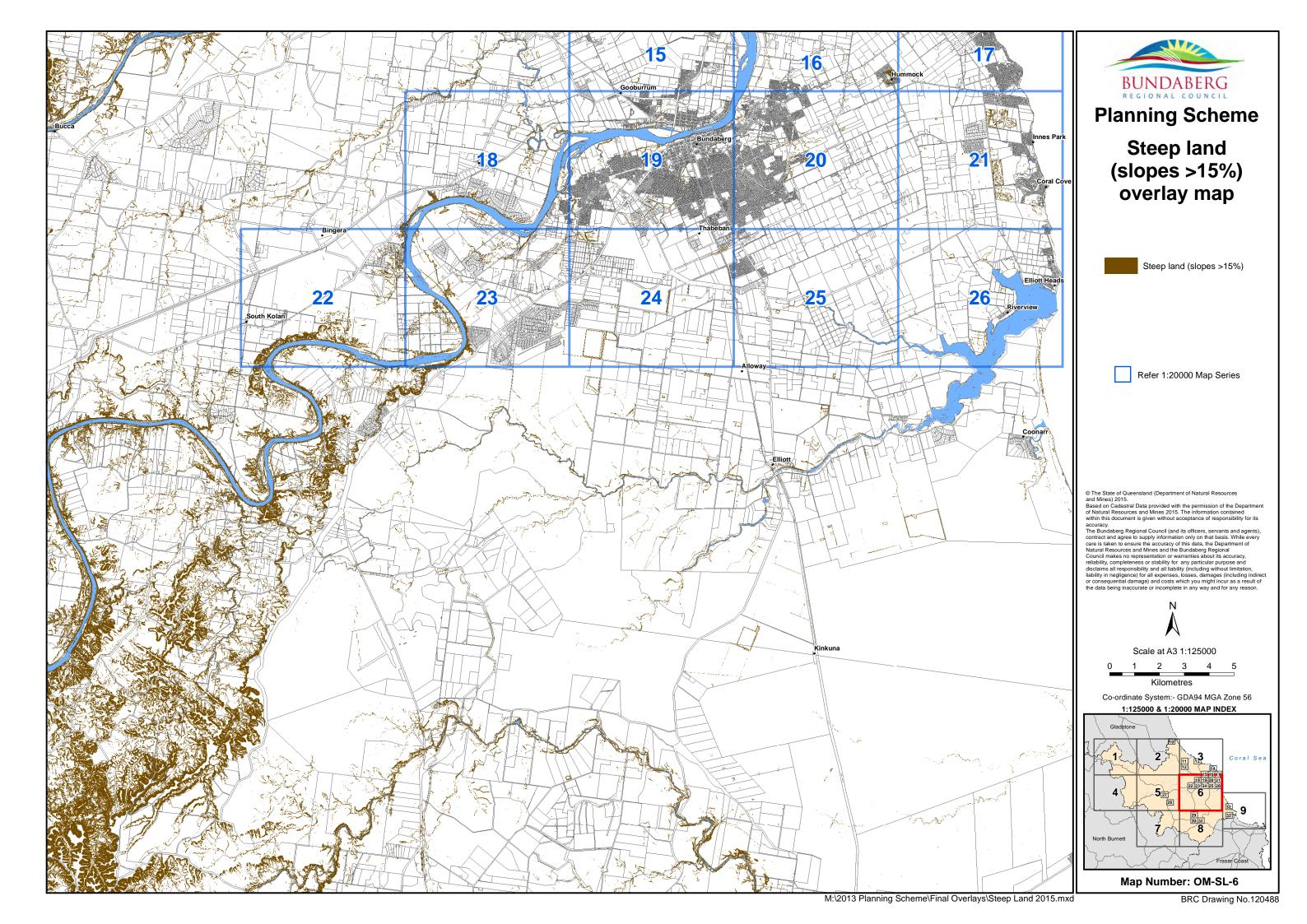


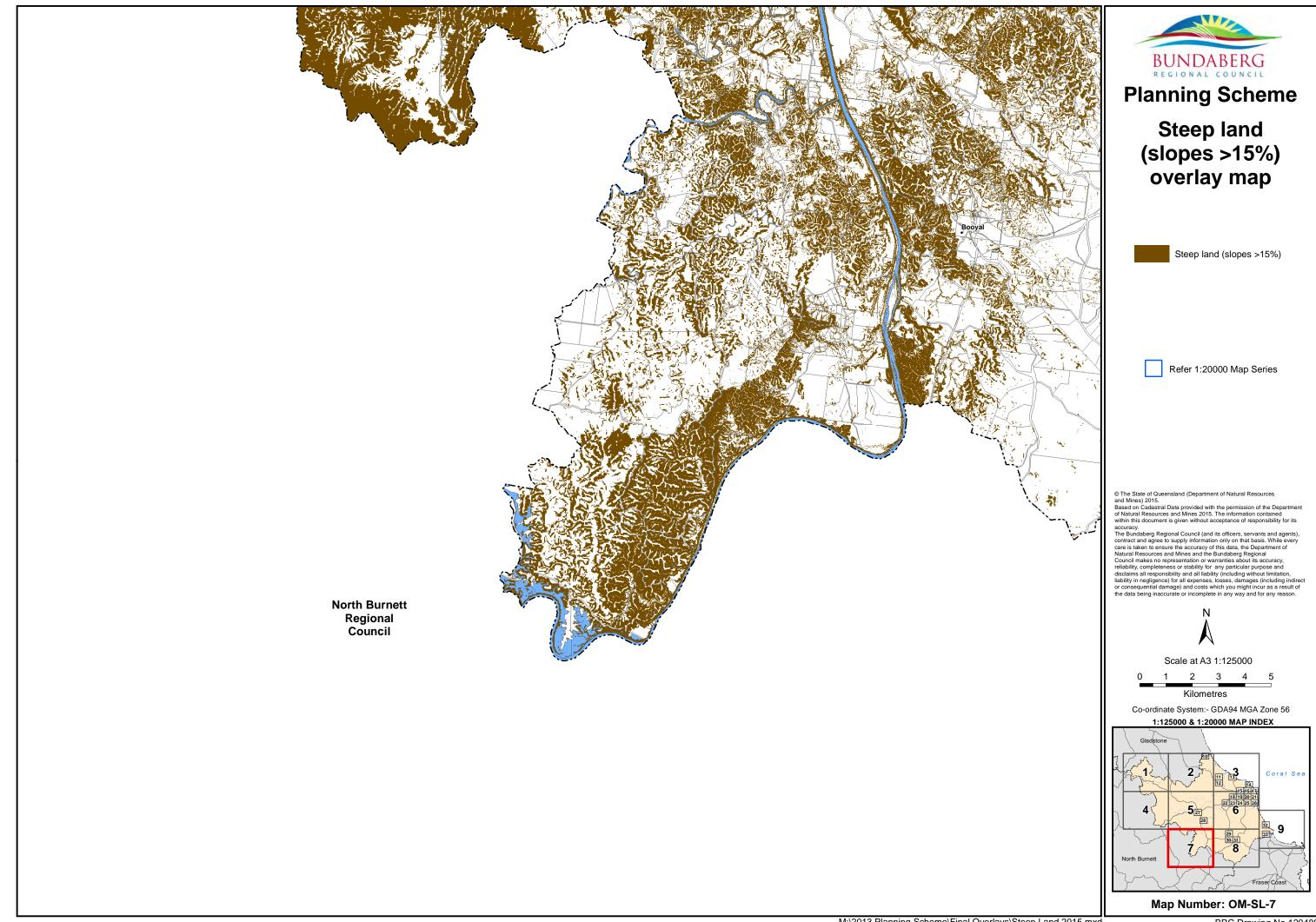


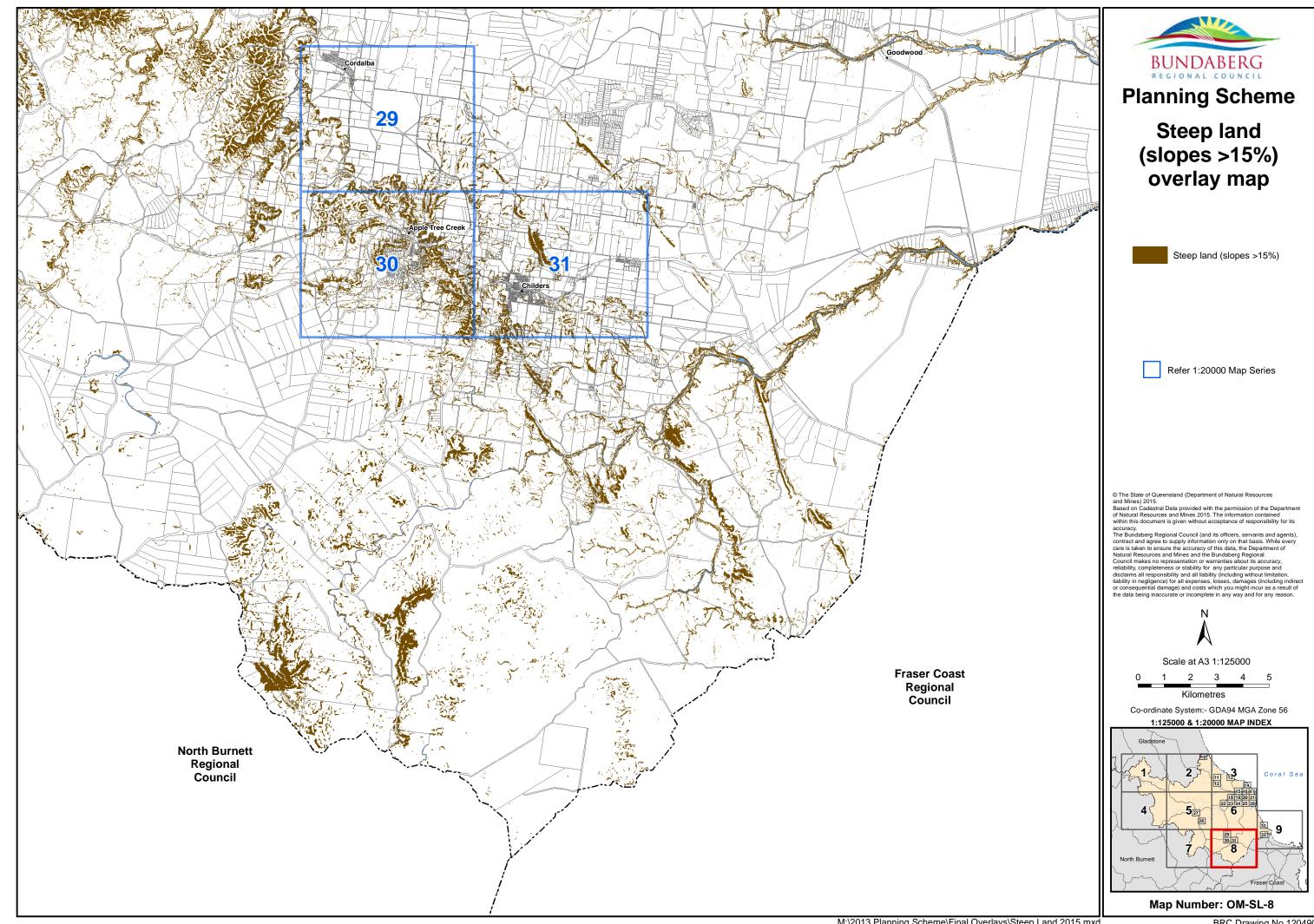


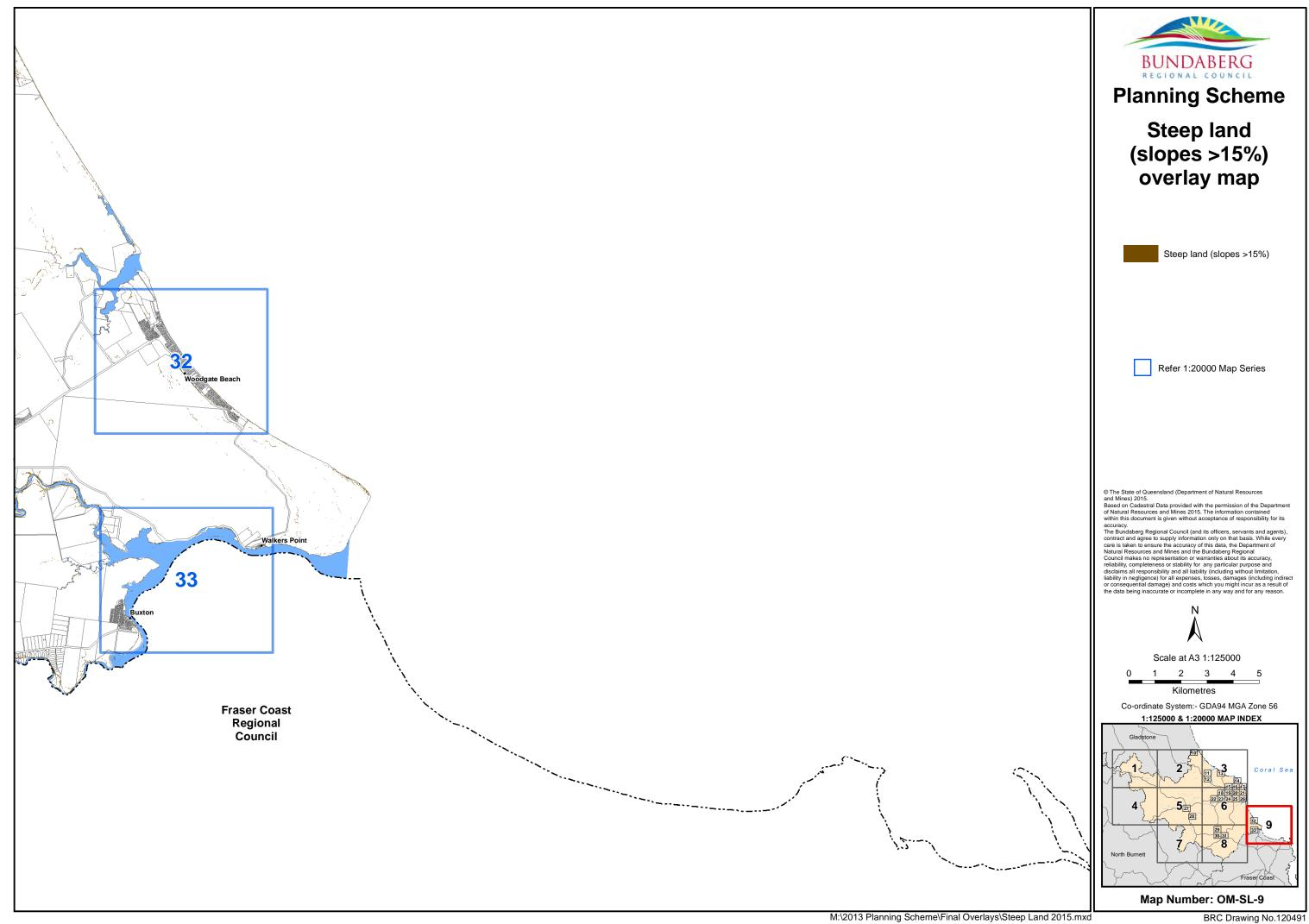
















Planning Scheme

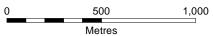
Steep land (slopes >15%) overlay map



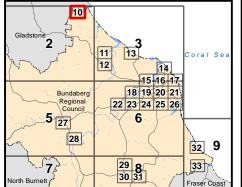
Steep land (slopes >15%)



Scale at A3 1:20000

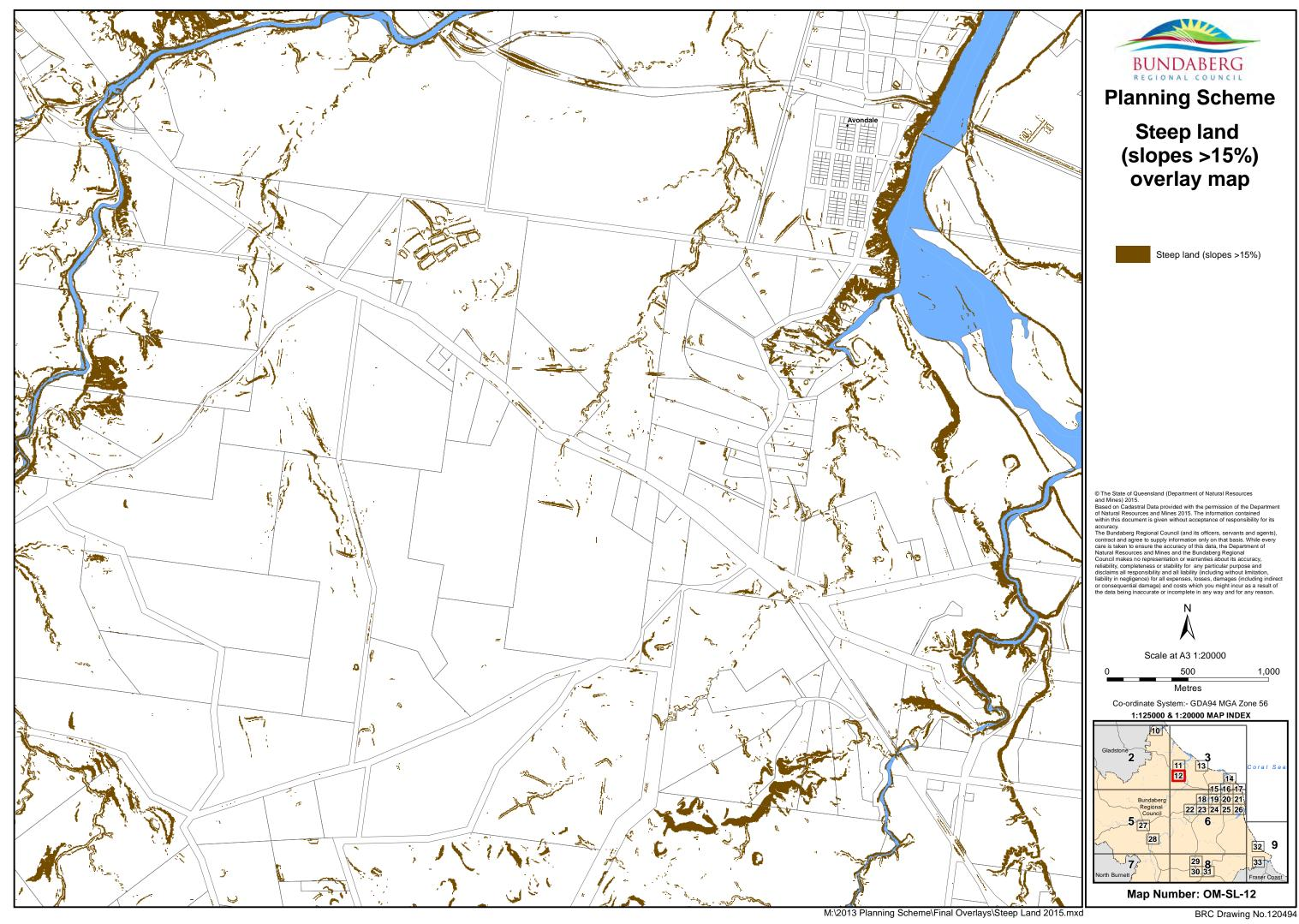


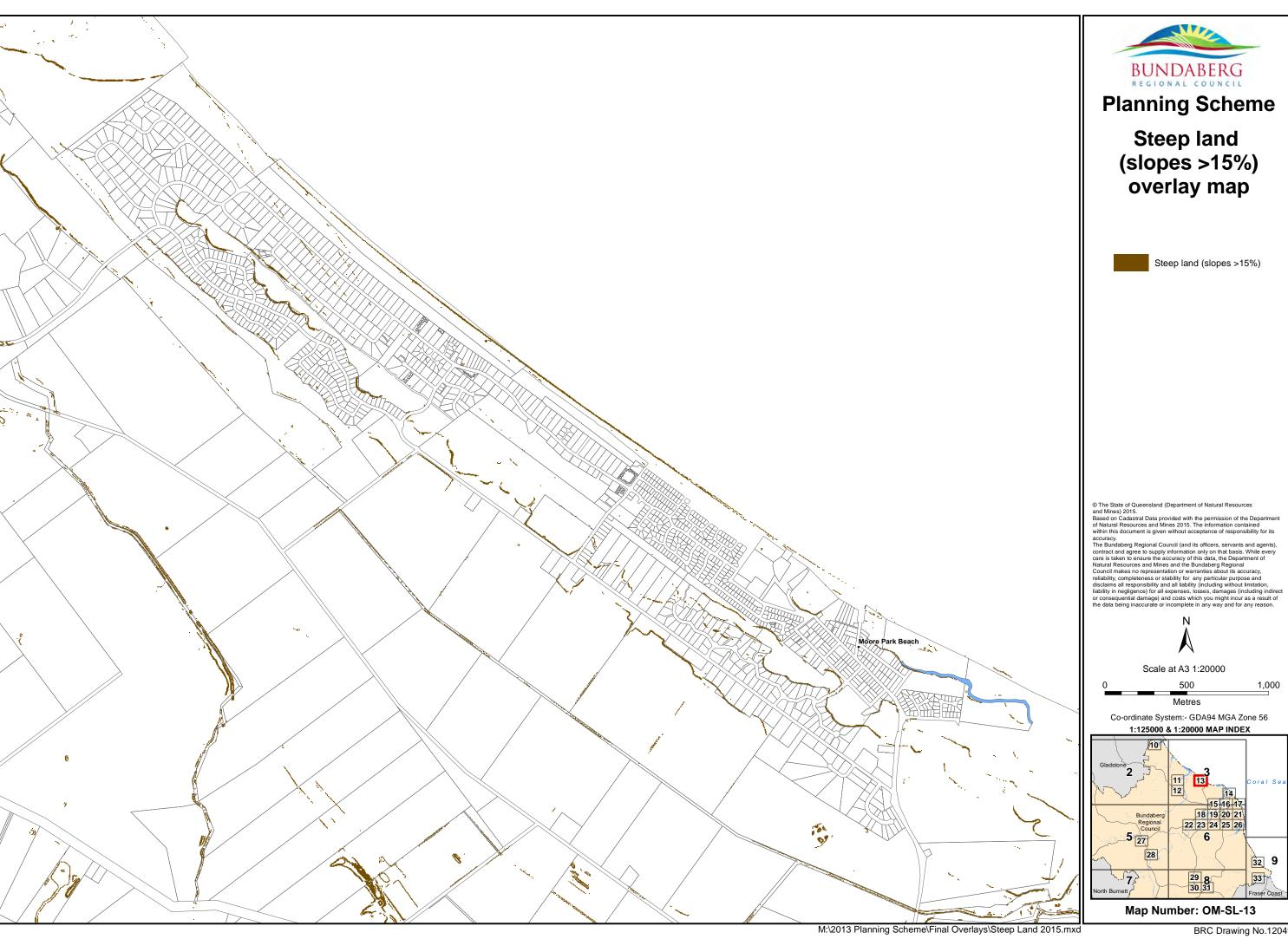
Co-ordinate System:- GDA94 MGA Zone 56 1:125000 & 1:20000 MAP INDEX



Map Number: OM-SL-10



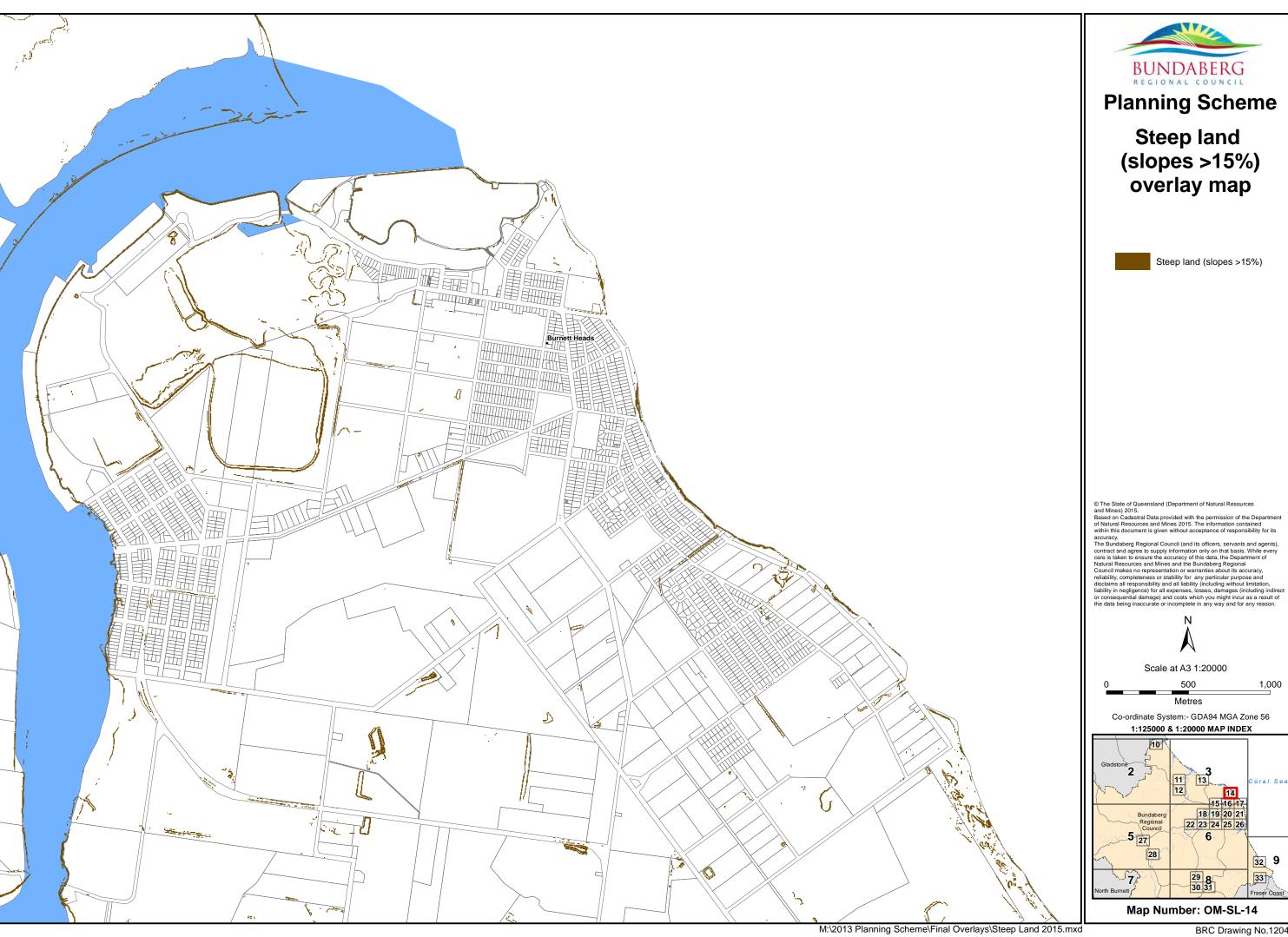




32 9

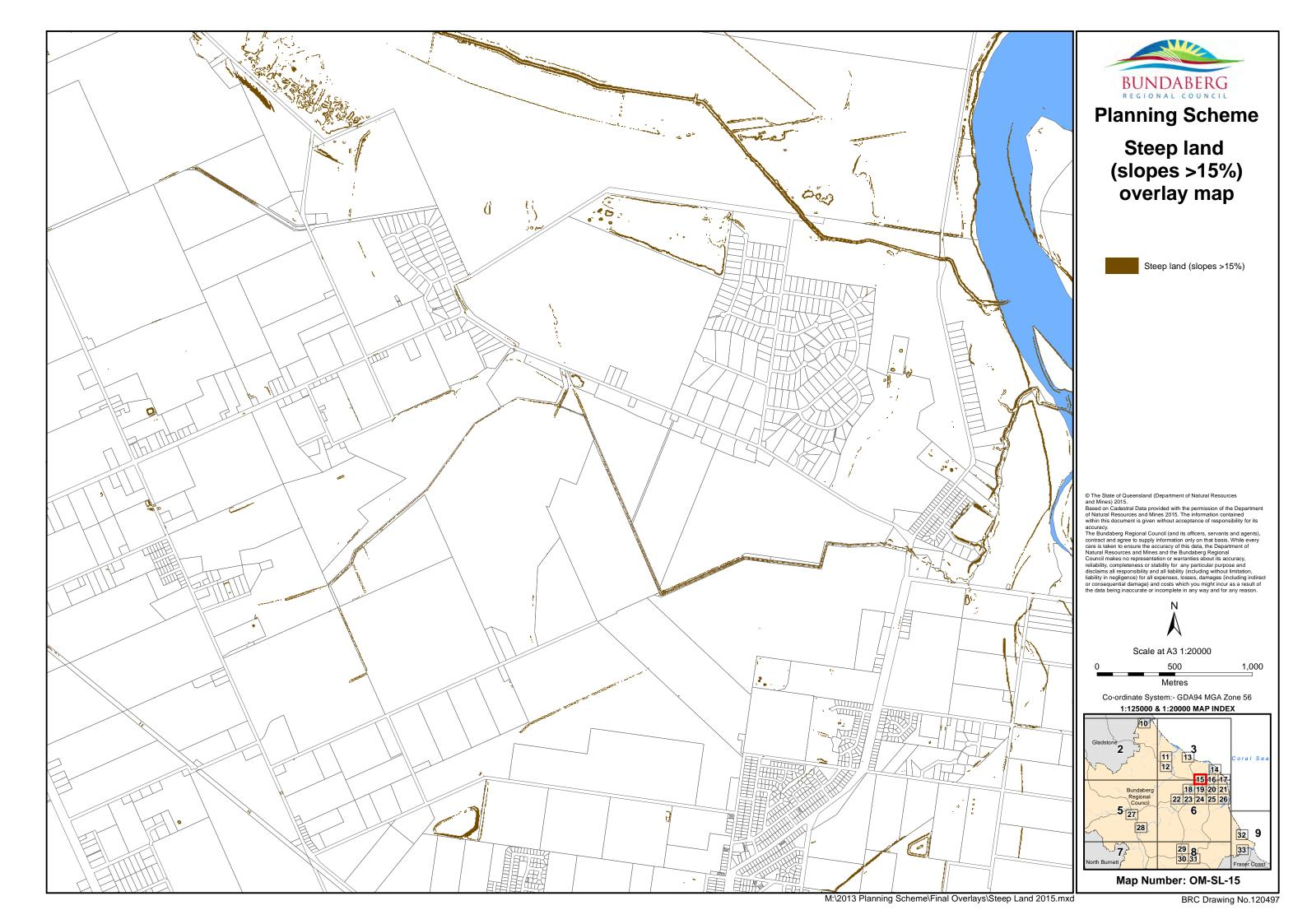
33

1,000



32 9 33

1,000









Planning Scheme

Steep land (slopes >15%) overlay map

Steep land (slopes >15%)

© The State of Queensland (Department of Natural Resources and Mines) 2015


Based on Cadastral Data provided with the permission of the Departr of Natural Resources and Mines 2015. The information contained within this decument is given without accordance of proposibility for

within this document is given without acceptance or responsibility for its accuracy.

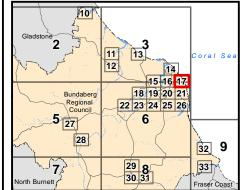
The Bundaberg Regional Council (and its officers, servants and agents), contract and agree to supply information only on that basis. While every care is taken to ensure the accuracy of this data, the Department of Natural Resources and Mines and the Bundaberg Regional Council makes no representation or warranties about its accuracy, reliability, completeness or stability for any particular purpose and disclaims all responsibility and all liability (including without limitation, liability in engligence) for all expenses, losses, damages (including indirect or consequential damage) and costs which you might incur as a result of the data being inaccurate or incomplete in any way and for any reason.



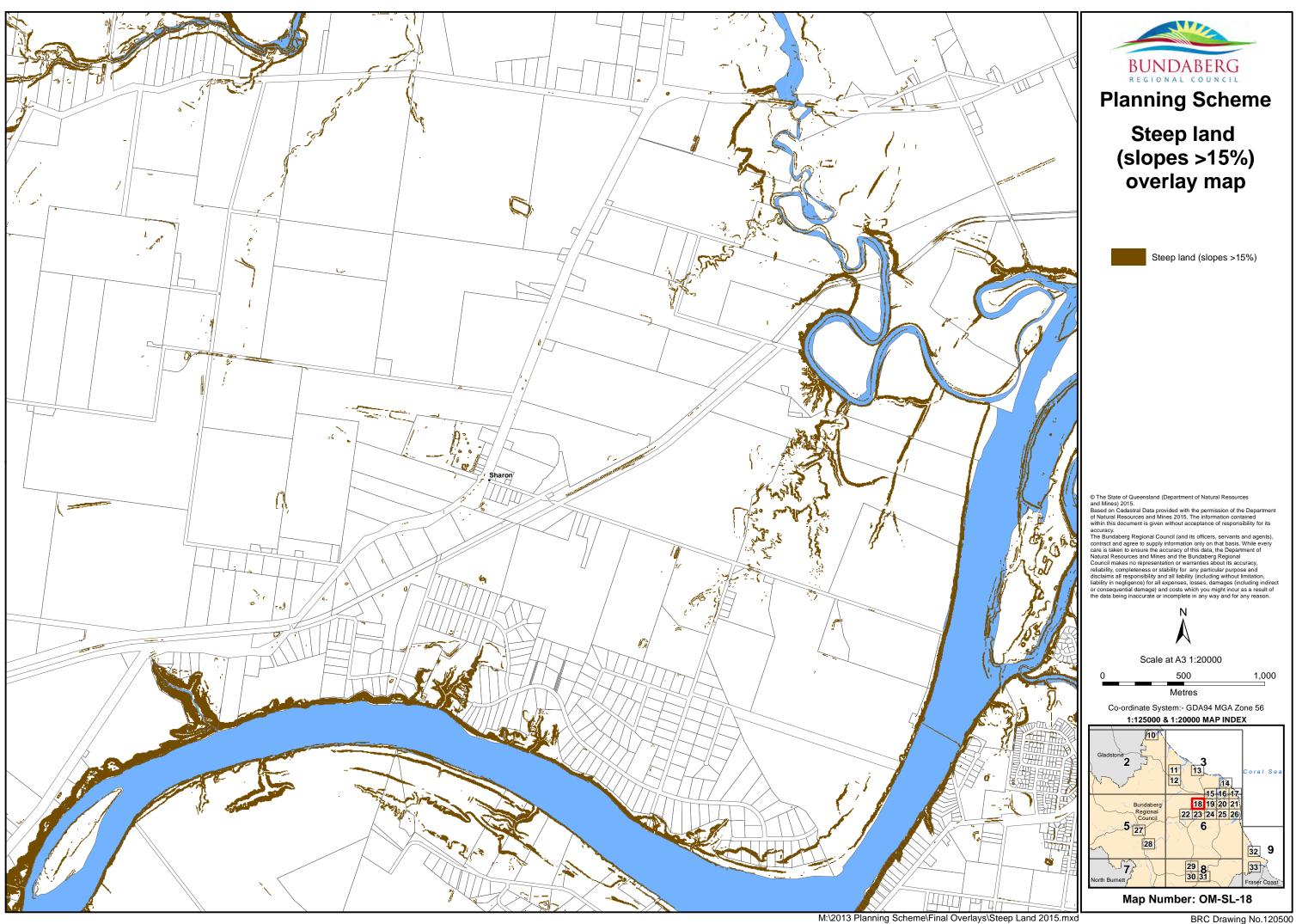
Scale at A3 1:20000

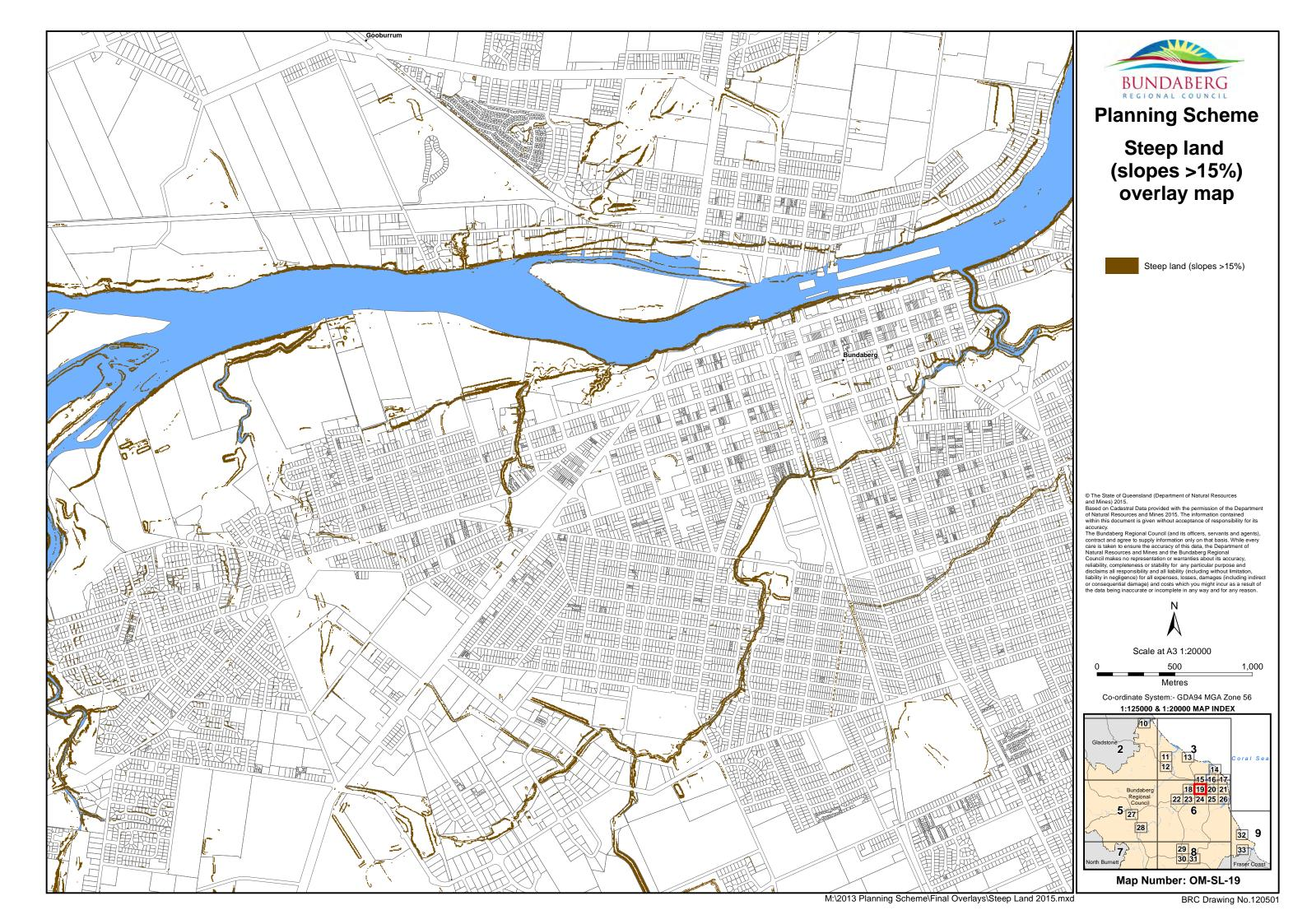


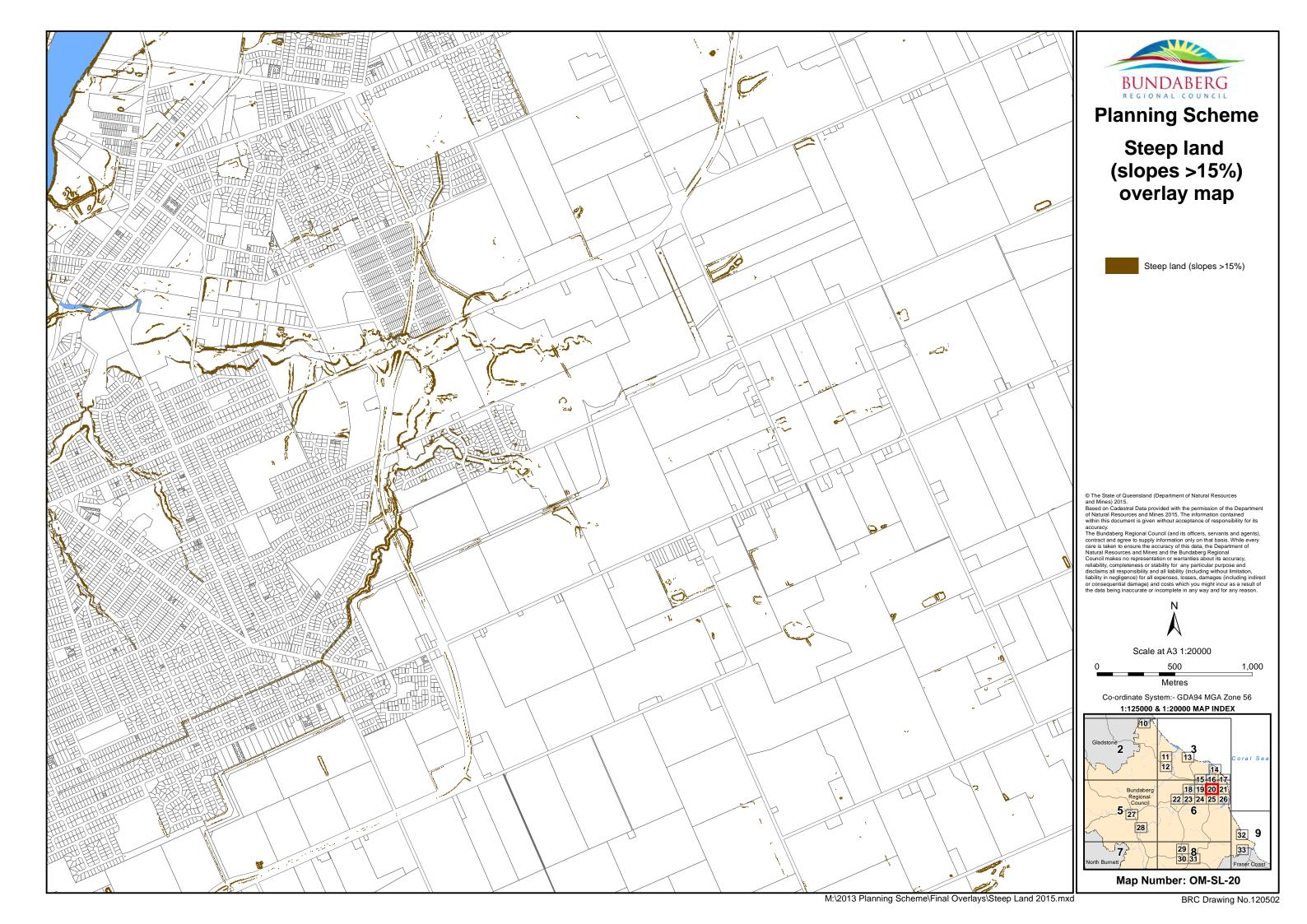
Co-ordinate System:- GDA94 MGA Zone 56 1:125000 & 1:20000 MAP INDEX



Map Number: OM-SL-17

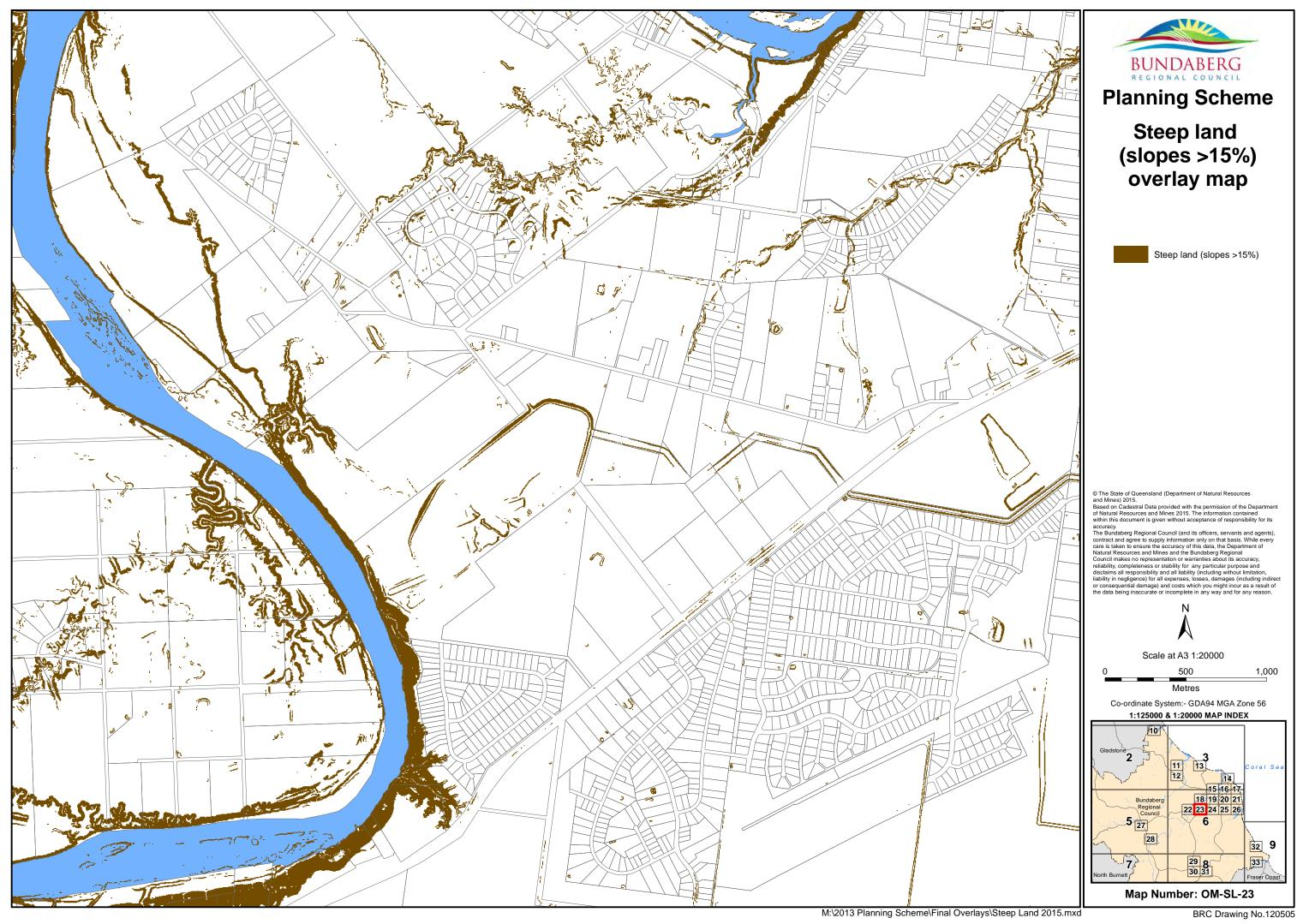






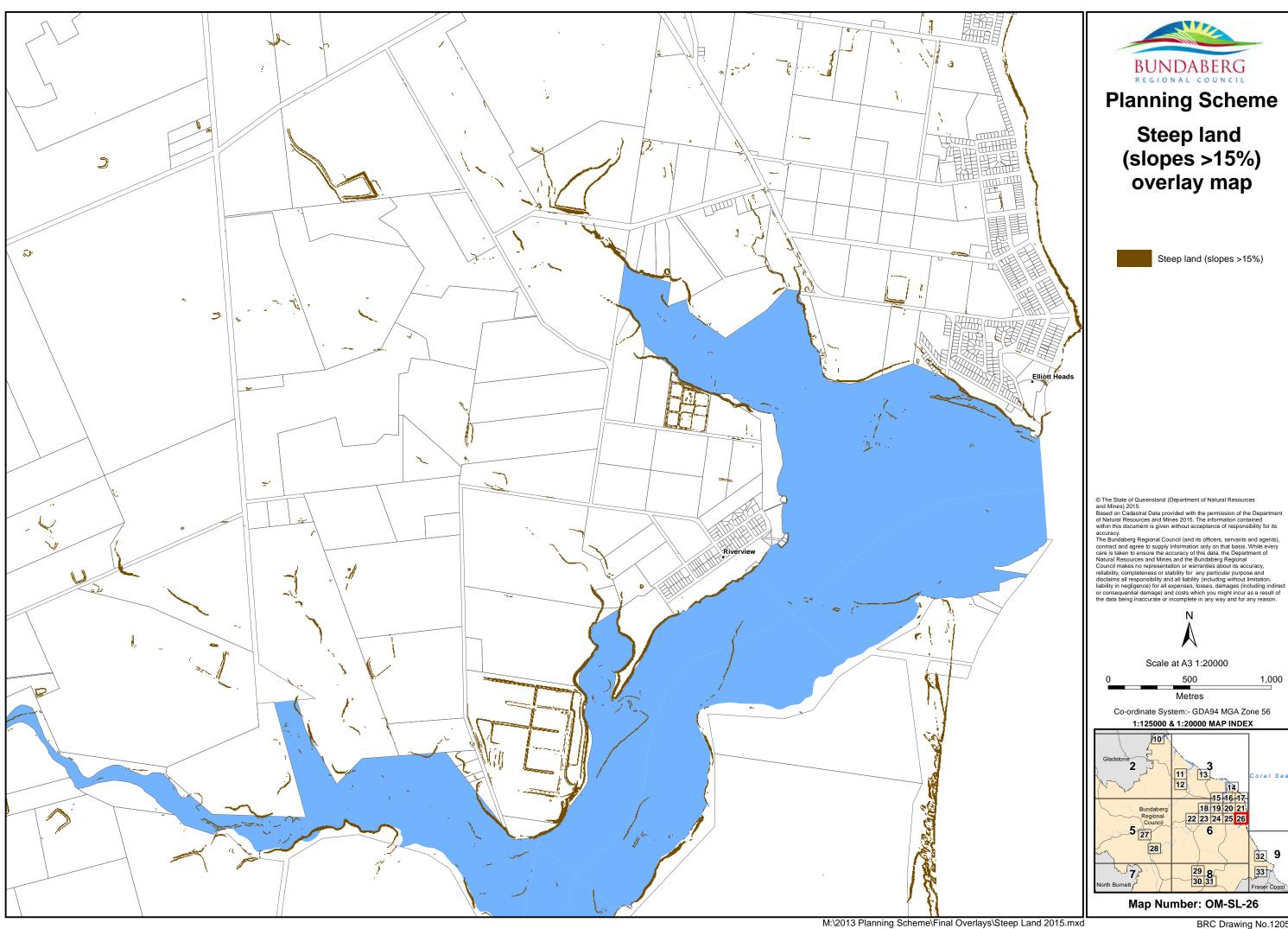






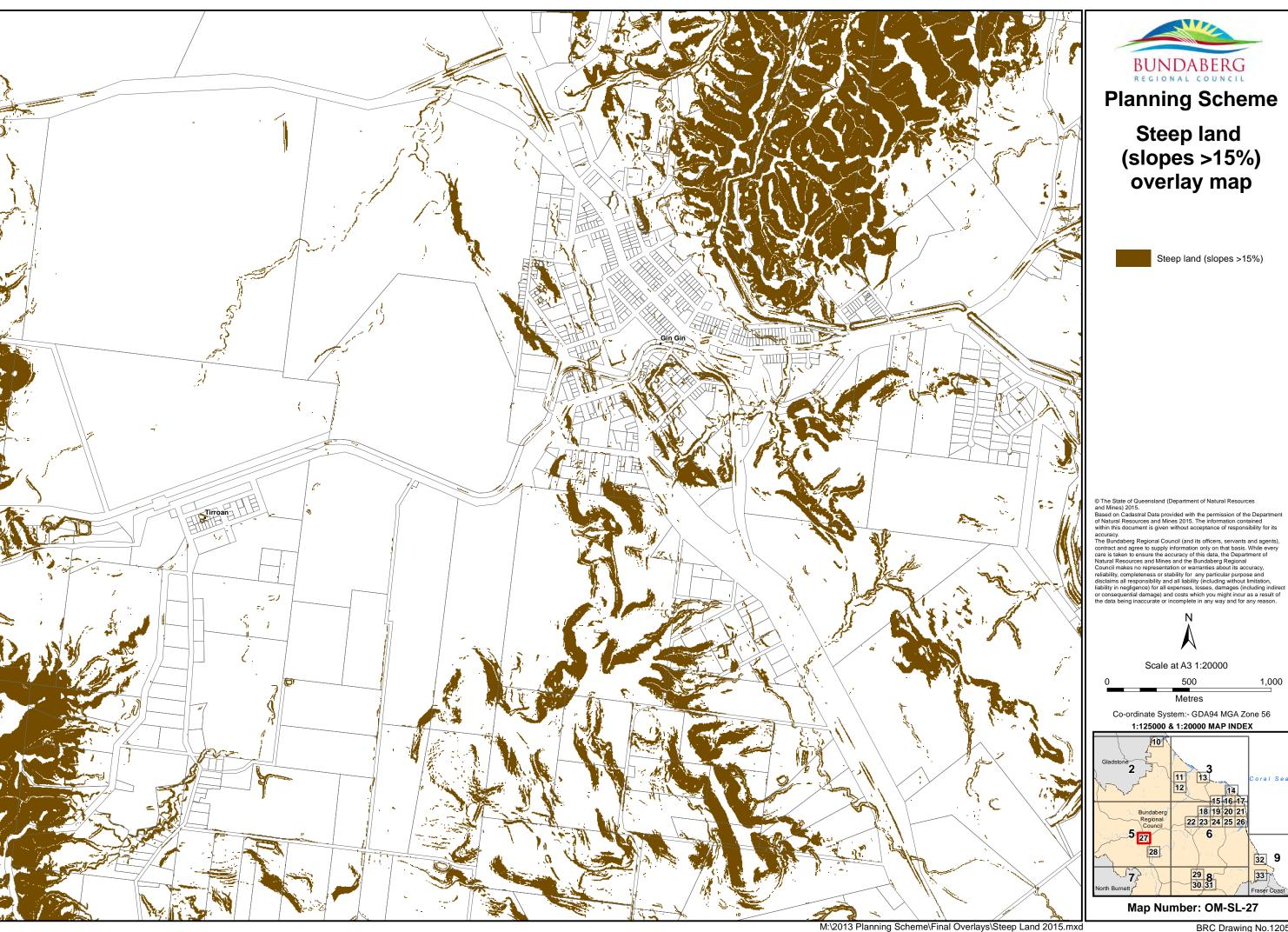




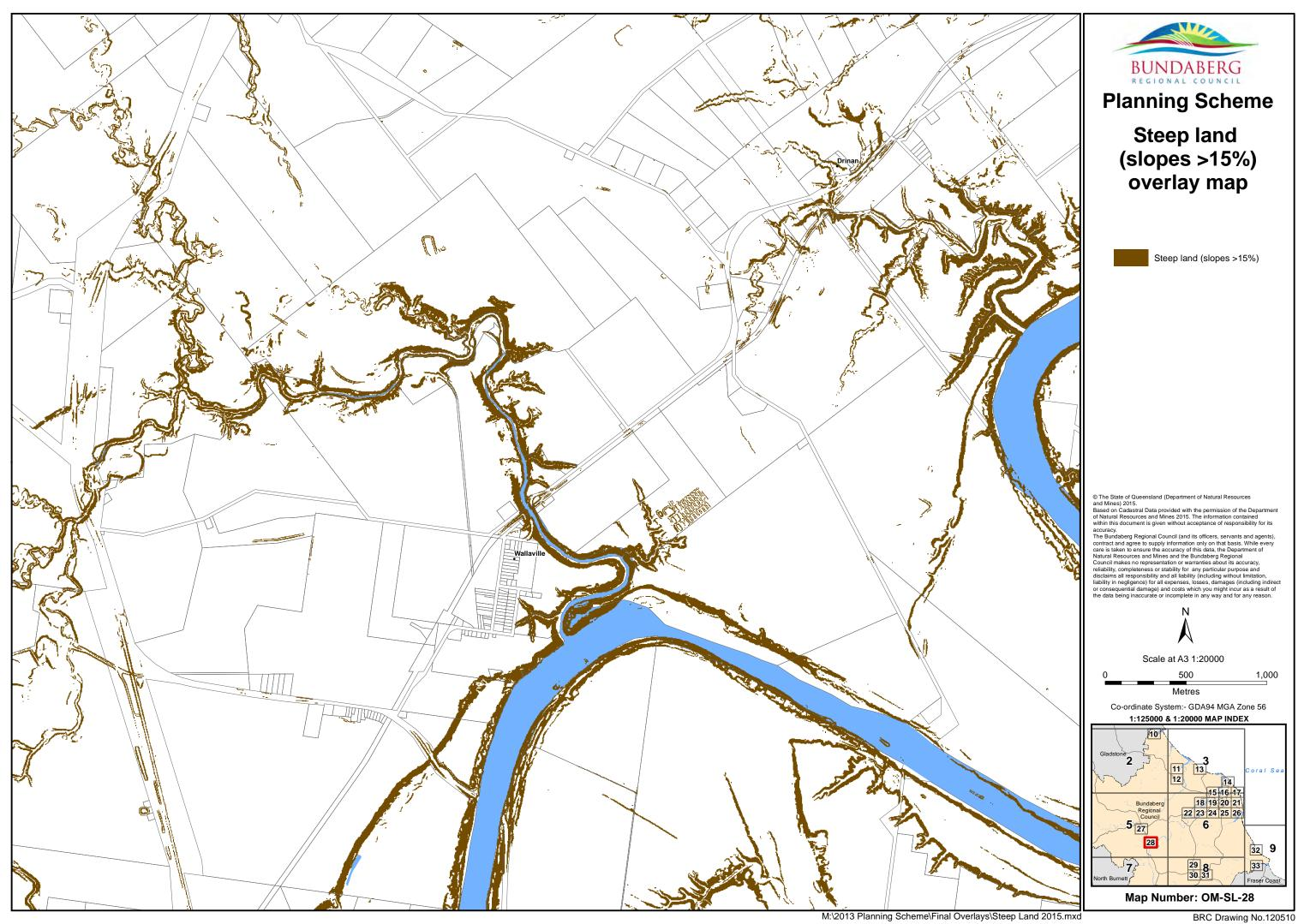


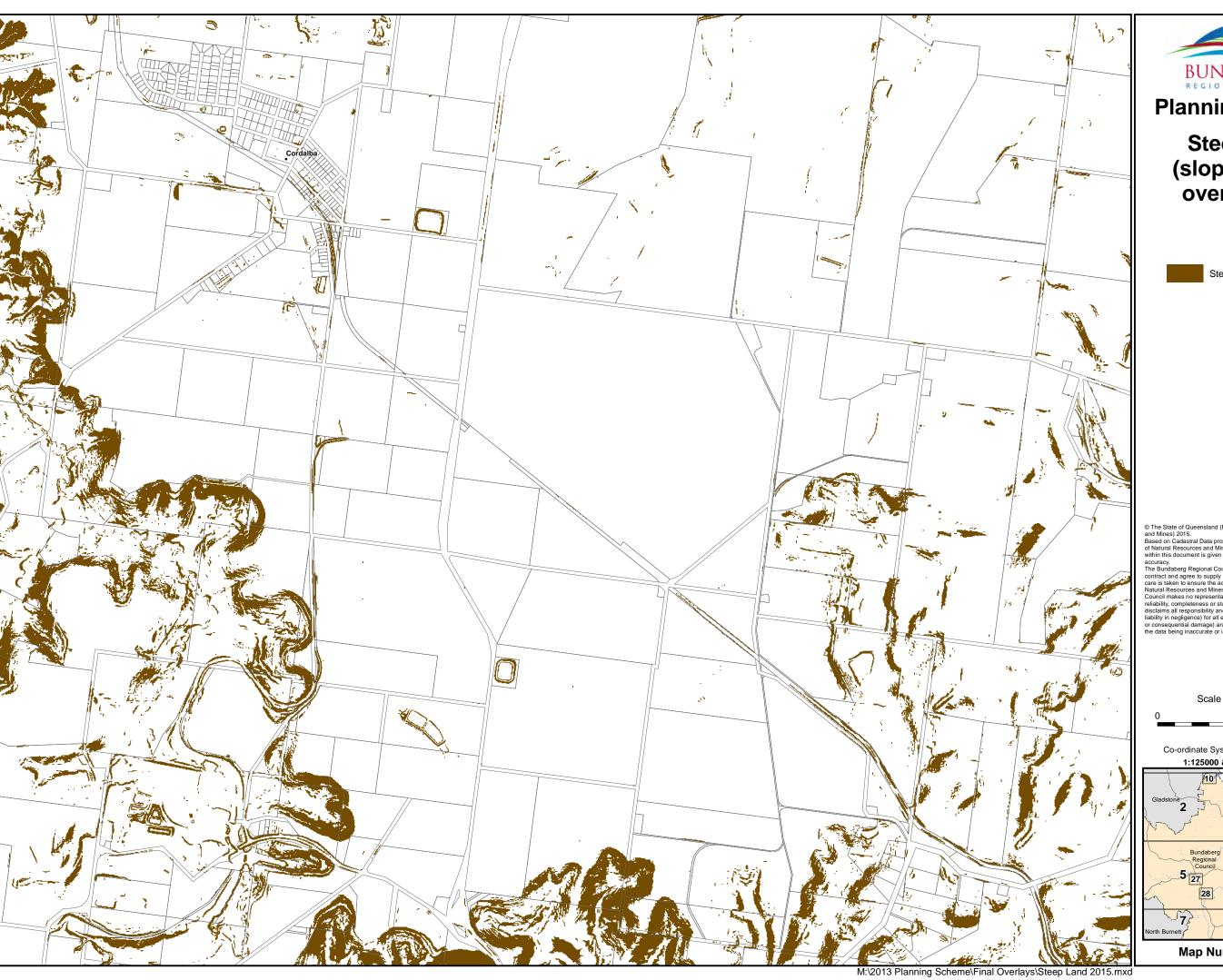
32 9

1,000



32 9







Planning Scheme

Steep land (slopes >15%) overlay map

Steep land (slopes >15%)

© The State of Queensland (Department of Natural Resources

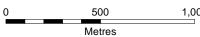
Based on Cadastral Data provided with the permission of the Departme of Natural Resources and Mines 2015. The information contained within this document is given without acceptance of responsibility for its

within this document is given without acceptance of responsibility for its accuracy.

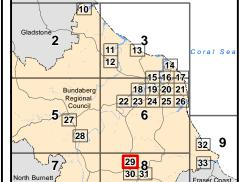
The Bundaberg Regional Council (and its officers, servants and agents), contract and agree to supply information only on that basis. While every care is taken to ensure the accuracy of this data, the Department of Natural Resources and Mines and the Bundaberg Regional Council makes no representation or warranties about its accuracy, reliability, completeness or stability for any particular purpose and disclaims all responsibility and all liability (including without limitation, liability in negligence) for all expenses, losses, damages (including indirect or consequential damage) and costs which you might incur as a result of the data being inaccurate or incomplete in any way and for any reason.



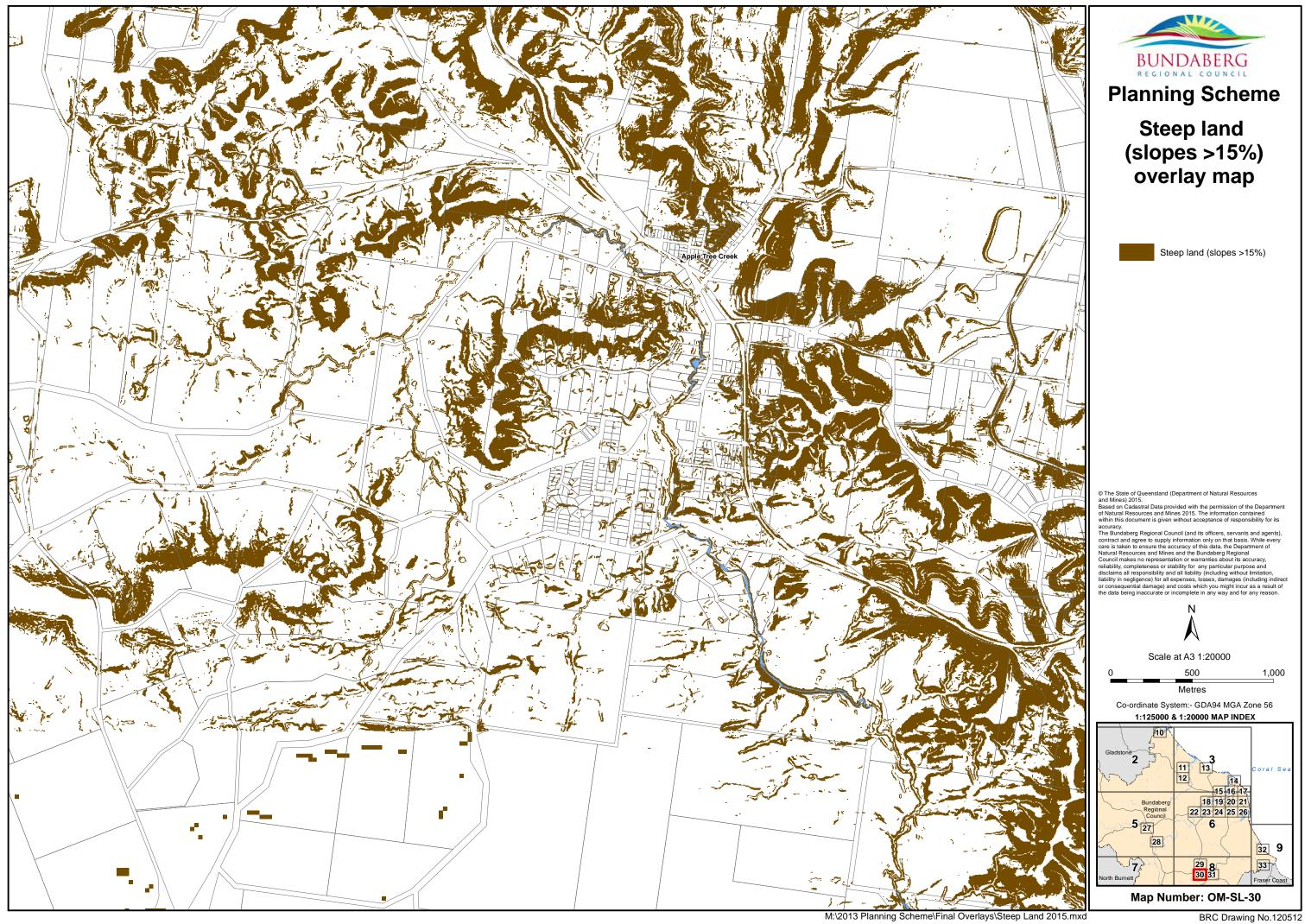
Scale at A3 1:20000



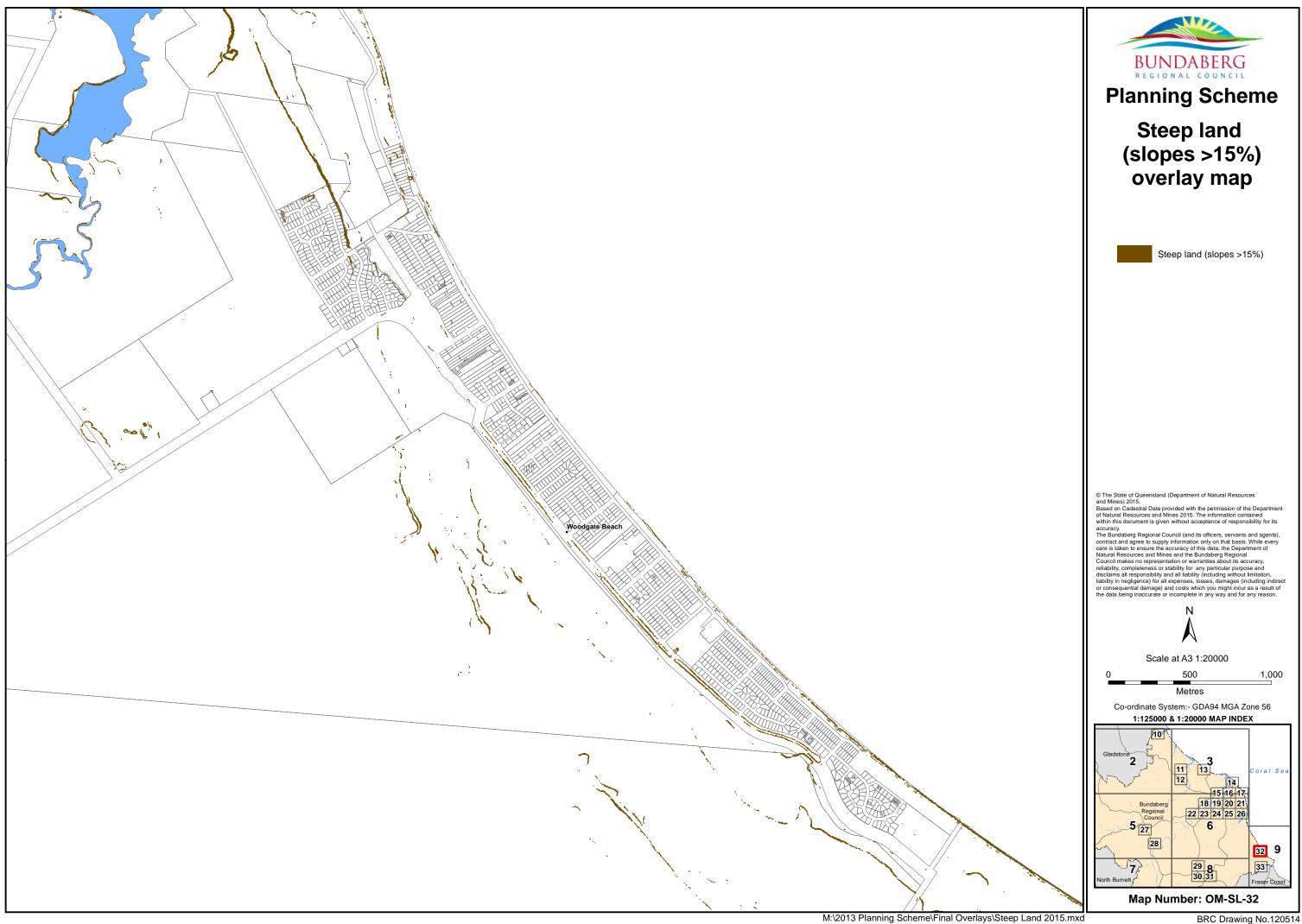
Co-ordinate System:- GDA94 MGA Zone 56 1:125000 & 1:20000 MAP INDEX

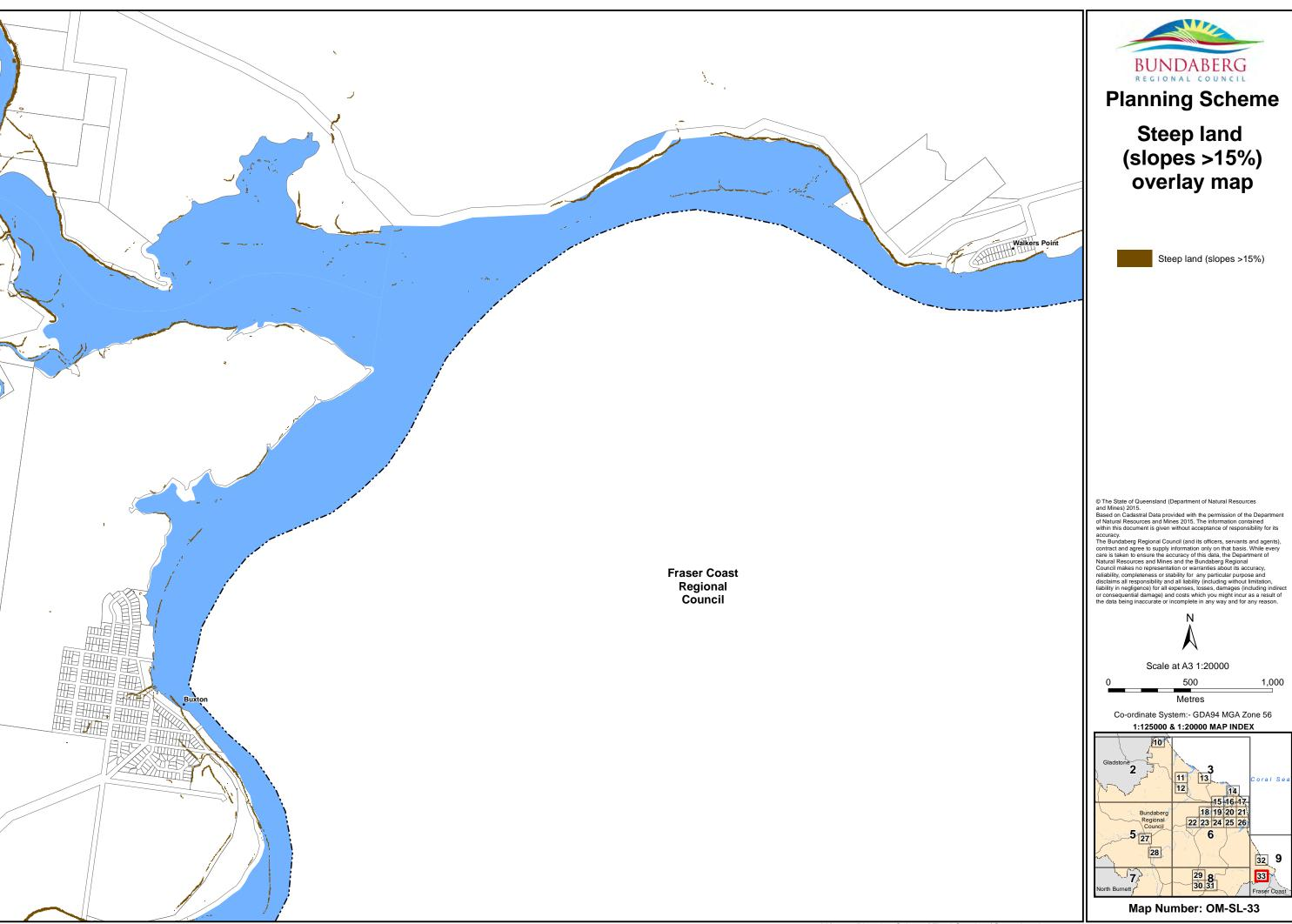


Map Number: OM-SL-29









32 9 33

1,000

